

# Highway Statistics Series: State Statistical Abstracts

(To view any chart in a table format, tab to the visual and select enter)



State  
South Dakota

Year  
2023



## Population

919,318

0.3% of national



## Vehicle Miles Traveled

10,345,000,000

0.7% of national



## Land Area (sq. miles)

75,808

2.1% of national



## Public Road Length (miles)

81,762

2.7% of national



## Public Road Lane Miles

166,218

2.2% of national



## Motor Fuel Use (thousand gallons)

746,779

0.6% of national



## Licensed Drivers

688,477

0.3% of national



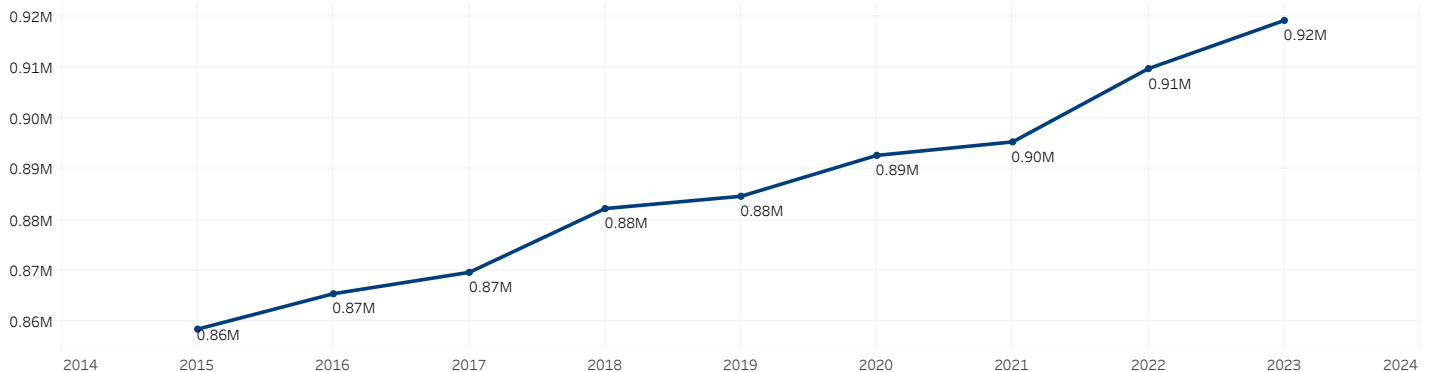
## Registered Vehicles

1,384,940

2.4% of national

## Population

(millions)



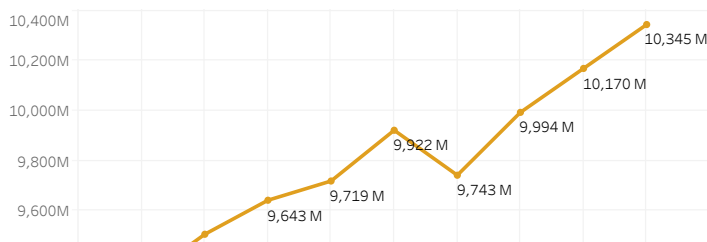
## Vehicle Miles Traveled

(millions)

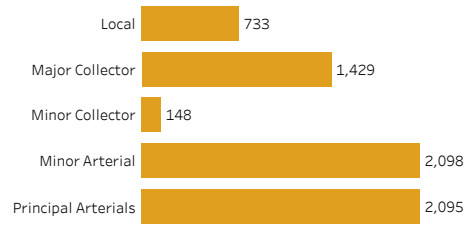
### Vehicle Miles Traveled by Location



### Vehicle Miles Traveled



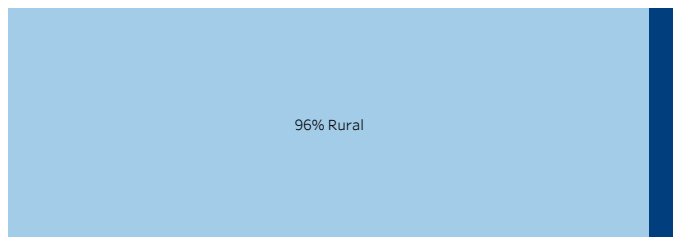
### Vehicle Miles Traveled by Road Type



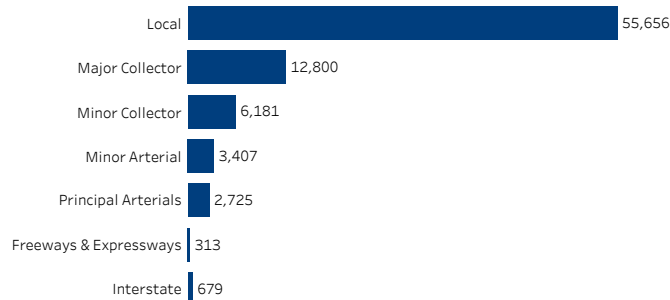


## Public Road Length (miles)

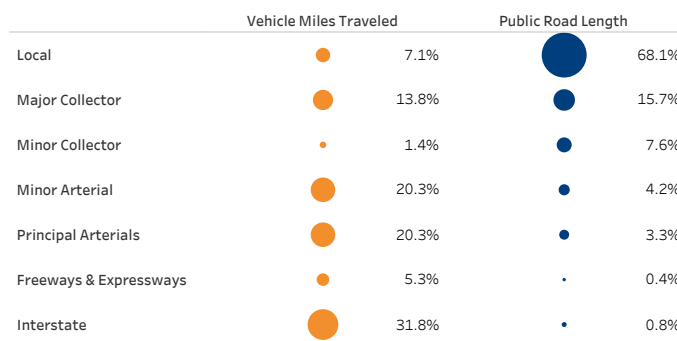
### Public Road Length by Road Location



### Public Road Length by Road Type

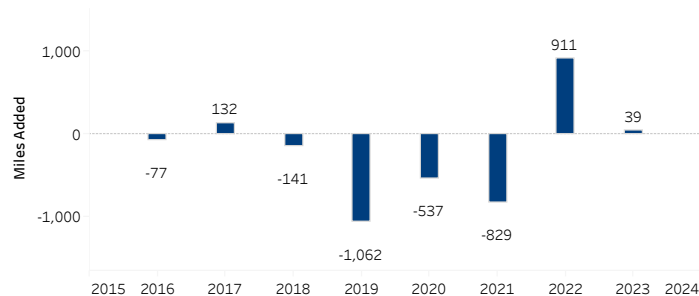


## Vehicle Miles Traveled & Public Road Length (percent)

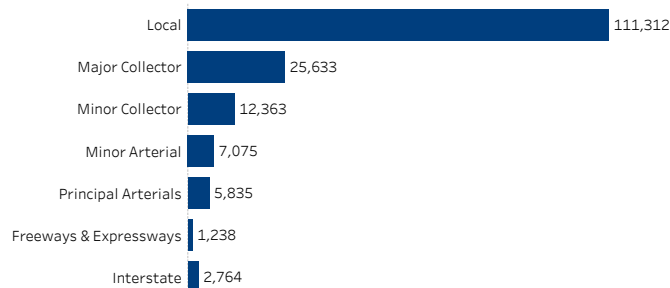


## Public Road Lane Miles (miles)

### Lane Miles Added



### Lane Miles by Road Type



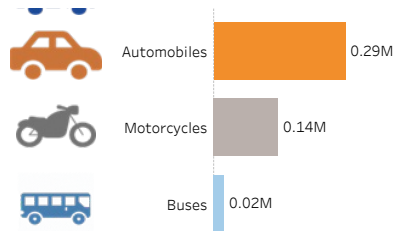
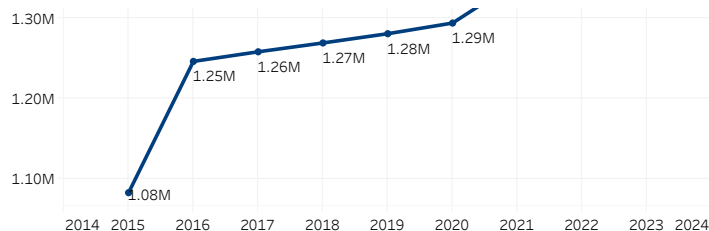
## Registered Vehicles (millions)

### Total Registered Vehicles



### Registered Vehicles by Type

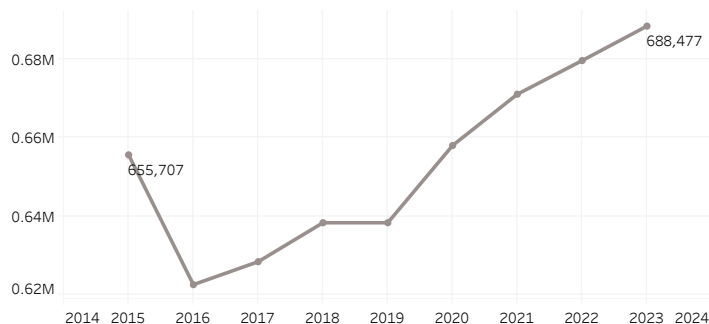




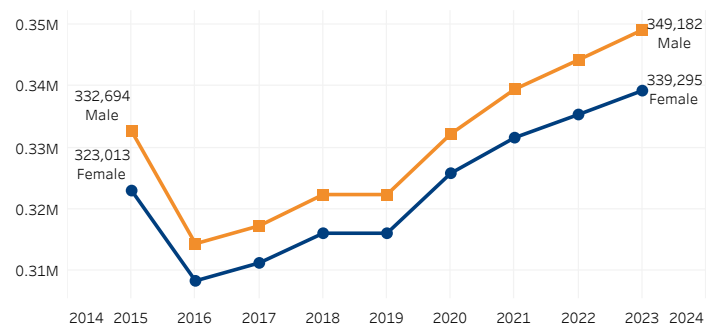
## Licensed Drivers

(millions)

Licensed Drivers

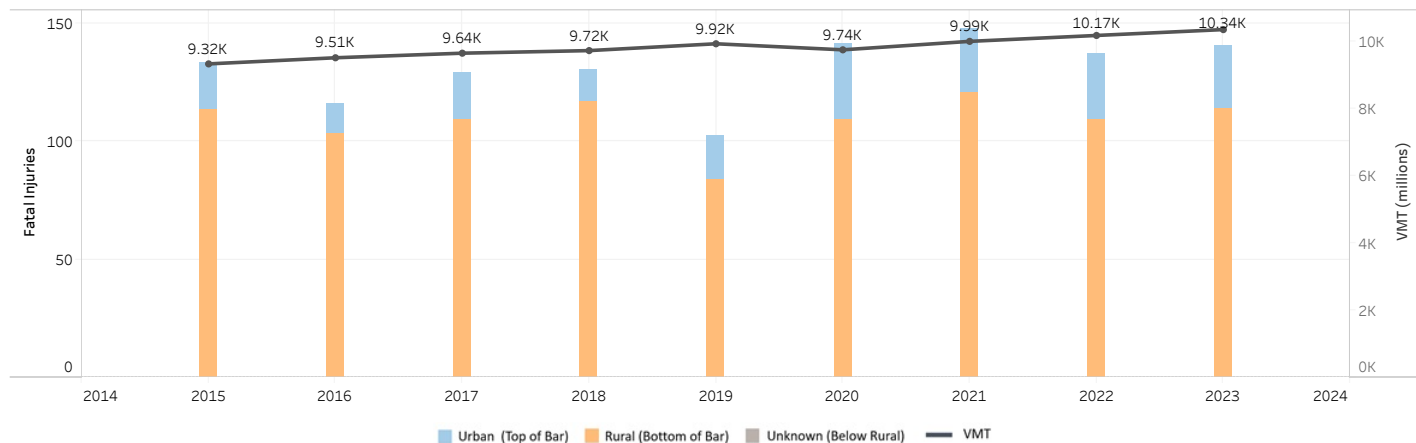


Licensed Drivers by Sex



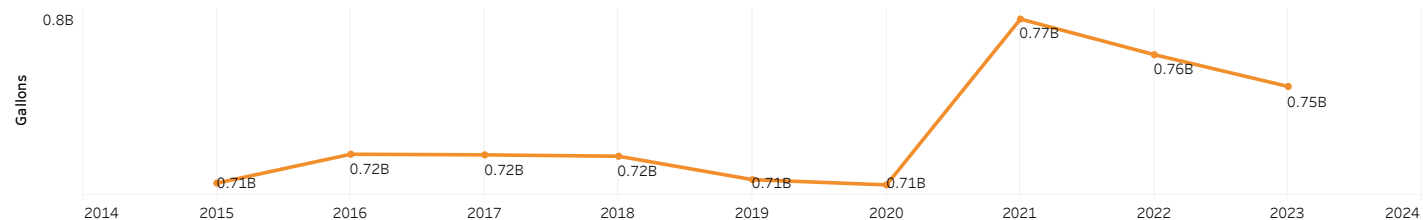
## Vehicle Crash Fatalities

(thousands)



## Motor Fuel Consumption

(billions)



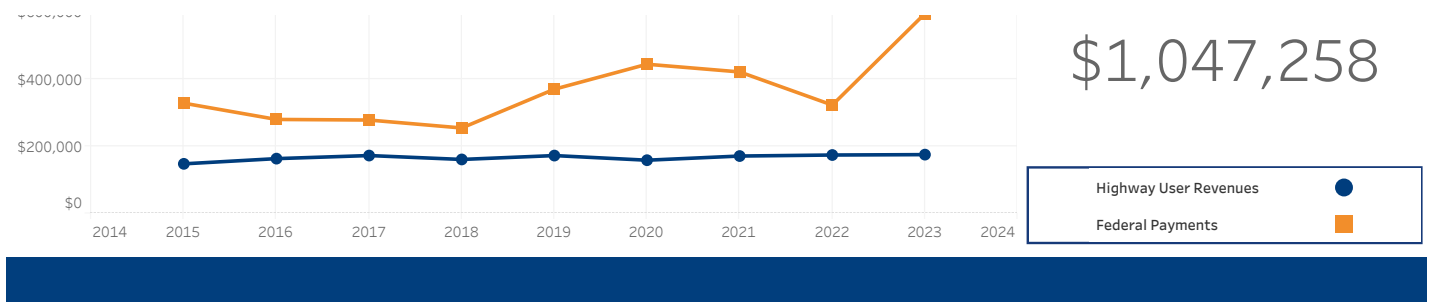
## Highway Funding Revenue

(thousands)

Highway Funding Revenue by Type

Total Highway Funding Revenue





## Highway Funding Expenditures

(thousands)

