

Highway Statistics Series: State Statistical Abstracts

(To view any chart in a table format, tab to the visual and select enter)



State
North Carolina

Year
2023



Population

10,835,491

3.2% of national



Vehicle Miles Traveled

122,258,000,000

5.7% of national



Land Area (sq. miles)

48,624

1.4% of national



Public Road Length (miles)

108,588

4.4% of national



Public Road Lane Miles

231,528

4.1% of national



Motor Fuel Use (thousand gallons)

6,392,139

4.4% of national



Licensed Drivers

8,078,941

3.5% of national



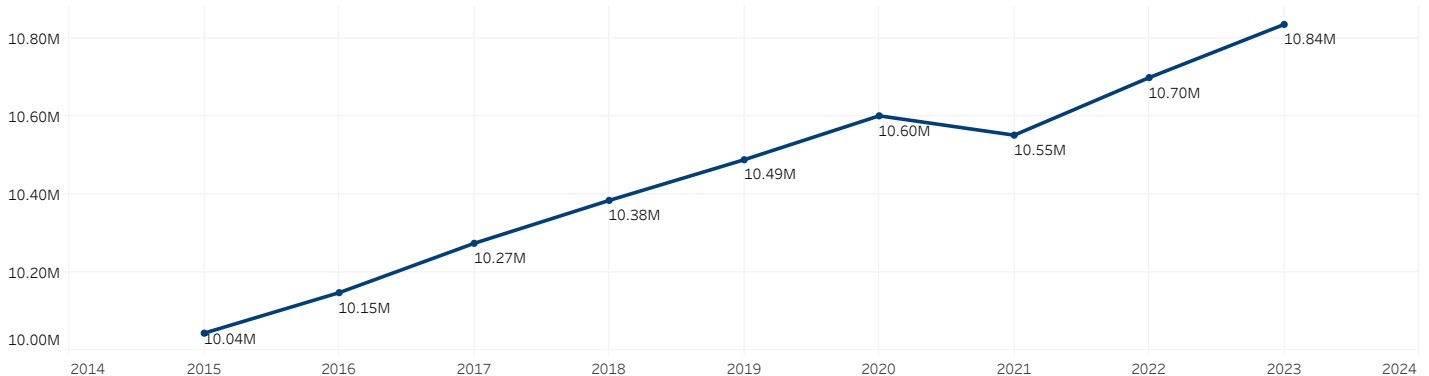
Registered Vehicles

8,752,729

3.4% of national

Population

(millions)



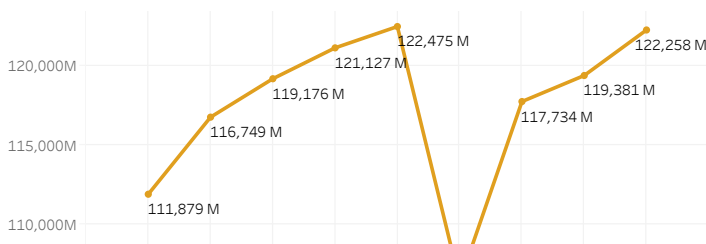
Vehicle Miles Traveled

(millions)

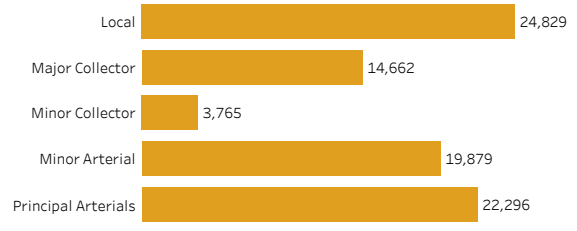
Vehicle Miles Traveled by Location

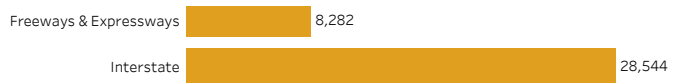


Vehicle Miles Traveled



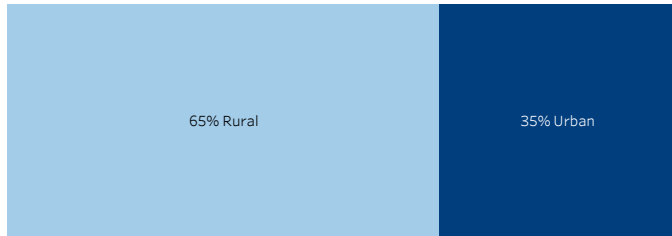
Vehicle Miles Traveled by Road Type



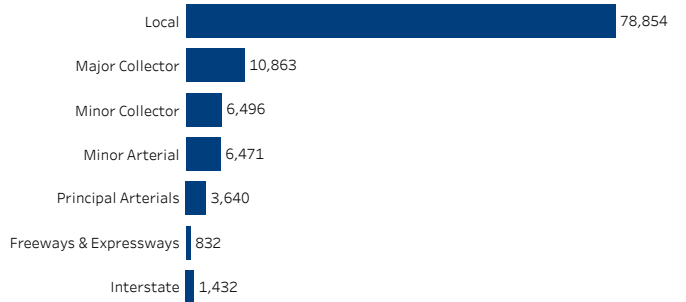


Public Road Length (miles)

Public Road Length by Road Location



Public Road Length by Road Type

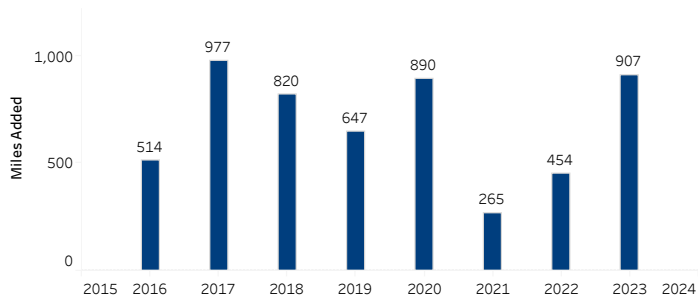


Vehicle Miles Traveled & Public Road Length (percent)

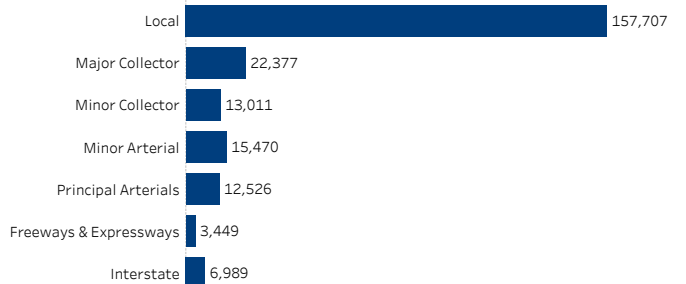
	Vehicle Miles Traveled		Public Road Length	
Local		20.3%		72.6%
Major Collector		12.0%		10.0%
Minor Collector		3.1%		6.0%
Minor Arterial		16.3%		6.0%
Principal Arterials		18.2%		3.4%
Freeways & Expressways		6.8%		0.8%
Interstate		23.3%		1.3%

Public Road Lane Miles (miles)

Lane Miles Added



Lane Miles by Road Type



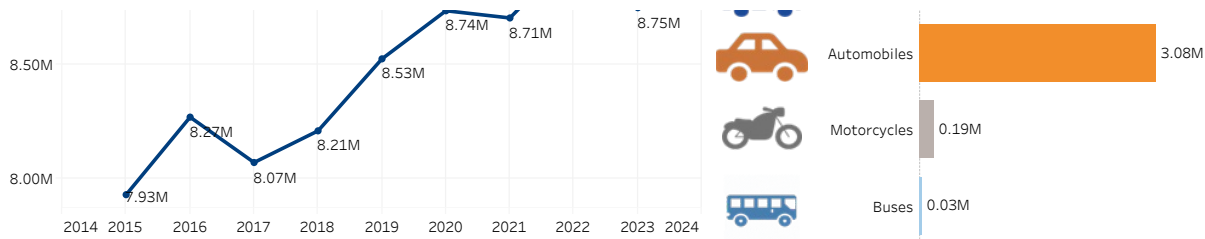
Registered Vehicles (millions)

Total Registered Vehicles



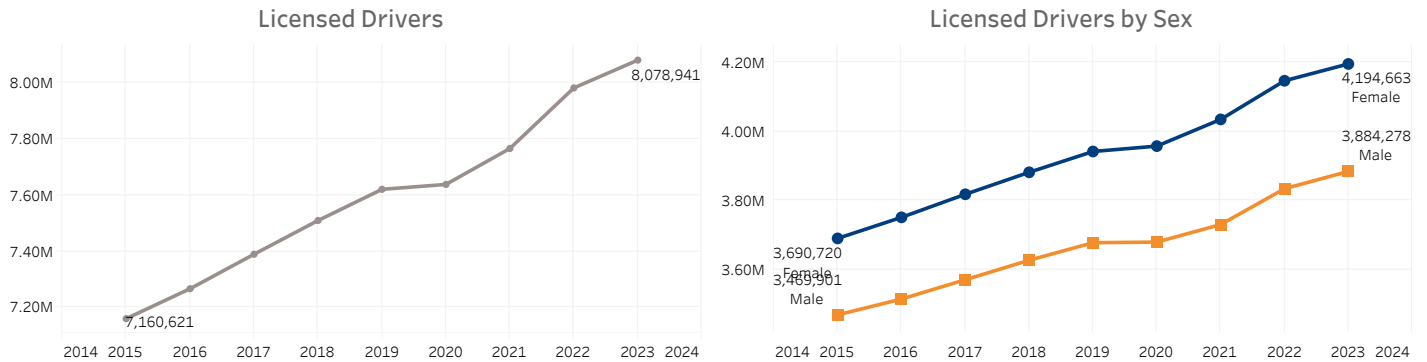
Registered Vehicles by Type





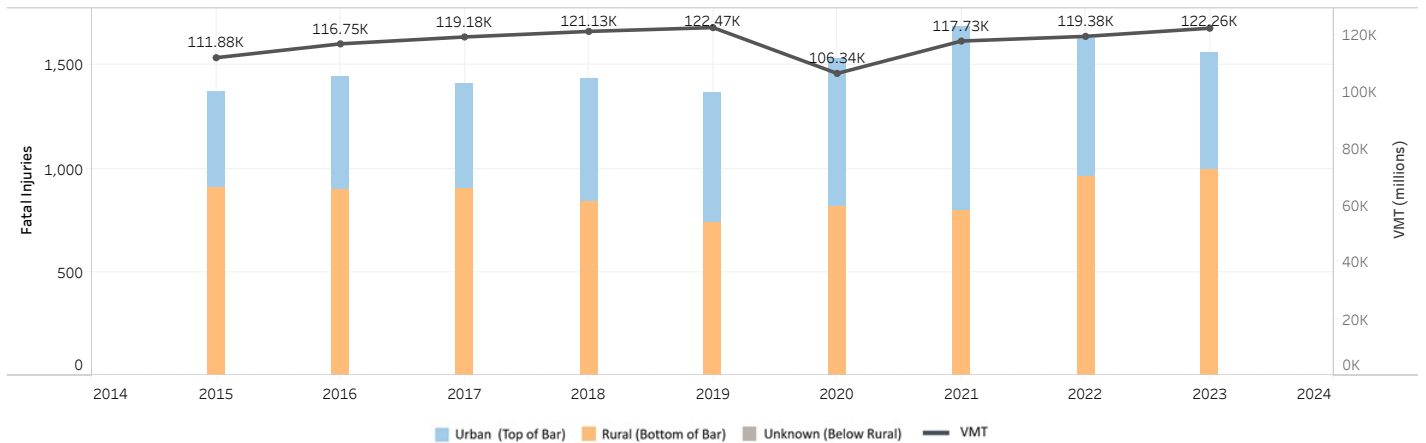
Licensed Drivers

(millions)



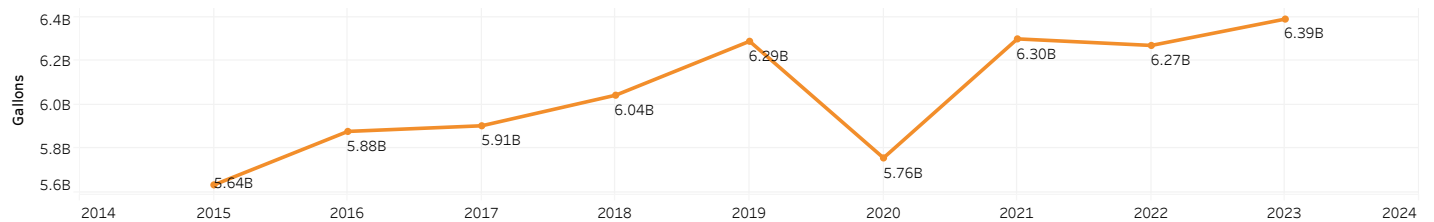
Vehicle Crash Fatalities

(thousands)



Motor Fuel Consumption

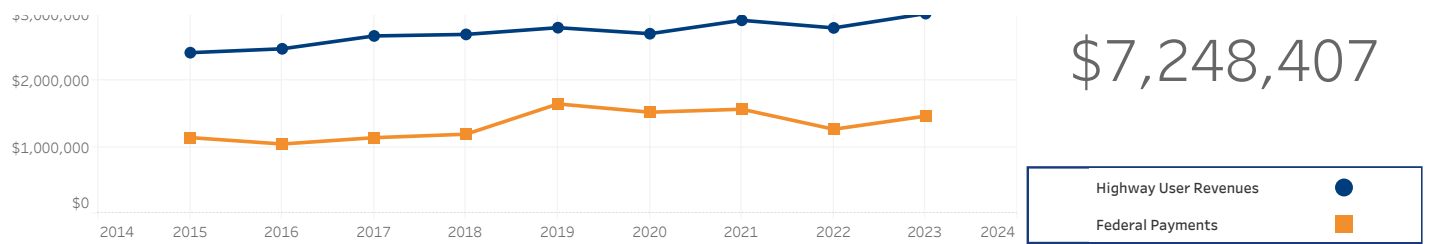
(billions)



Highway Funding Revenue

(thousands)





Highway Funding Expenditures

(thousands)

