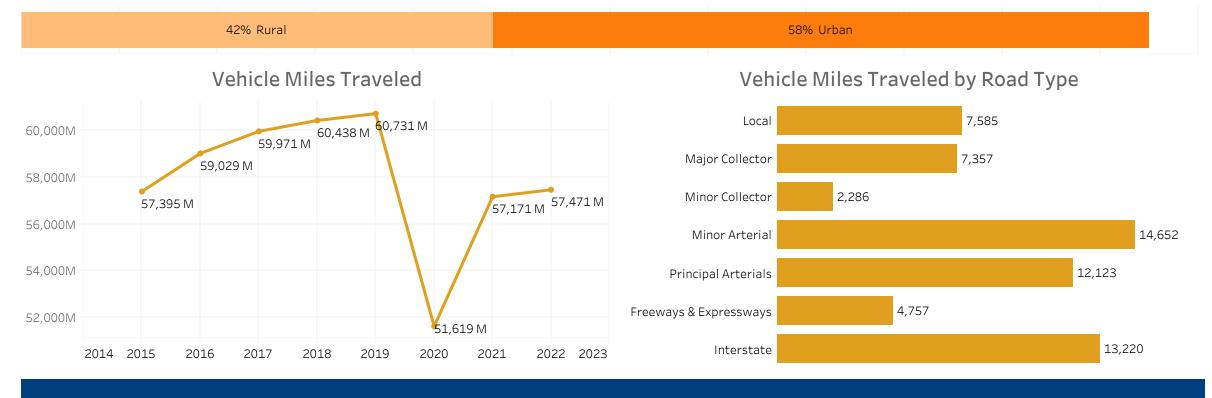
U.S. Department of Transportation Federal Highwa Administration			eries: State Statisti table format, tab to the visual and select ent	
0	State Minnesota		Year 2022	
i	Population 5,717,184	ė	Vehicle Miles Traveled 57,470,623,750	Land Area (sq. miles) No Data
Ma	ax. Value 5,717,184 1.7% of national		3.4% of national	No Data
	Public Road Length (miles) 143,217 4.9% of national		Public Road Lane Miles 294,498 4.8% of national	(thousand gallons) 3,260,476 2.8% of national
<u>_</u>	Driver Licenses 4,117,786		Vehicle Registrations 5,673,333	
	1.8% of national		2.3% of national	
			Population (millions)	
70M 55M			5.66I 5.64M	5.71M 5.72M
50M 55M		5.58M	5.61M	
50M 2014	5.52M 5.49M 2015 2016	2017	2018 2019 2020	2021 2022

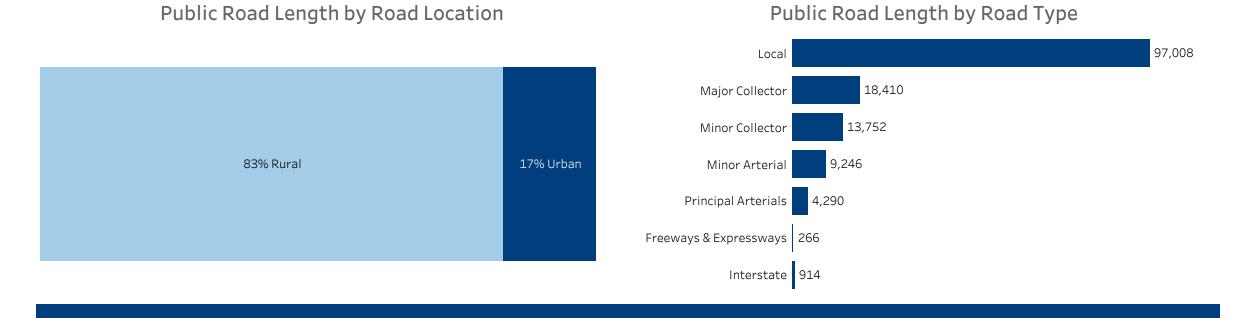
Vehicle Miles Traveled (millions)

Vehicle Miles Traveled by Location



Public Road Length



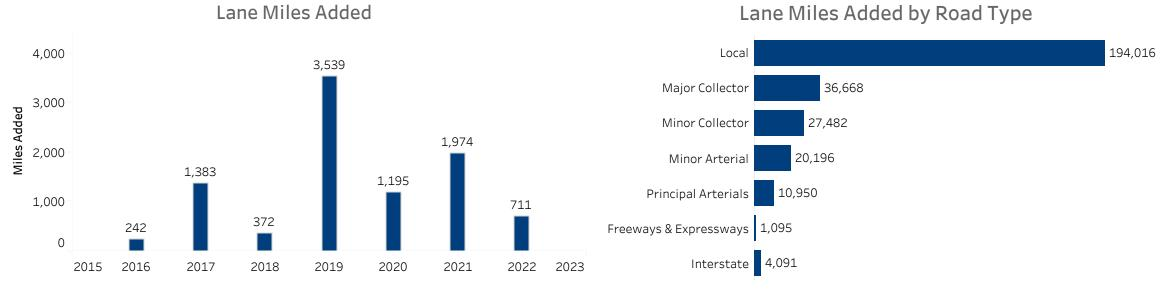


Vehicle Miles Traveled & Public Road Length

	(percent)	
	Vehicle Miles Traveled	Public Road Length
Local	11.5%	67.7%
Major Collector	12.8%	12.7%
Minor Collector	• 4.0%	9.6%
Minor Arterial	23.2%	6.4%
Principal Arterials	19.5%	• 2.9%
Freeways & Expressways	7.6%	• 0.2%
Interstate	21.4%	• 0.6%

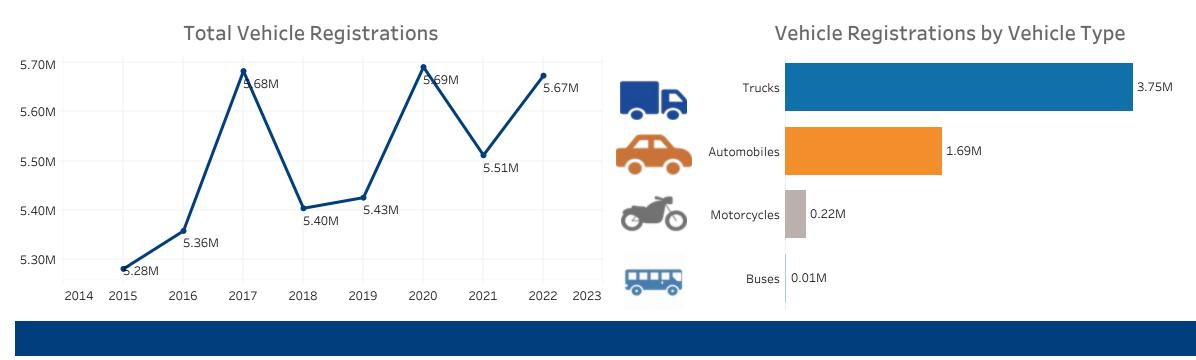
Public Road Lane Miles

(miles)

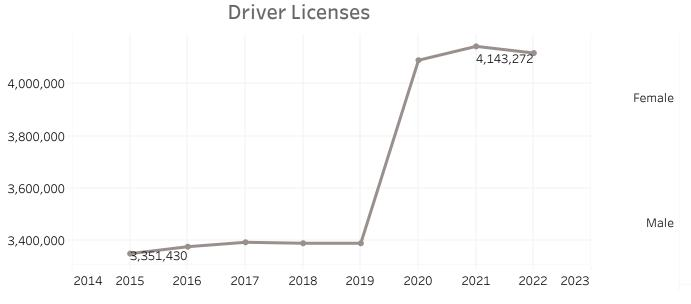


Vehicle Registrations

(millions)



Driver Licenses (millions)



1,668,055 2,059,868

2,083,404

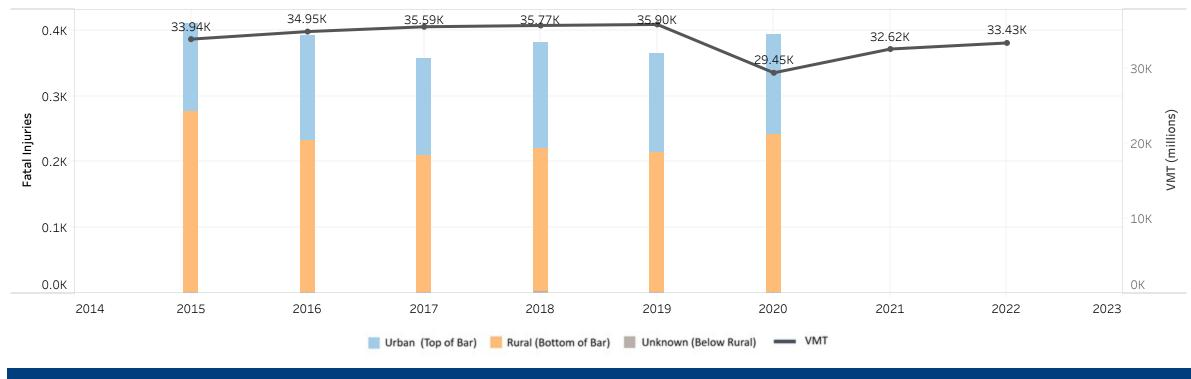
Driver Licenses by Gender

Vechicle Crash Fatalities

1,683,375

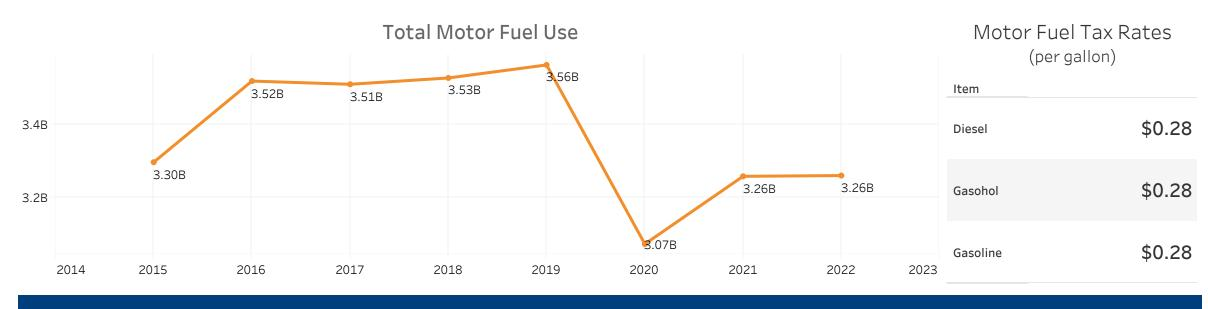
*(No bar indicates that there is no data available for that year)

(thousands)

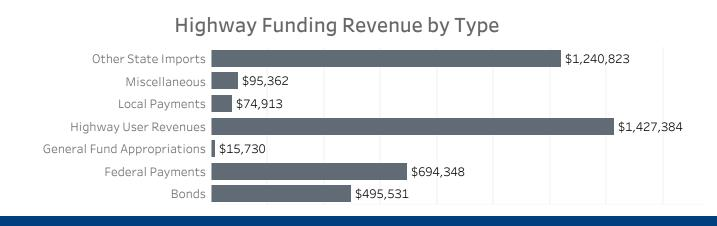


Motor Fuel Use





Highway Funding Revenue (thousands)

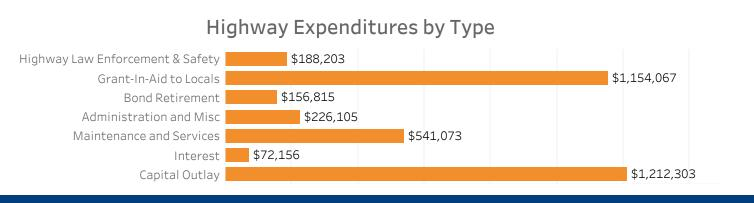


Total Highway Funding Revenue

\$4,044,091

Highway Funding Expenditures

(thousands)



Total Highway Expenditures

