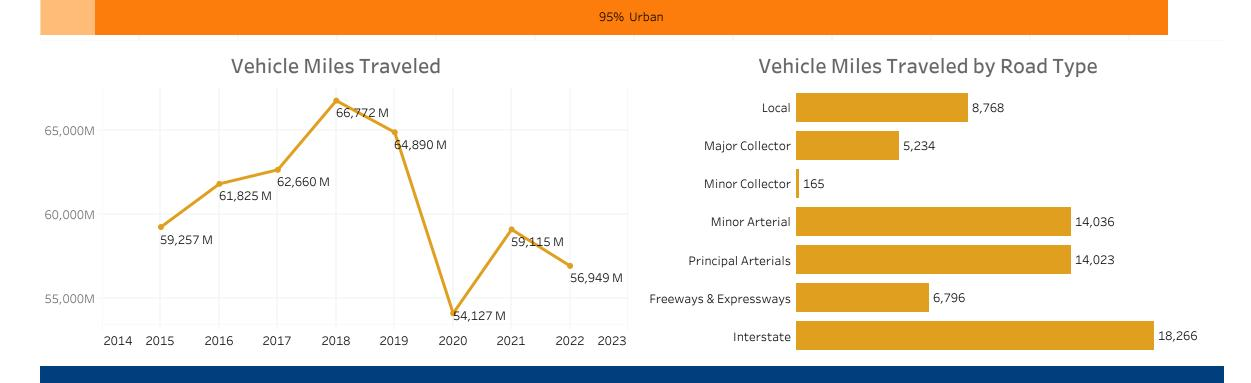
١	State Massachusetts	Year 2022						
	Population	Vehicle Miles Traveled			Land Area (sq. miles)			
	6,981,974		56,948,964,090			No Data		
IVI	ax. Value 6,981,97 2.1% of national	4	2.5% of national		No Data			
	Public Road Length (miles)		Public Road Lane Miles			otor Fuel Use	-	
	36,799		 77,611		2,	,983,377	7	
	2.4% of national		1.7%	ofnational		1	.8% of national	
	Driver Licenses		Vehicle Registrations 5,184,450					
2≡	4,889,069							
	2.1% of national		1.9%	ofnational				
			Populat (millions					
M						6.98M	6.98M	
M			6.90M	6.89M	6.89M			
M		6.86M						
M	6.79M 6.81M							


Vehicle Miles Traveled by Location

(millions)



Public Road Length

(miles)

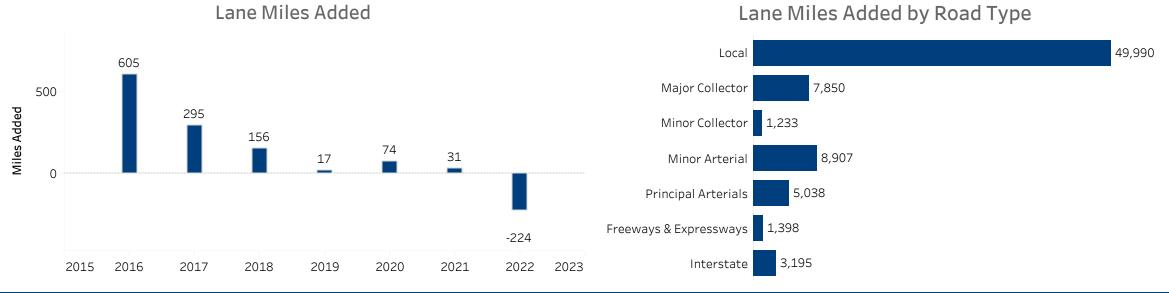


Vehicle Miles Traveled & Public Road Length

	(percent)	
	Vehicle Miles Traveled	Public Road Length
Local		5.2% 67.9%
Major Collector	• 8	3.1% 10.7%
Minor Collector	• (D.1% • 1.7%
Minor Arterial	19	9.1% 11.7%
Principal Arterials	19	9.0% • 5.6%
Freeways & Expressways	• •	• 0.9%
Interstate	29	9.0% • 1.5%

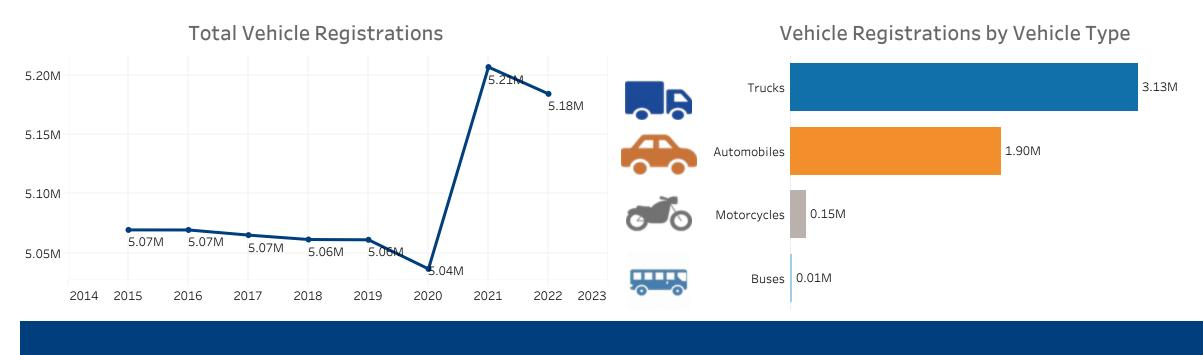
Public Road Lane Miles

(miles)

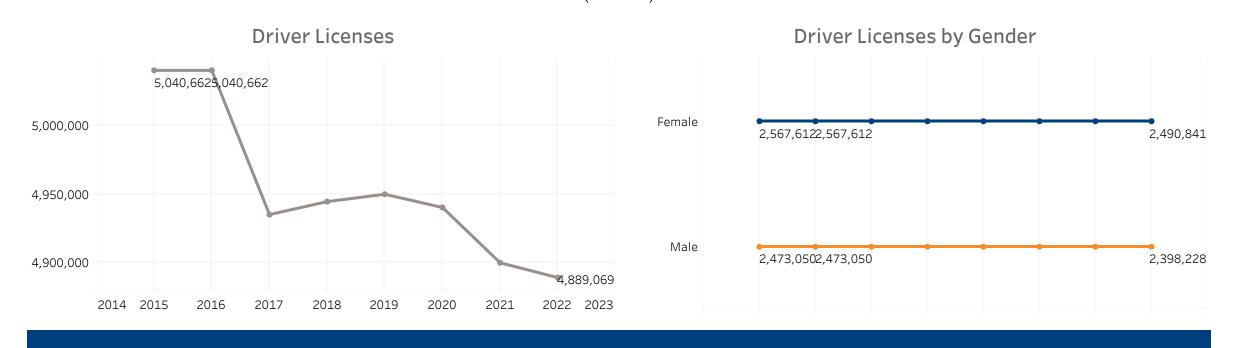


Vehicle Registrations

(millions)

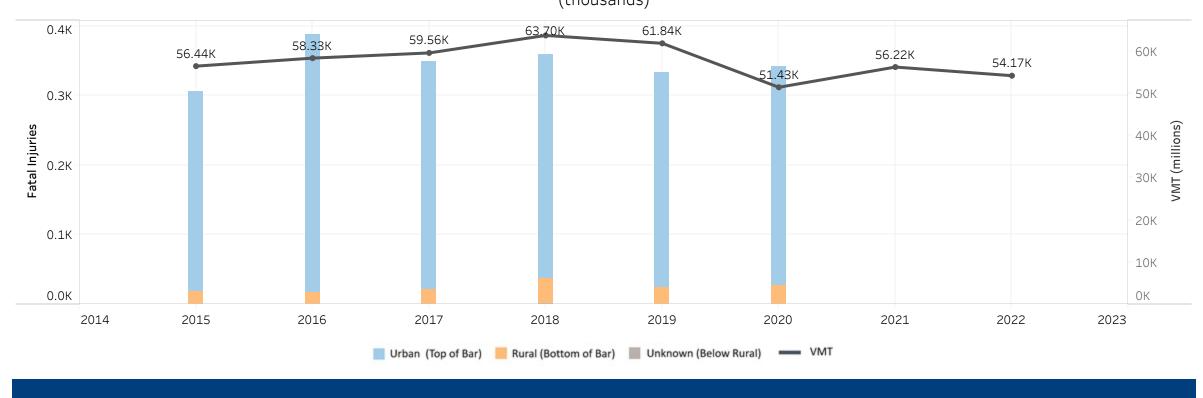


Driver Licenses (millions)



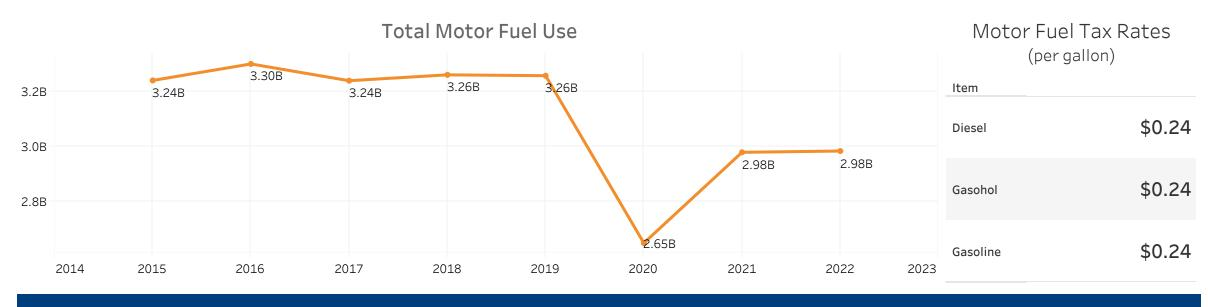
Vechicle Crash Fatalities

*(No bar indicates that there is no data available for that year) (thousands)

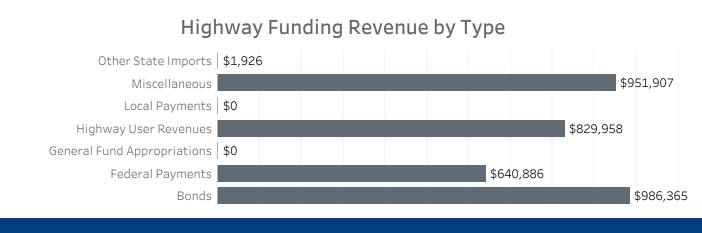


Motor Fuel Use





Highway Funding Revenue (thousands)

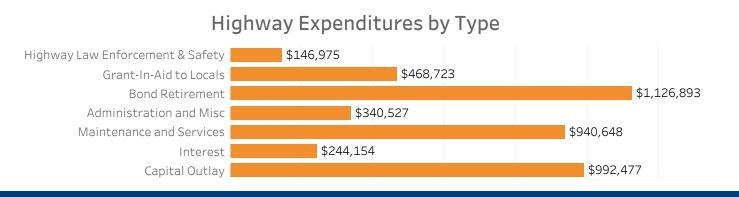


Total Highway Funding Revenue

\$3,411,042

Highway Funding Expenditures

(thousands)



Total Highway Expenditures

