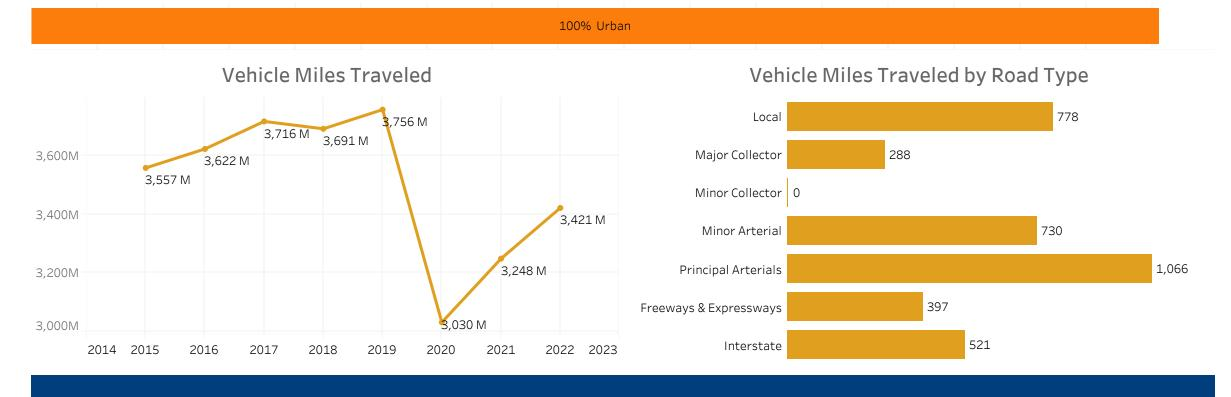
U.S. Department of Transportation Federal Highway Administration			able format, tab to the visual and select enter Year	
Dist. of Col.		2022		
	Population		Vehicle Miles Traveled	Land Area (sq. miles)
	671,803	<ul><li>3,420,731,300</li></ul>		No Data
Ma	x. Value 671,803 0.2% of national		0.2% of national	No Data
	Public Road Length		Public Road Lane Miles	Motor Fuel Use (thousand gallons)
	1,520		3,457	112,725
	0.1% of national		0.1% of national	0.1% of national
	Driver Licenses		Vehicle Registrations	
≗=	510,985		380,801	
			0.7% of national	
			Population (millions)	
71M			0.71M	
'0M			0.70M	
59M		0.69M		
58M	0.68M			
7M 2014	0.67M 2015 2016	2017	2018 2019 2020	0.67M 0.67M 2021 2022

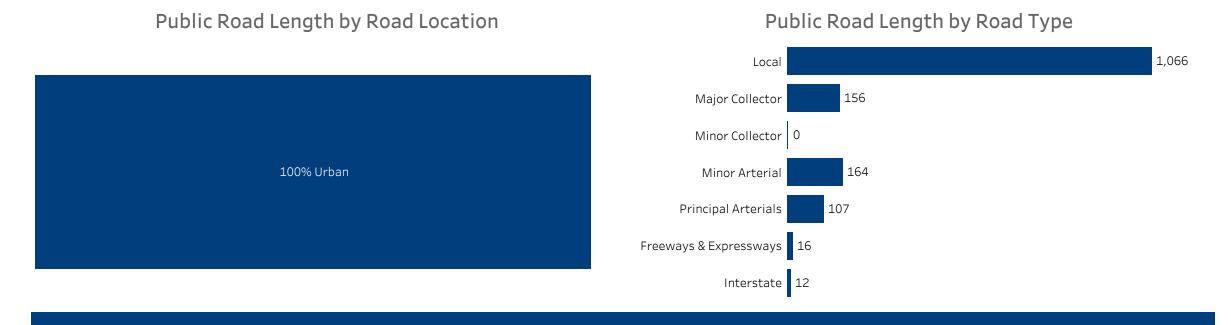
(millions)

Vehicle Miles Traveled by Location



## Public Road Length



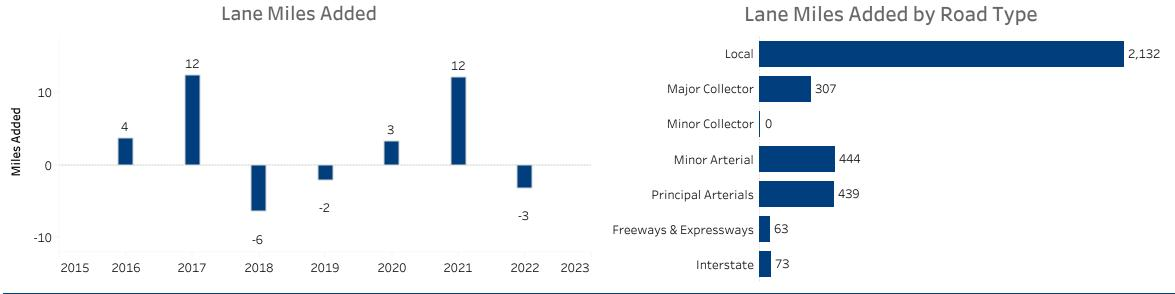


## Vehicle Miles Traveled & Public Road Length

(percent)						
	Vehicle Miles Trav	Vehicle Miles Traveled		Public Road Length		
Local		22.7%		70.1%		
Major Collector	•	7.3%	٠	10.2%		
Minor Collector		0.0%		0.0%		
Minor Arterial		18.0%	•	10.8%		
Principal Arterials		27.0%	٠	7.0%		
Freeways & Expressways	•	10.9%	٠	1.1%		
Interstate	•	14.2%	•	0.8%		

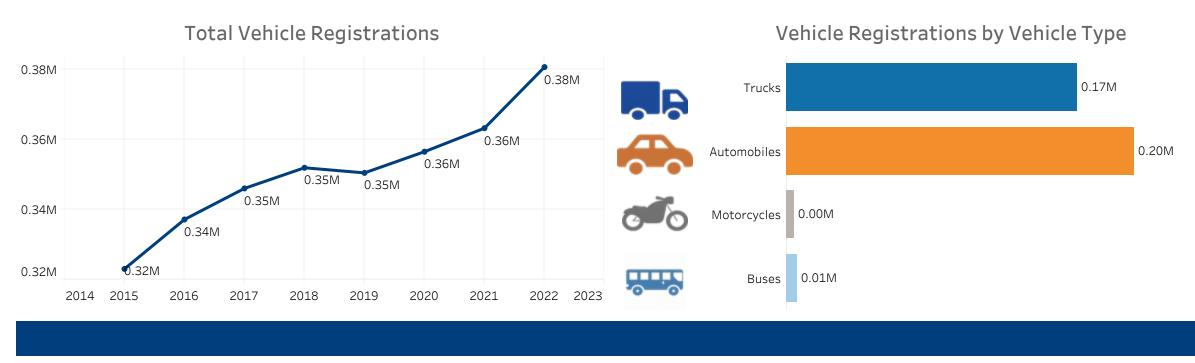
## **Public Road Lane Miles**

(miles)

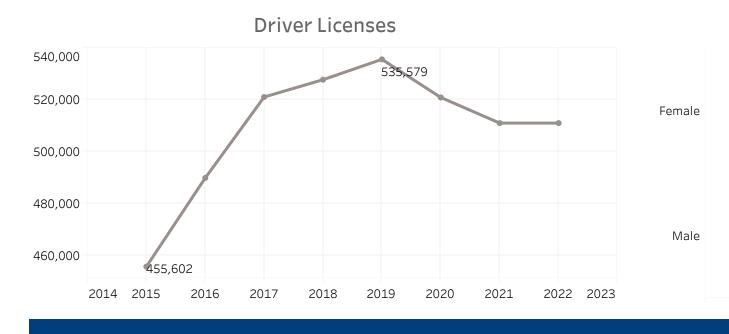


Vehicle Registrations

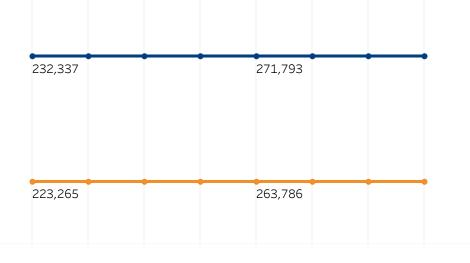
(millions)



**Driver Licenses** (millions)

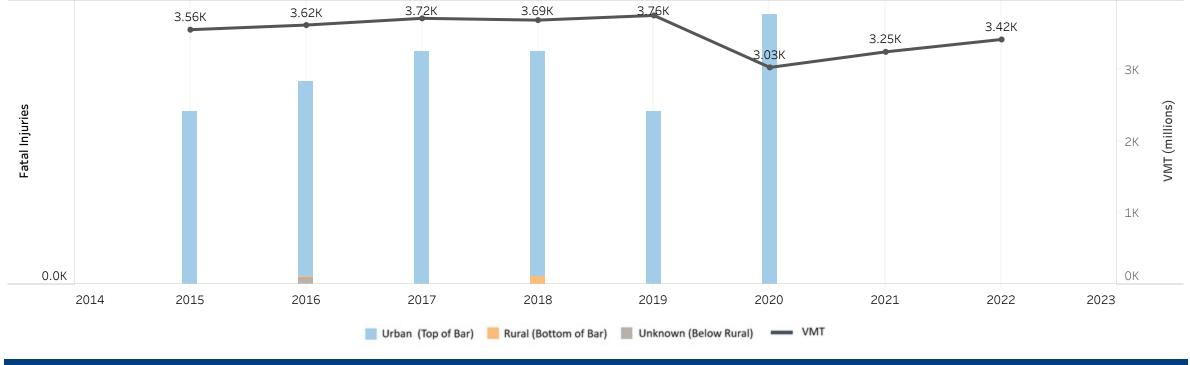


Driver Licenses by Gender



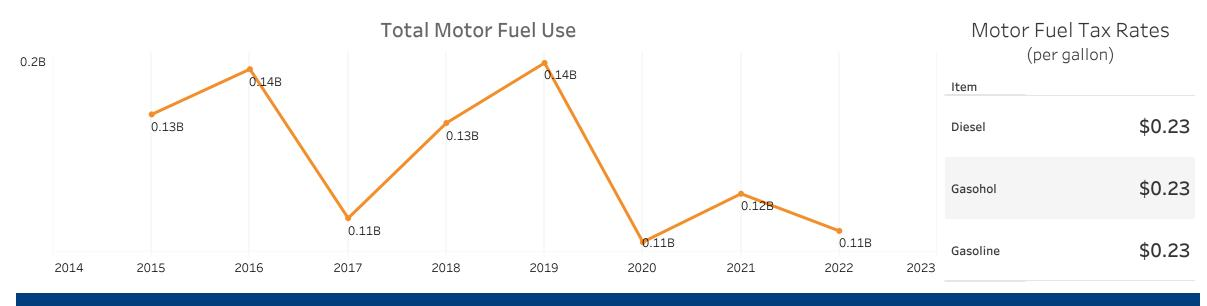
**Vechicle Crash Fatalities** 

\*(No bar indicates that there is no data available for that year) (thousands)

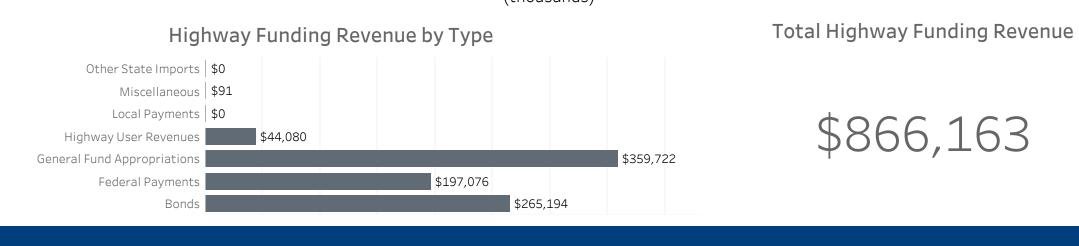


Motor Fuel Use





**Highway Funding Revenue** (thousands)



## Highway Funding Expenditures

(thousands)

