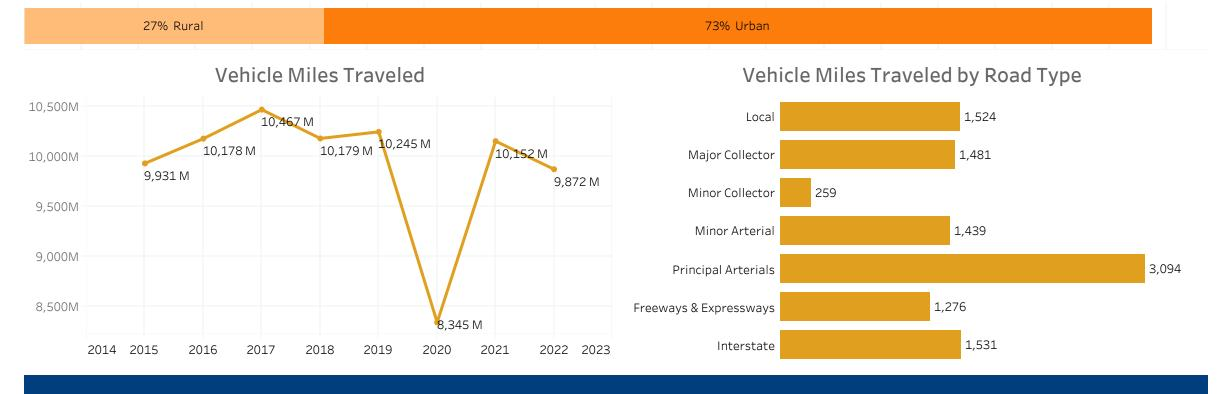
U.S. Department of Transportation Federal Highway Administration	Highway Statis	tics Series: any chart in a table format			Abstra	icts	
	State Delaware		Year 2022				
Мал	Population 1,018,396	9,8	Vehicle Miles Traveled 9,872,399,430			Land Area (sq. miles) No Data	
	Public Road Length (miles) 6,575 0.4% of national		c Road Lane M 14,220 D.3% of national	liles	(th)	tor Fuel Use ousand gallons) 77,107 % of national	5
≥=	Driver Licenses 862,122 0.4% of national		Vehicle Registrations 467,268 0.4% of national				
1.02M 1.00M			lation ions)		1.00M	1.02M	
0.98M 0.96M	0.95M 0.95M	0.97M 0.96M	0.97M	0.99M			
2014	2015 2016	2017 2018 Vehicle Mil	2019 es Traveled	2020	2021	2022	202

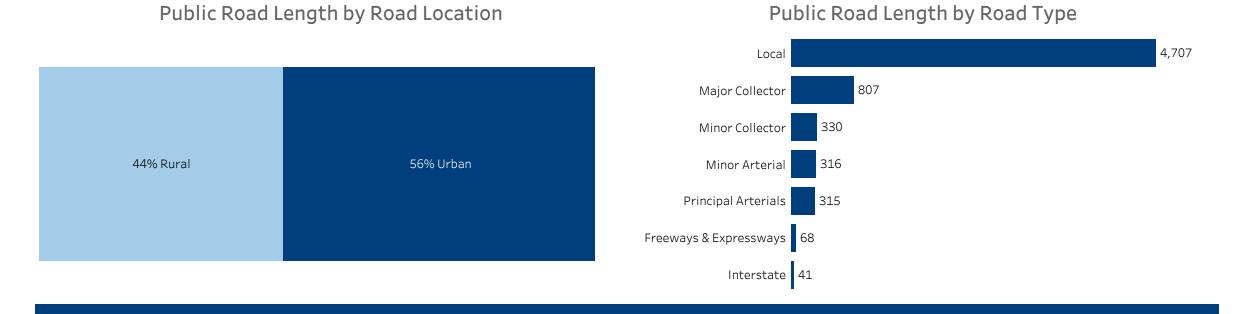
(millions)

Vehicle Miles Traveled by Location



Public Road Length



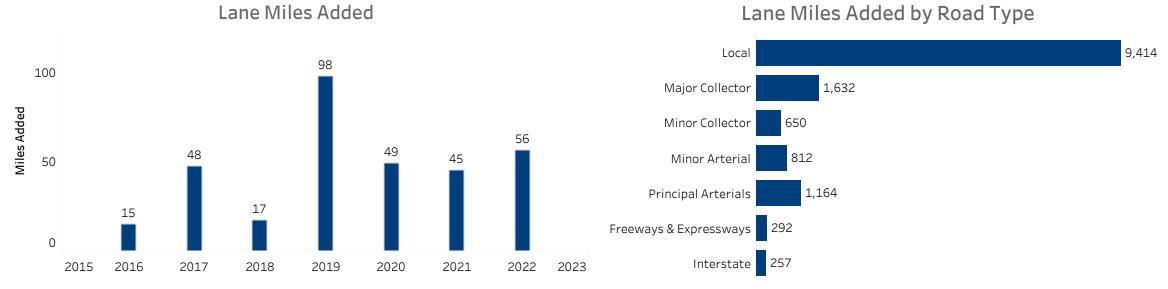


Vehicle Miles Traveled & Public Road Length

	(percent)			
	Vehicle Miles Traveled	Public Road Length		
Local	15.4%	71.6%		
Major Collector	14.0%	12.3%		
Minor Collector	• 2.6%	• 4.9%		
Minor Arterial	13.2%	• 4.8%		
Principal Arterials	28.6%	• 4.7%		
Freeways & Expressways	9 11.7%	• 1.0%		
Interstate	14.4%	• 0.6%		

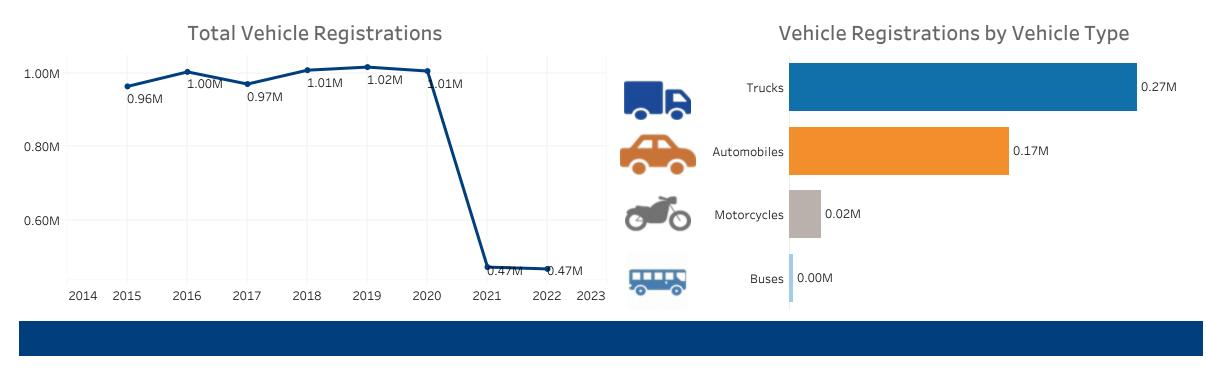
Public Road Lane Miles

(miles)

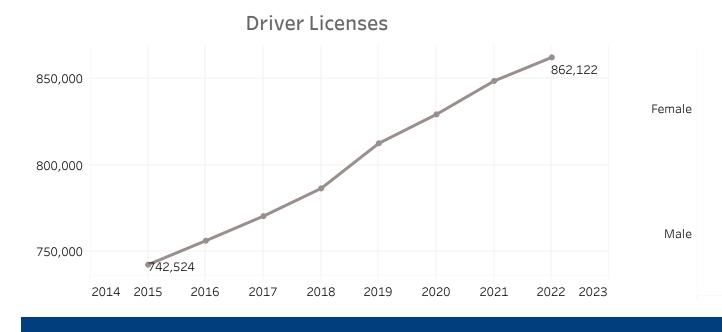


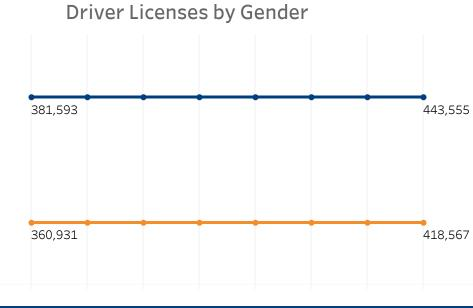
Vehicle Registrations

(millions)



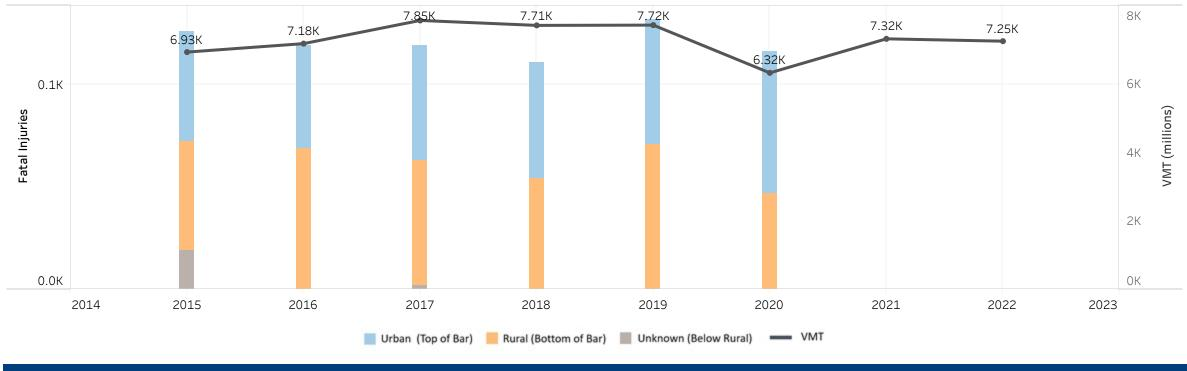
Driver Licenses (millions)





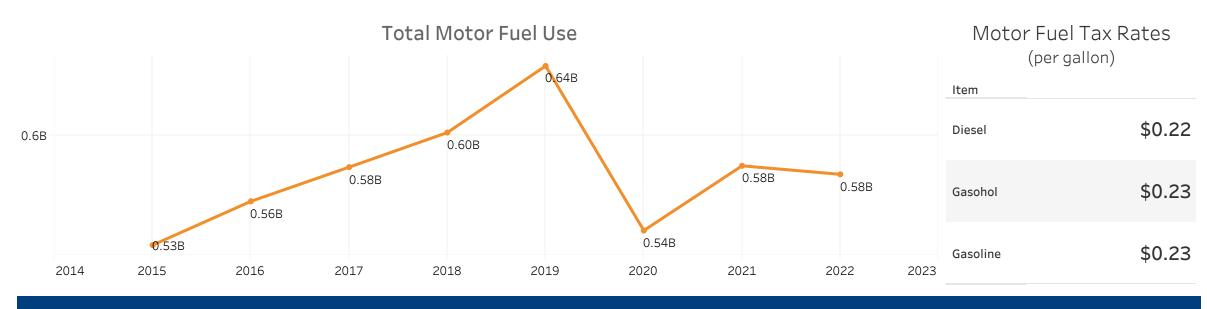
Vechicle Crash Fatalities

*(No bar indicates that there is no data available for that year) (thousands)

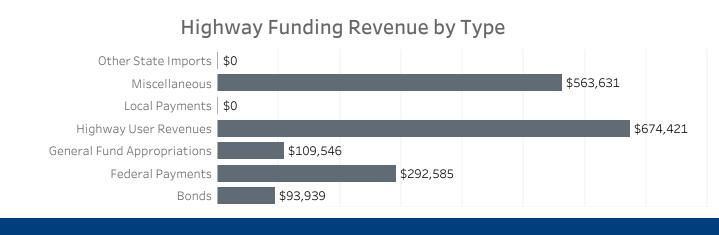


Motor Fuel Use





Highway Funding Revenue (thousands)

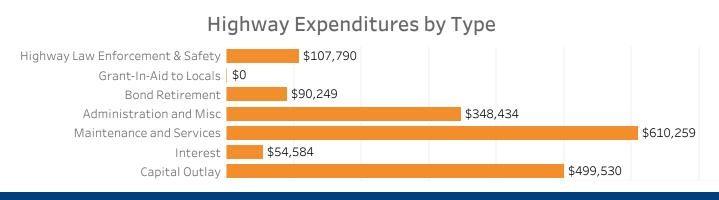


Total Highway Funding Revenue

\$1,734,122

Highway Funding Expenditures

(thousands)



Total Highway Expenditures

\$1,710,846