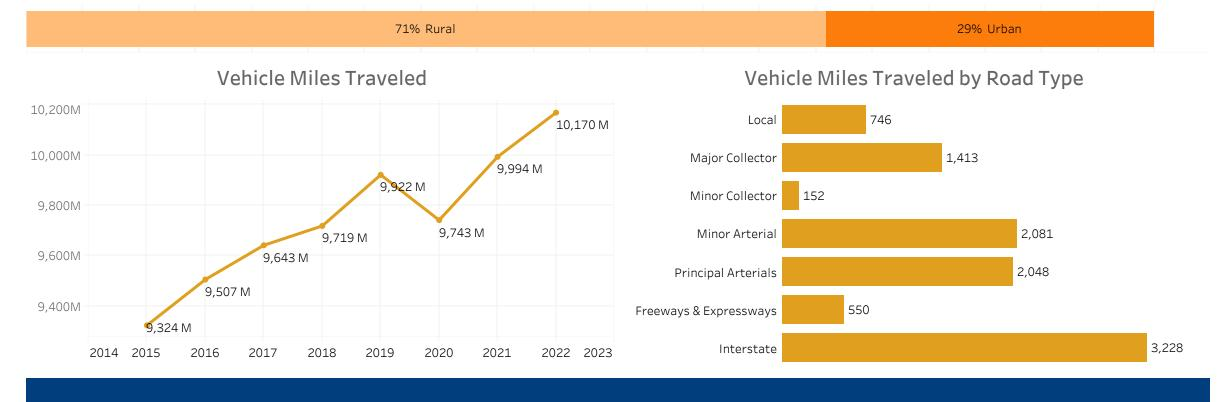
Highway In Highway Istration		eries: State Statist table format, tab to the visual and select e	
State South Dakota		Year 2021	
Population	n	Vehicle Miles Traveled	Land Area (sq. miles)
895,37	6	9,993,910,730	No Data
Max. Value 0.3% of national	895,376	0.7% of national	No Data
Public Road Le	ength	Public Road Lane Miles	Motor Fuel Use (thousand gallons)
81,289		165,268	H 770,787
2.7% of national		2.3% of national	0.6% of national
Driver Licens	ses	Vehicle Registrations	
E 671,14	9	1,346,517	
0.3% of national		2.3% of national	
		Population (millions)	
			0.91M
		0.	0.90M
		0.88M	
	0.87M		
0.86M	0.87M		

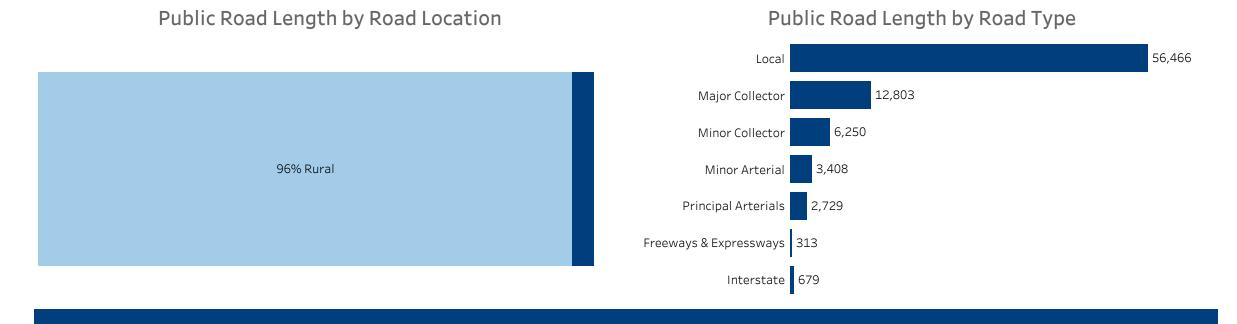
Vehicle Miles Traveled (millions)

Vehicle Miles Traveled by Location



Public Road Length



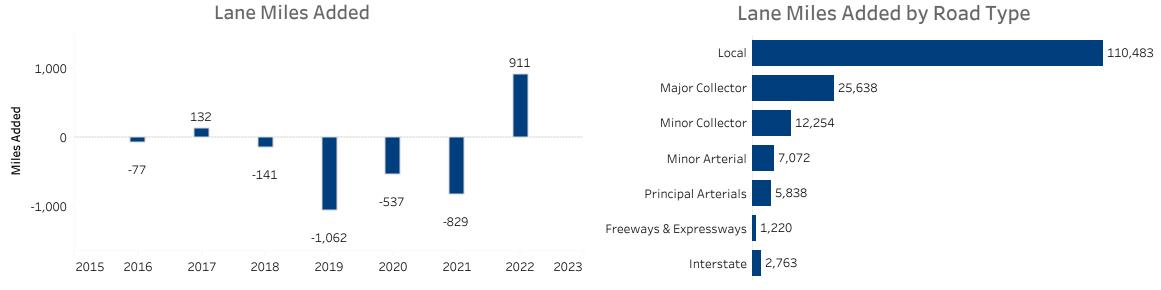


Vehicle Miles Traveled & Public Road Length

(percent)			
Vehicle Miles Traveled		Public Road Length	
•	7.1%		68.0%
1	.3.9%		15.7%
•	1.5%	٠	7.5%
2	20.1%	•	4.2%
2	20.4%	٠	3.4%
•	5.3%	•	0.4%
3	1.7%	•	0.8%
	Vehicle Miles Traveled	Vehicle Miles Traveled 7.1% 13.9%	Vehicle Miles Traveled Public Road Length 7.1% 6 13.9% 6 1.5% 6 20.1% 6 20.4% 6 5.3% .

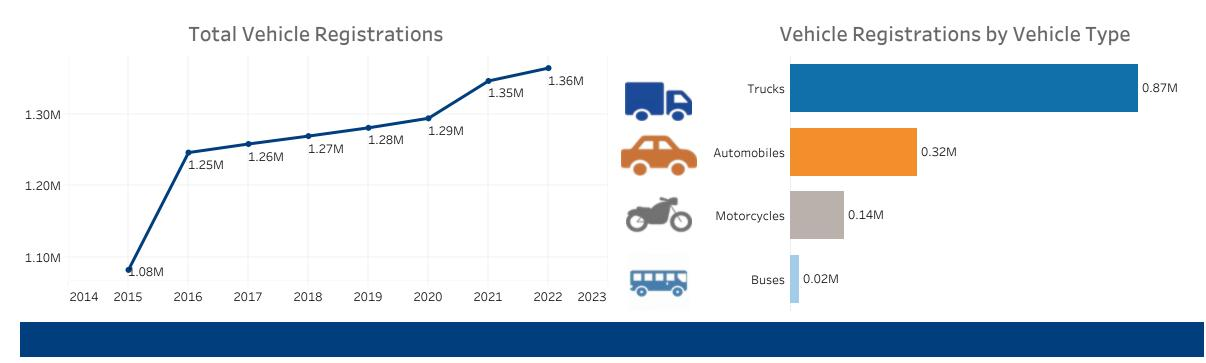
Public Road Lane Miles

(miles)

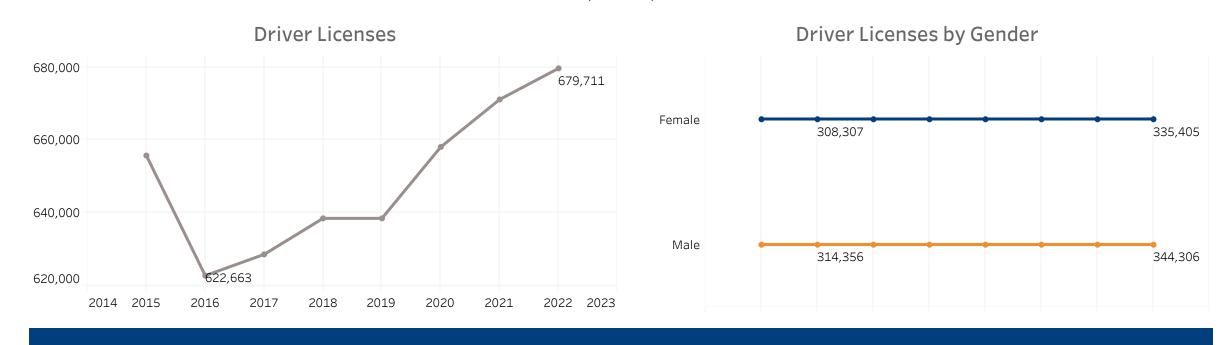


Vehicle Registrations

(millions)



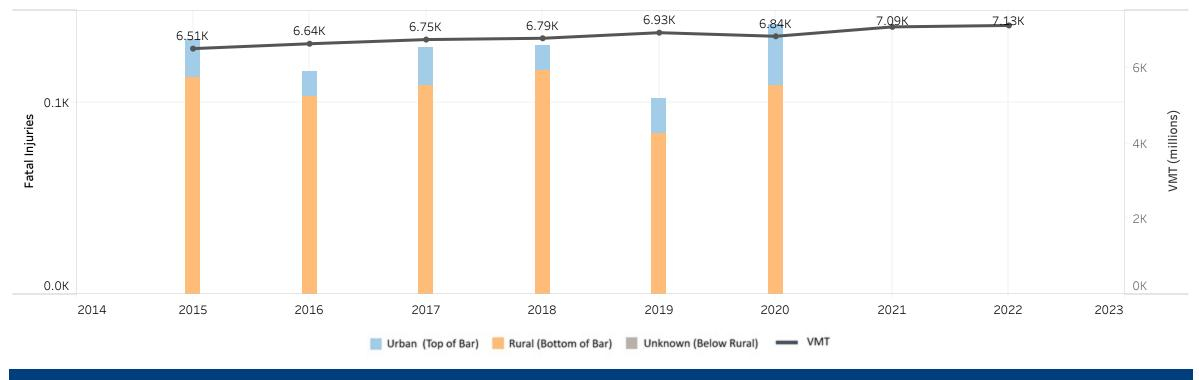
Driver Licenses (millions)



Vechicle Crash Fatalities

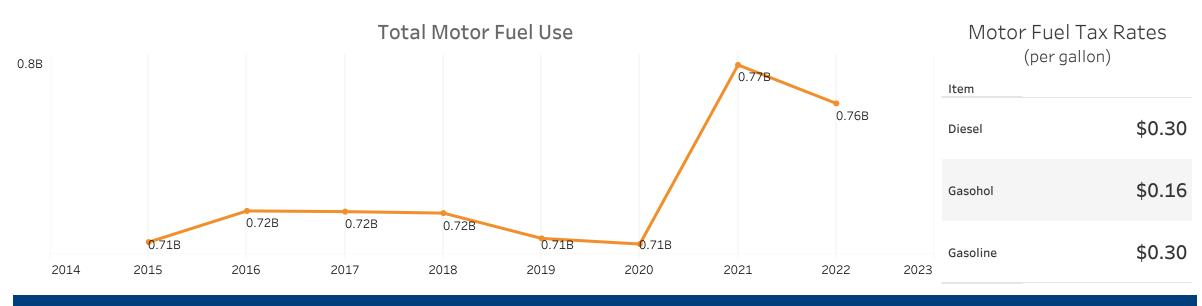
*(No bar indicates that there is no data available for that year)

(thousands)

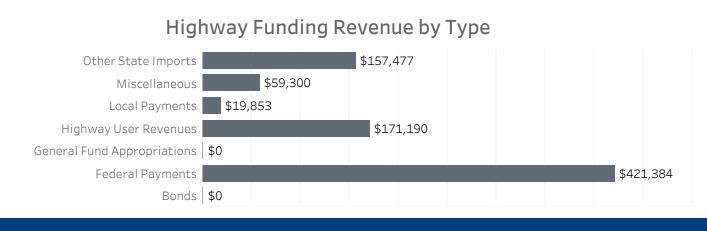


Motor Fuel Use





Highway Funding Revenue (thousands)



Total Highway Funding Revenue

\$829,204

Highway Funding Expenditures

(thousands)

