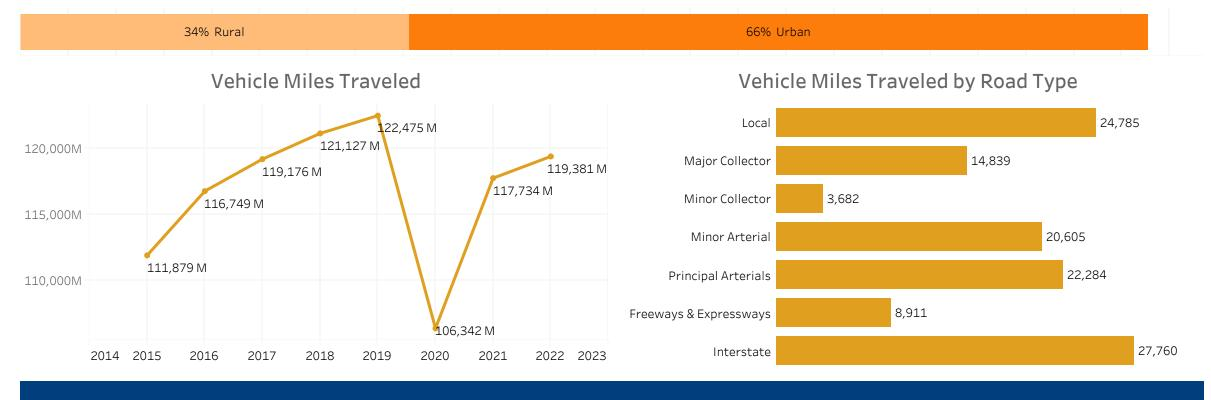
State North Carolina	<b>Year</b> 2021	
Population	Vehicle Miles Traveled	Land Area (sq. miles)
10,551,162	117,734,433,910	
Max. Value 10,551, 3.2% of national	5.7% of national	No Data
Public Road Length	Public Road Lane Miles	Motor Fuel Use (thousand gallons)
108,074	230,167	<b>6,301,706</b>
4.7% of national	4.3% of national	4.4% of national
Driver Licenses	Vehicle Registrations	
7,765,109	8,707,506	
3.4% of national	3.4% of national	
	Population (millions)	
		10.70M
		10.60M 10.55M
	10.49M 10.38M	
	10.27M	
10.15M		

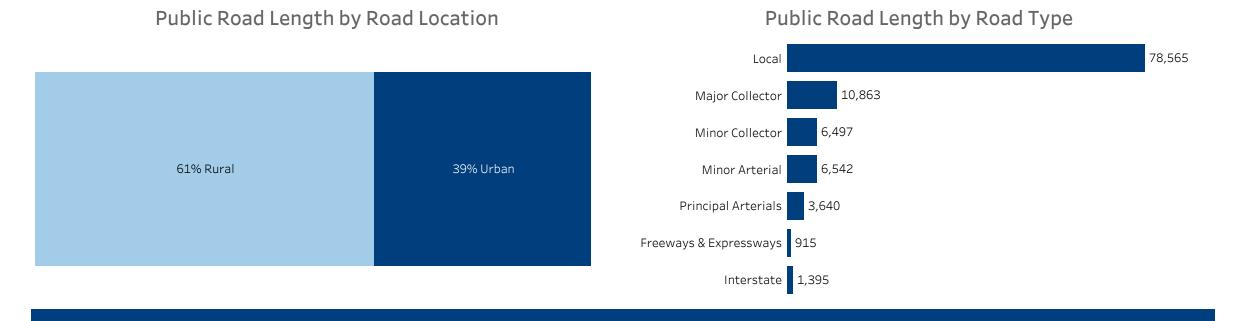
Vehicle Miles Traveled (millions)

Vehicle Miles Traveled by Location



## Public Road Length



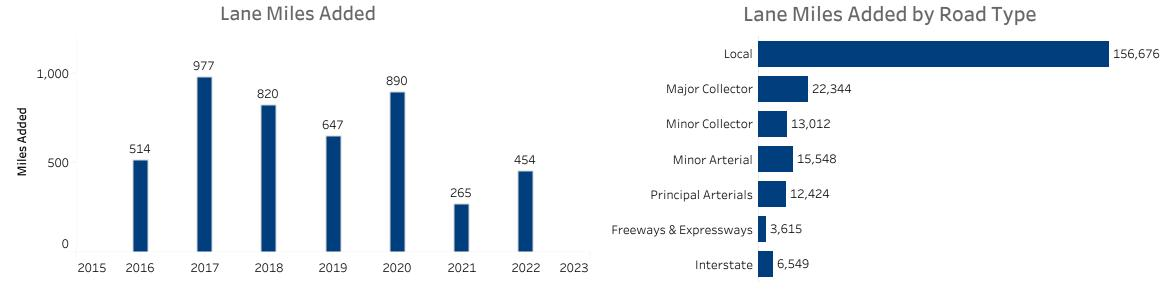


### Vehicle Miles Traveled & Public Road Length

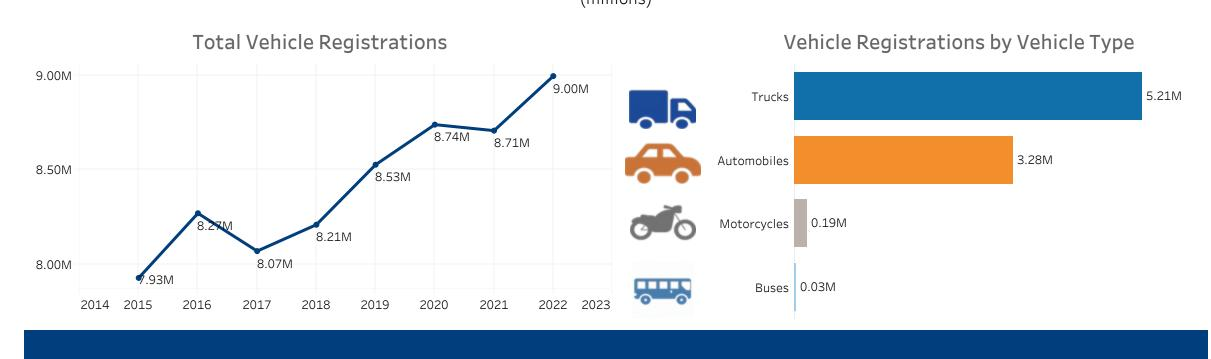
	(percent)	
	Vehicle Miles Traveled	Public Road Length
Local	20.3%	72.5%
Major Collector	12.1%	10.1%
Minor Collector	• 3.0%	6.0%
Minor Arterial	16.6%	6.0%
Principal Arterials	18.4%	• 3.4%
Freeways & Expressways	7.1%	• 0.8%
Interstate	22.5%	• 1.3%

#### **Public Road Lane Miles**

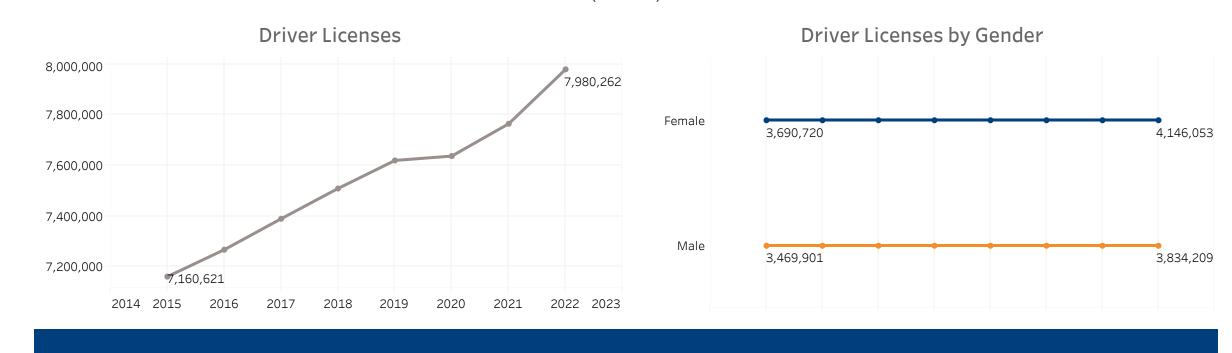
(miles)



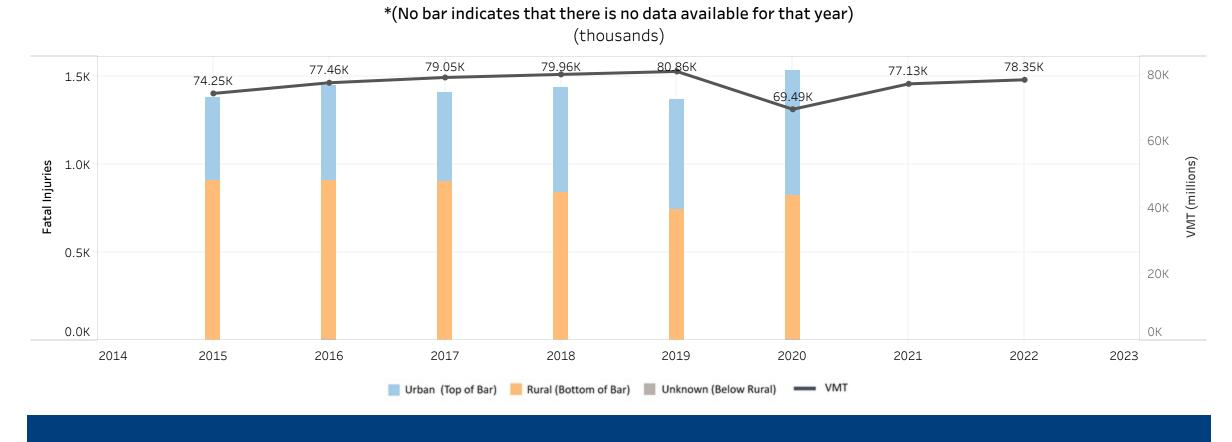
Vehicle Registrations (millions)



**Driver Licenses** (millions)

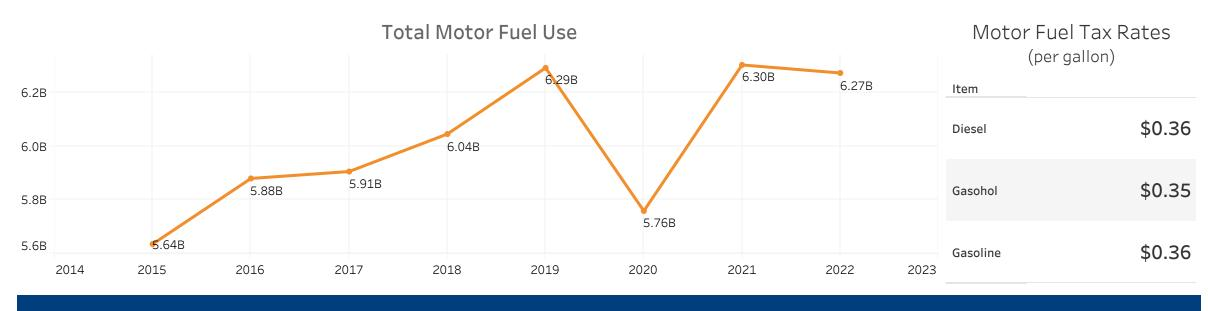


**Vechicle Crash Fatalities** 

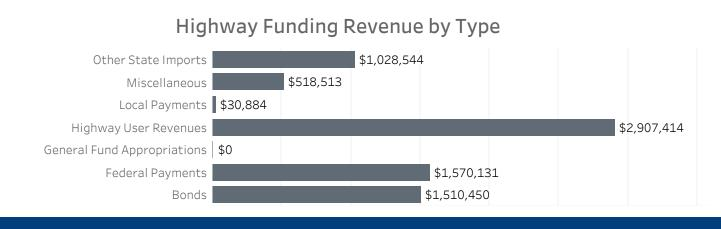


Motor Fuel Use





#### **Highway Funding Revenue** (thousands)



Total Highway Funding Revenue

\$7,565,936

# Highway Funding Expenditures

(thousands)

