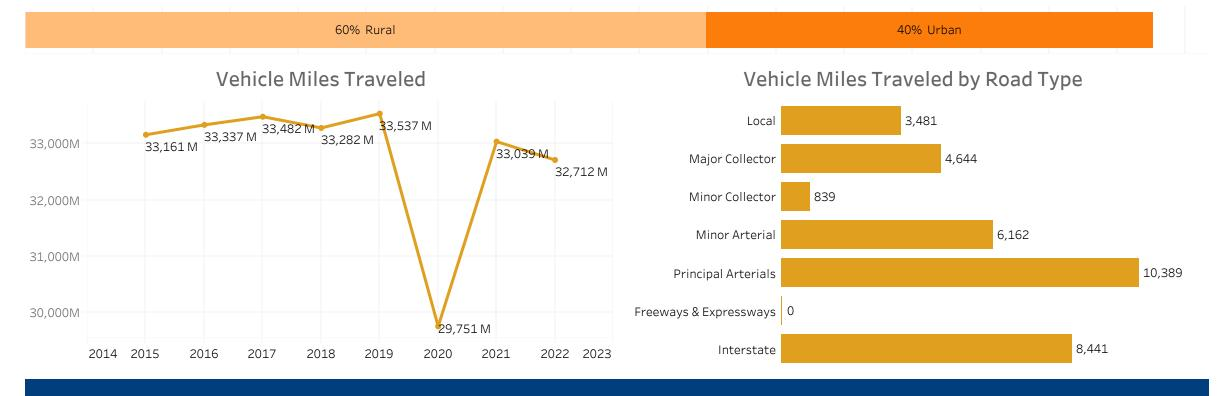
With Department of Transportation Redered Highway Administration						
State Iowa			Year 2021			
Max	Population 3,193,079 Value 3,193,079 1.0% of national		Vehicle Miles Travel 33,039,277,64 2.0% of national		Land Area (sq. miles) No Data	
 	Public Road Length (miles) 114,878 5.7% of national Driver Licenses 2,345,355		Public Road Lane Mil 235,971 5.7% of national Vehicle Registration 3,839,312		Motor Fuel Use (thousand gallons) 2,421,751 1.8% of national	
	2, 343, 333 1.0% of national		2.0% of national Population			
3.20M			(millions)			
3.18M					3.19M	
3.16M			3.16M 3.16M	3.16M		
3.14M 3.12M	3.13M	3.15M				
2014	2015 2016	2017	2018 2019	2020	2021 2022 2023	

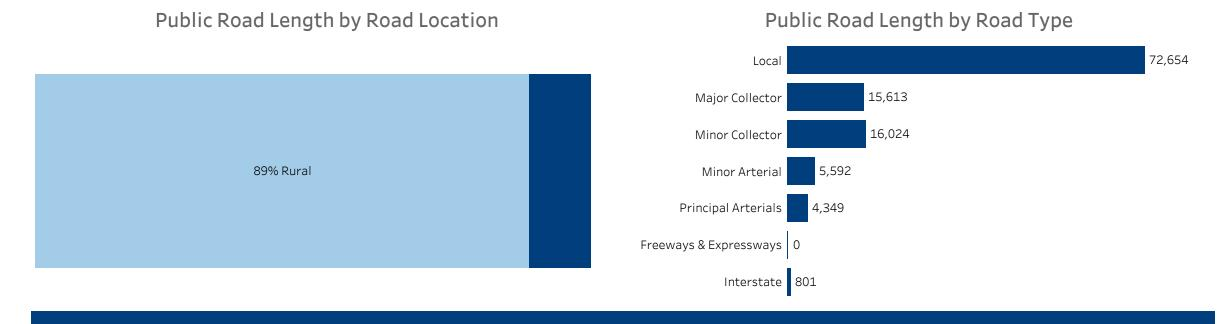
Vehicle Miles Traveled (millions)

Vehicle Miles Traveled by Location



Public Road Length



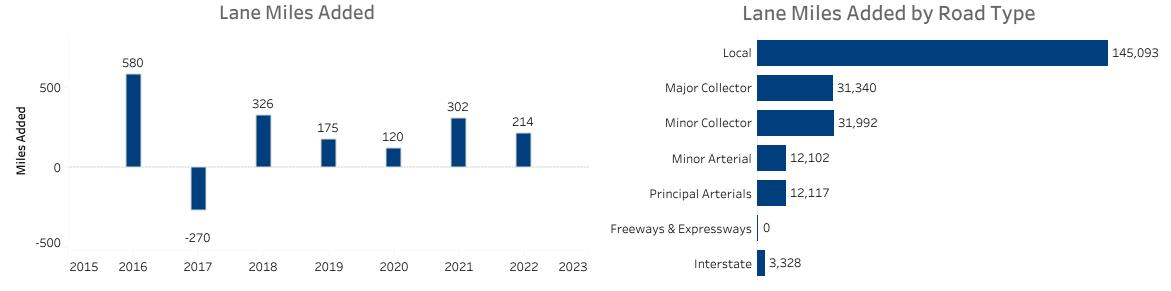


Vehicle Miles Traveled & Public Road Length

	(percent)		
	Vehicle Miles Traveled	Public Road Length	
Local	9.7%	63.2%	
Major Collector	14.1%	13.6%	
Minor Collector	• 2.5%	13.9%	
Minor Arterial	17.7%	• 4.9%	
Principal Arterials	31.0%	• 3.8%	
Freeways & Expressways	• 0.0%	• 0.0%	
Interstate	25.1%	• 0.7%	

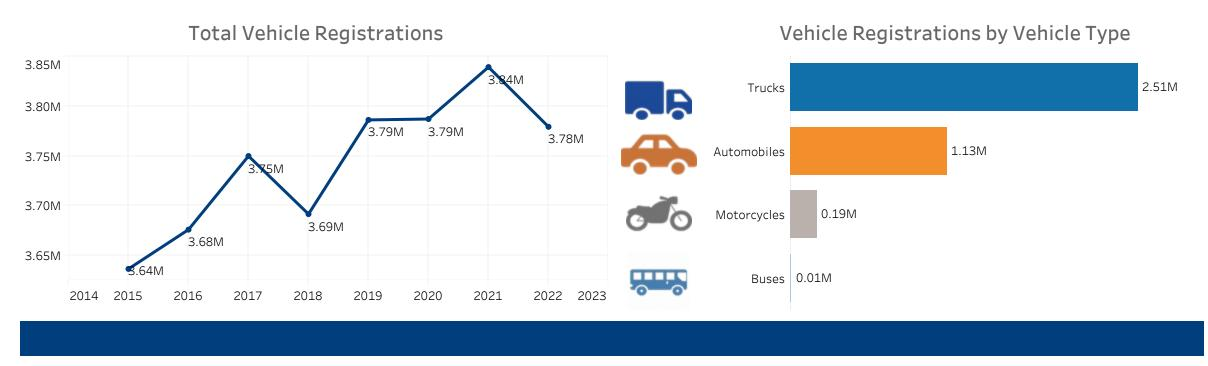
Public Road Lane Miles

(miles)

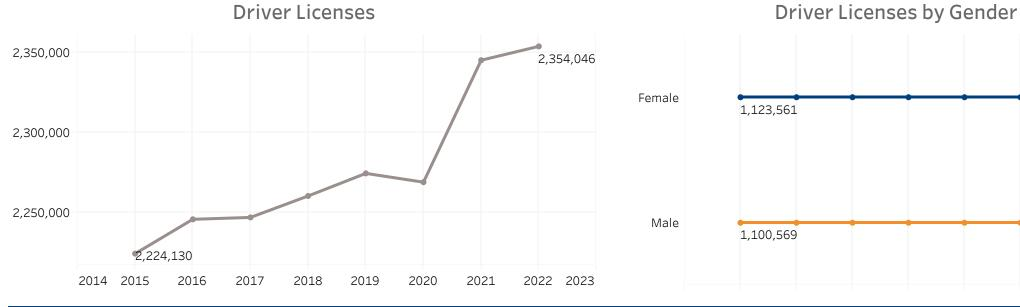


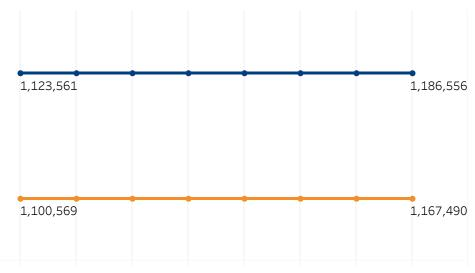
Vehicle Registrations

(millions)



Driver Licenses (millions)

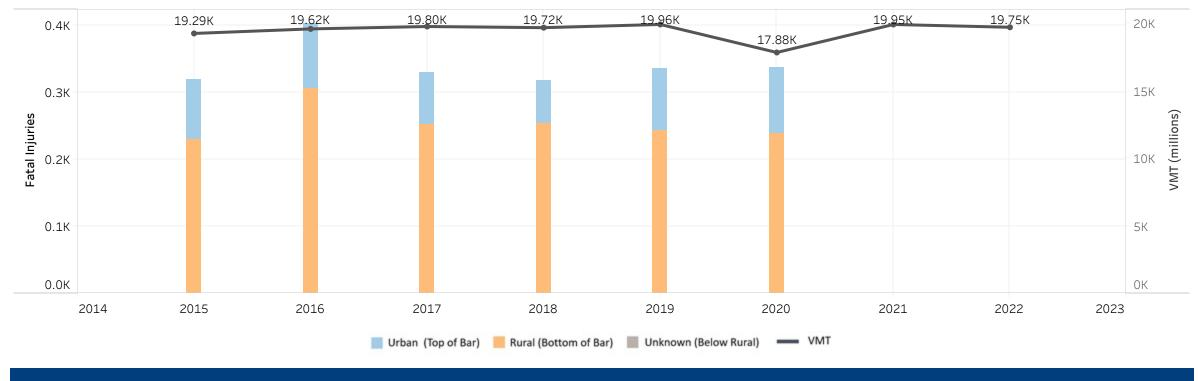




Vechicle Crash Fatalities

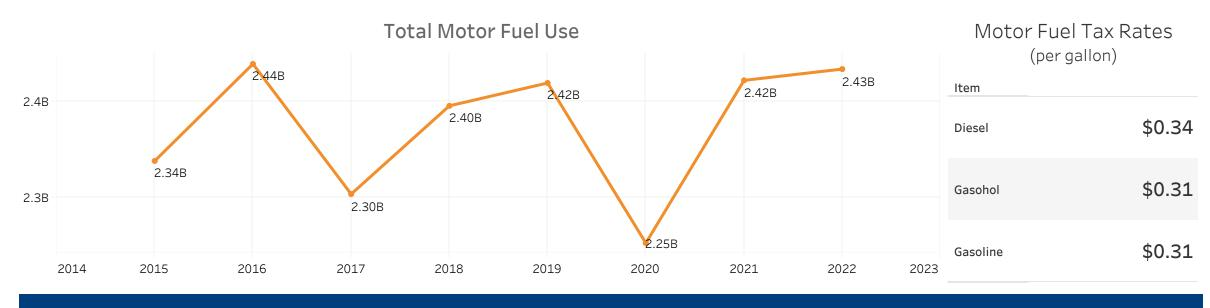
*(No bar indicates that there is no data available for that year)

(thousands)

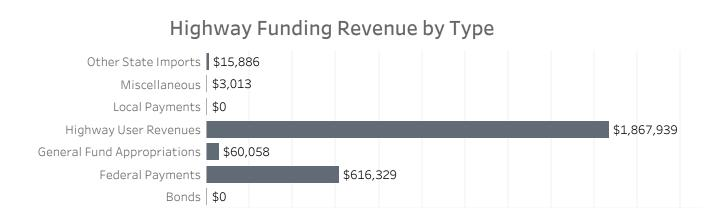


Motor Fuel Use





Highway Funding Revenue (thousands)



Total Highway Funding Revenue

\$2,563,225

Highway Funding Expenditures

(thousands)

