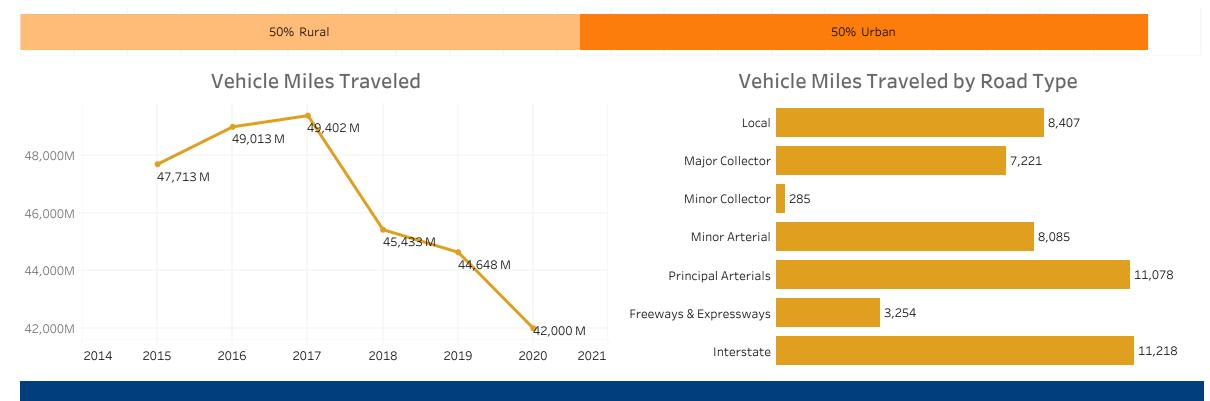
partment sportation al Highway nistration	Highway Statis			to the visual and sel		Stracts
AHOMA	State Oklahoma			Year 2020		
	Population	-	Vehicle Miles Traveled 42,000,178,540			Land Area
	3,980,783	\bigcirc				(sq. miles) 68,595
Max	x. Value 3,980,783 1.2% of national		2.3%	ofnational		1.9% of national
	Public Road Length (miles)		Public Ro	ad Lane Miles		Motor Fuel Use (thousand gallons)
E	115,079		239,687			2,723,052
	4.2% of national		4.2%	ofnational		2.2% of national
_	Driver Licenses 2,550,560 1.2% of national		Vehicle Registrations 3,730,247 1.6% of national			
			Populatio (millions)	on		
						3.98M
					3.96M	
				3.94M		
	3.9 3.9	2M	3.93M			
2014	2015 2016		2017	2018	2019	2020

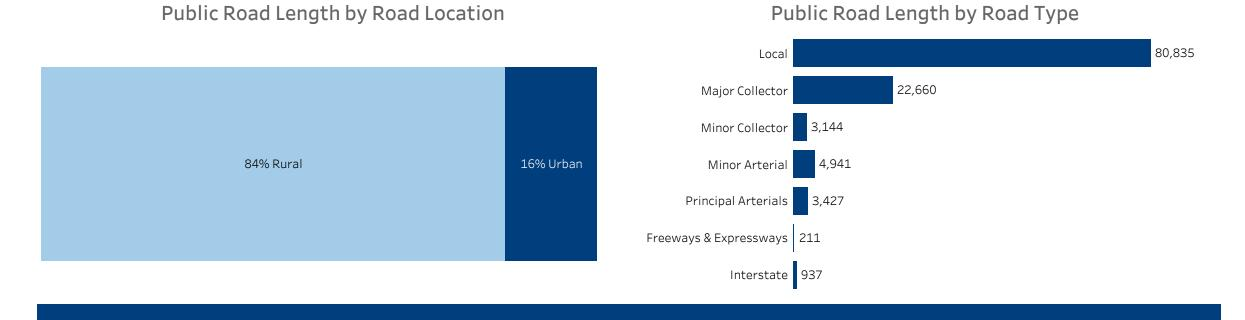
Vehicle Miles Traveled (millions)

Vehicle Miles Traveled by Location



Public Road Length



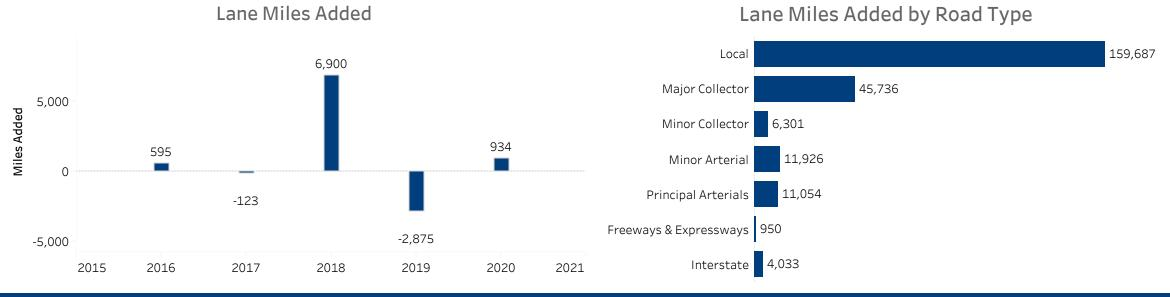


Vehicle Miles Traveled & Public Road Length

	(percent)	
	Vehicle Miles Traveled	Public Road Length
Local	10.6	6% 69.4%
Major Collector	16.0	0% 19.6%
Minor Collector	• 0.4	4% • 2.7%
Minor Arterial	17.6	6% 4.3%
Principal Arterials	24.3	3 % 3 .0%
Freeways & Expressways	6.2	2% · 0.2%
Interstate	24.8	3 % • 0.8%

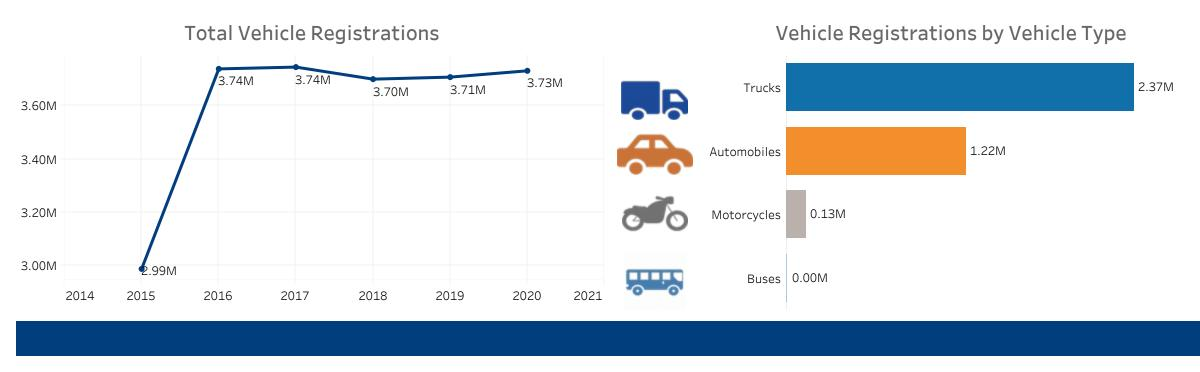
Public Road Lane Miles

(miles)

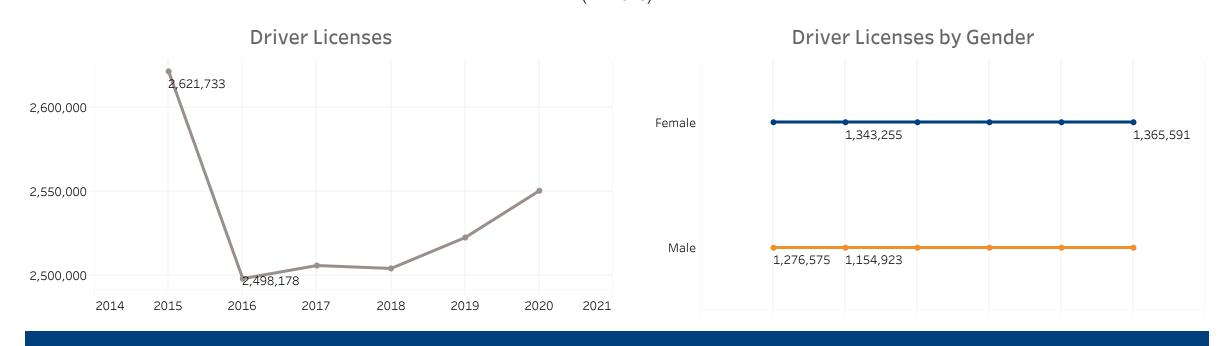


Vehicle Registrations

(millions)



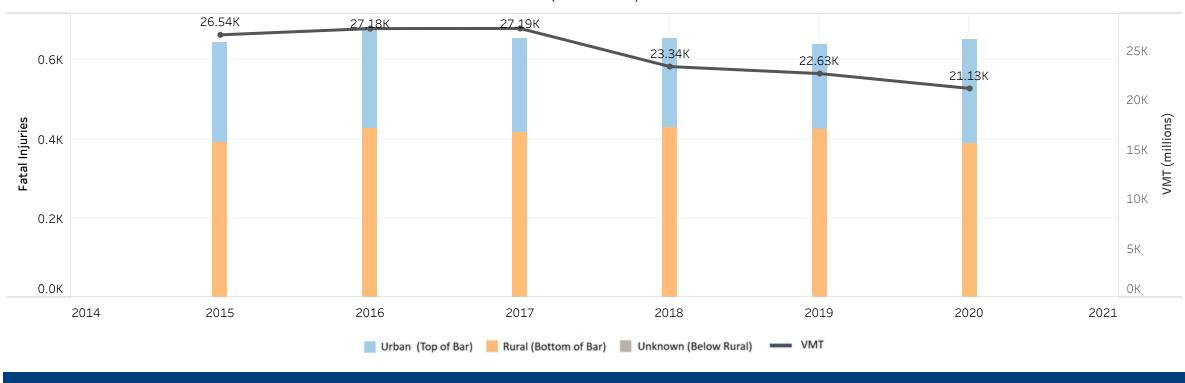
Driver Licenses (millions)



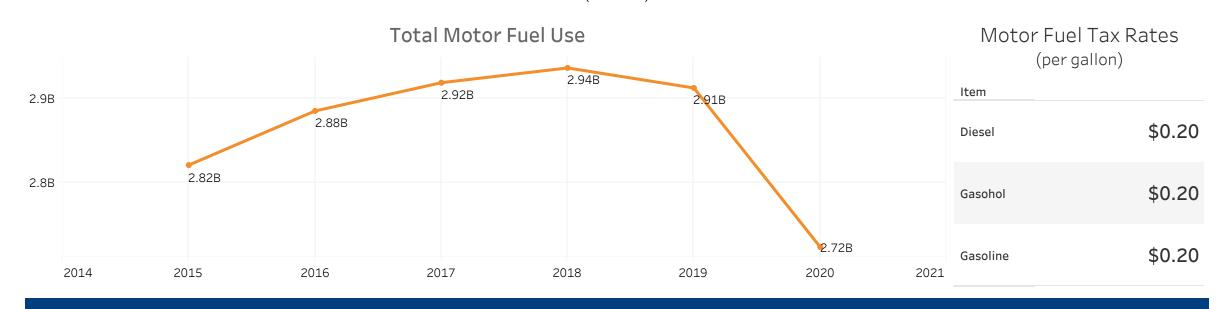
Vechicle Crash Fatalities

*(There are very few unknown fatalities, so they may not appear on the bar chart because of the y-axis scale)

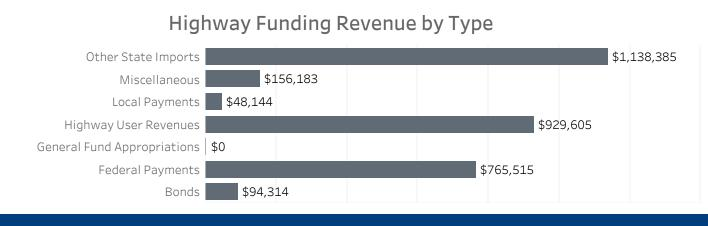
(thousands)



Motor Fuel Use (billions)



Highway Funding Revenue (thousands)

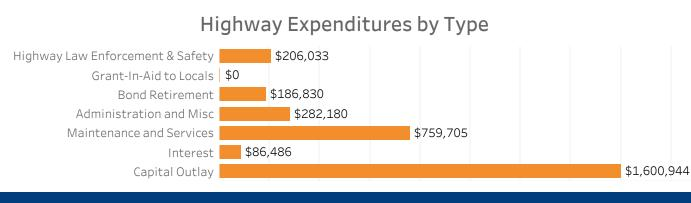


Total Highway Funding Revenue

\$3,132,146

Highway Funding Expenditures

(thousands)



Total Highway Expenditures

