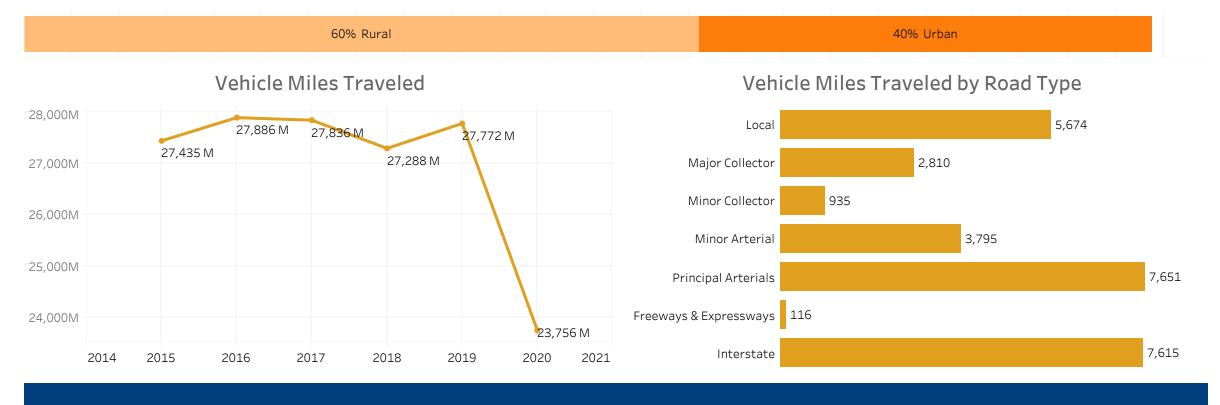
Wis Department of Transportedion Federal Highway Administration					
÷	State New Mexico	Year 2020			
Ma	Population 2,106,319 x. Value 2,106,319 0.6% of national	Vehicle Miles Traveled 23,756,435,600 1.6% of national	Land Area (sq. miles) 121,298 3.4% of national		
	Public Road Length (miles) 72,092 2.1% of national	Public Road Lane Miles 150,747	Motor Fuel Use (thousand gallons) 1,565,230 1.5% of national		
≥ =	Driver Licenses 1,473,219	Vehicle Registrations 1,783,151			
0.6% of national 1.0% of national Population (millions)					
2.10M 2.09M		2.10M 2.10M			
2.09M 2.08M 2014	2.09M 2.08M 2015 2016	2.09M 2017 2018 2019	2020 202		
		Vehicle Miles Traveled			

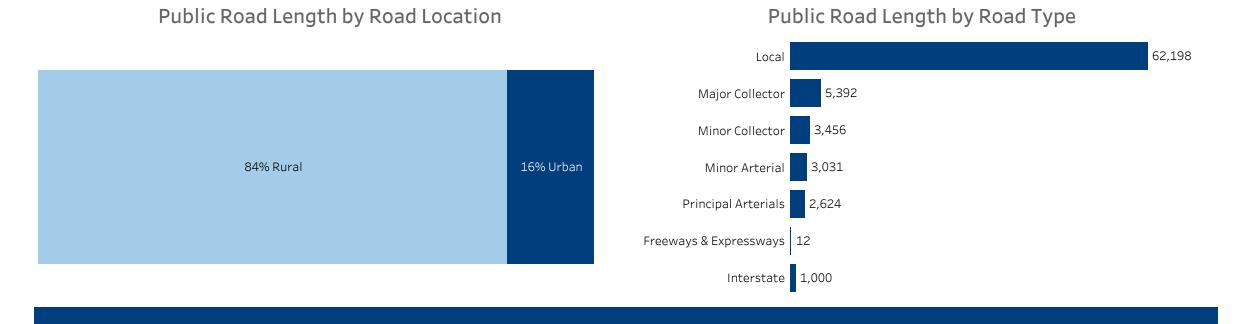
Vehicle Miles Traveled by Location

(millions)



Public Road Length



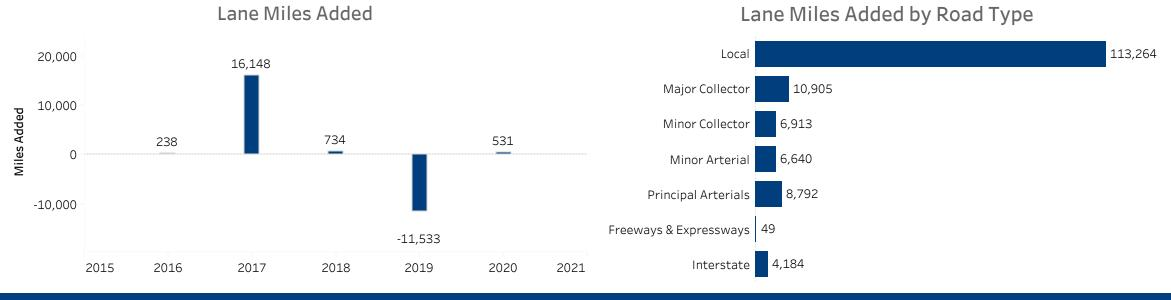


Vehicle Miles Traveled & Public Road Length

	(percent)	
	Vehicle Miles Traveled	Public Road Length
Local	17	78.6%
Major Collector	9	.9% 7.4%
Minor Collector	• 2	.4% • 4.8%
Minor Arterial	13	• 4.2%
Principal Arterials	28	• 3.6%
Freeways & Expressways	• 0	.4% · 0.0%
Interstate	28	• 1.4%

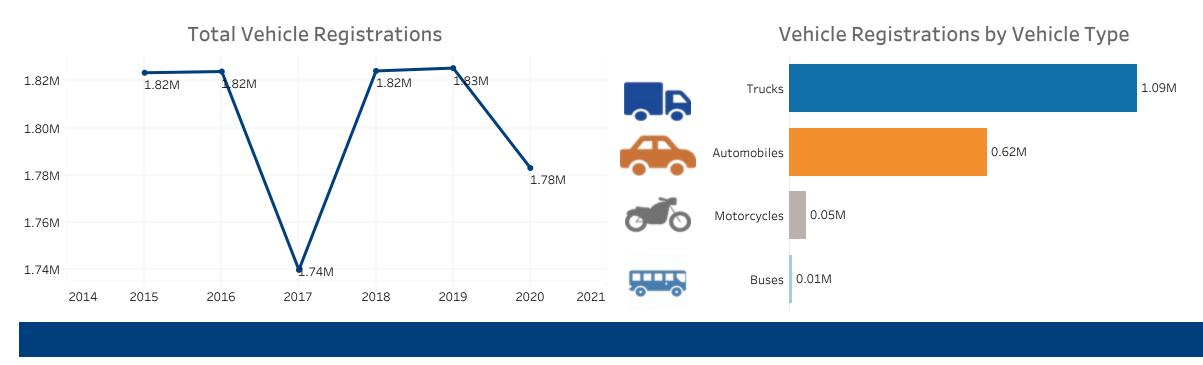
Public Road Lane Miles

(miles)

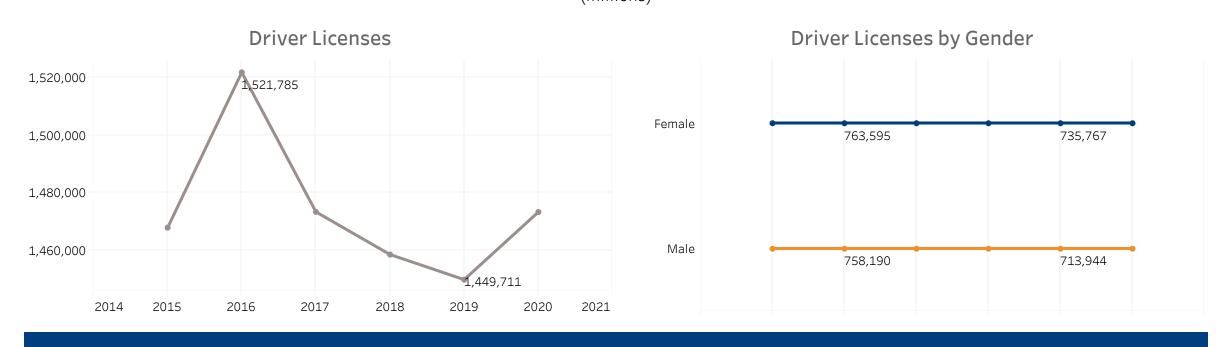


Vehicle Registrations

(millions)



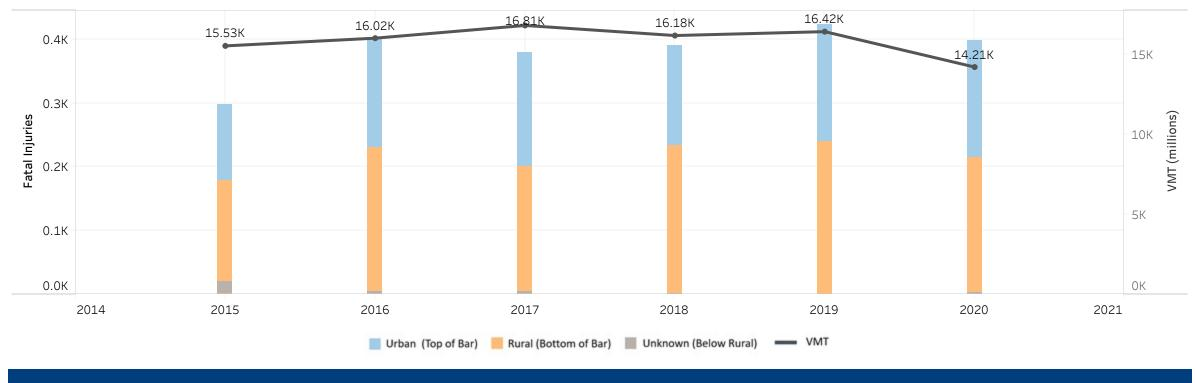
Driver Licenses (millions)



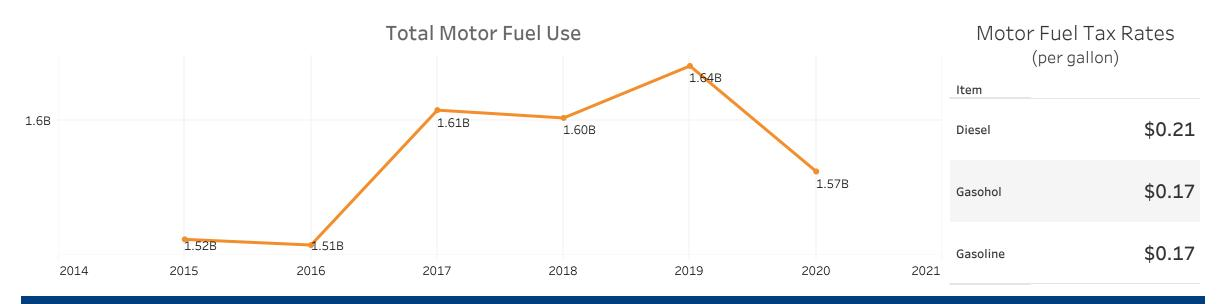
Vechicle Crash Fatalities

*(There are very few unknown fatalities, so they may not appear on the bar chart because of the y-axis scale)

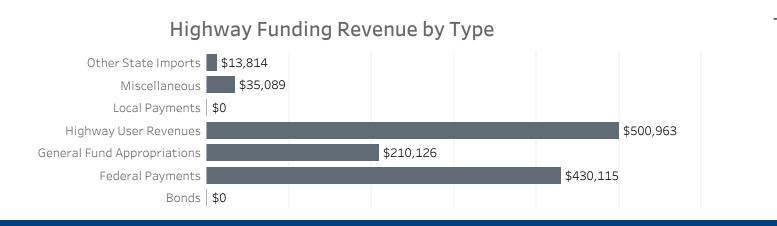
(thousands)



Motor Fuel Use (billions)



Highway Funding Revenue (thousands)



Total Highway Funding Revenue

\$1,190,107

Highway Funding Expenditures

(thousands)



Total Highway Expenditures

