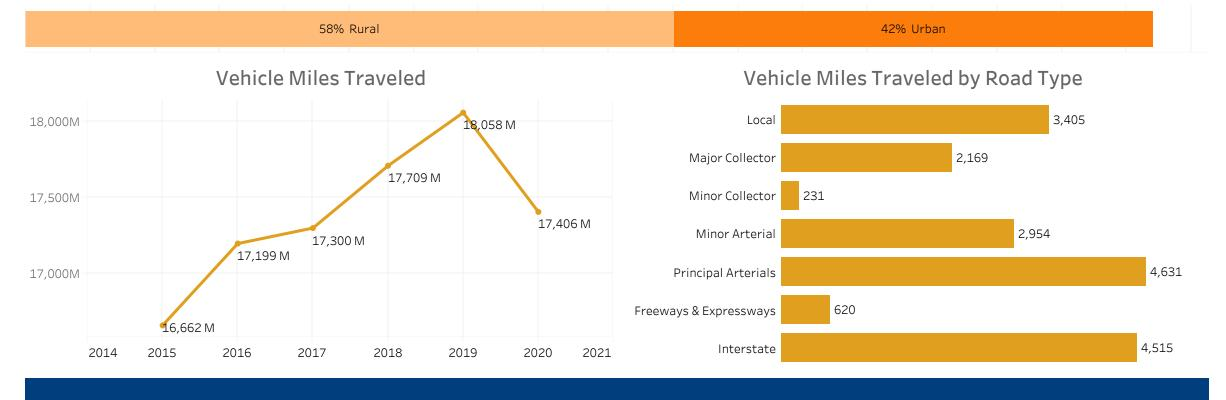
	Stics Series: State Statistica v any chart in a table format, tab to the visual and select enter)				
State Idaho					
Population iiii 1,826,913 Max. Value 1,826,91 0.6% of national	Vehicle Miles Traveled 17,406,417,620	Land Area (sq. miles) 82,643 2.3% of national			
Public Road Length (miles) 53,281 1.6% of national	Public Road Lane Miles109,0591.3% of national	Motor Fuel Use (thousand gallons) 1,188,559 1.3% of national			
Driver Licenses 1,285,331 0.6% of national	Vehicle Registrations1,917,6770.8% of national				
	Population (millions)				
.80M		1.83M			
.75M	1.75M 1.72M	1.79M			
70M 1. 65M 2014 2015 2016	58M 2017 2018 20	019 2020 2			

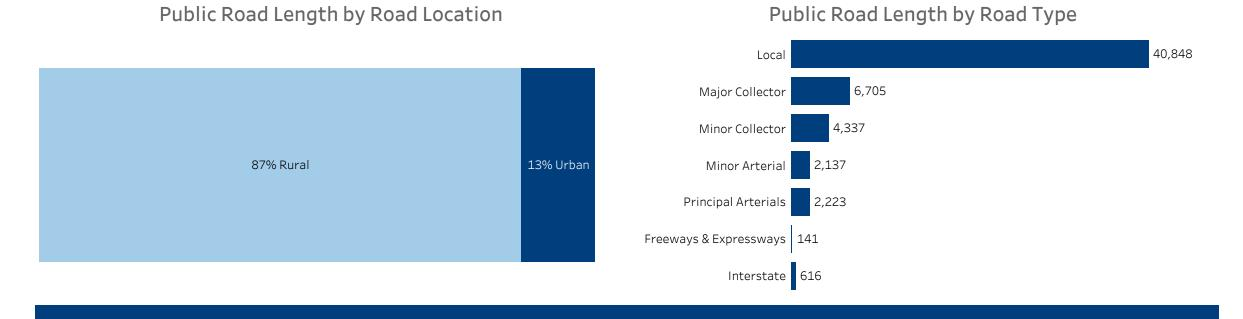
#### Vehicle Miles Traveled (millions)

Vehicle Miles Traveled by Location



## Public Road Length



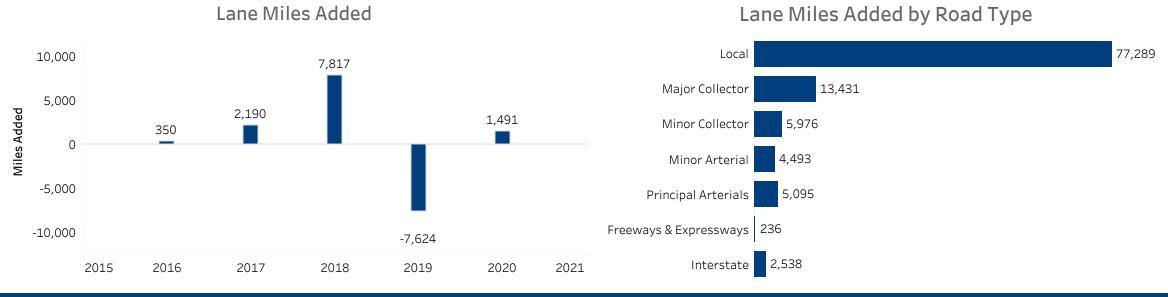


#### Vehicle Miles Traveled & Public Road Length

	(perce	nt)		
	Vehicle Miles Traveled		Public Road Length	
Local		18.2%		72.5%
Major Collector	•	12.3%		12.6%
Minor Collector	٠	0.9%	٠	5.6%
Minor Arterial	•	16.5%	•	4.0%
Principal Arterials		25.6%	•	4.0%
Freeways & Expressways	•	2.2%	•	0.1%
Interstate		24.2%	•	1.2%

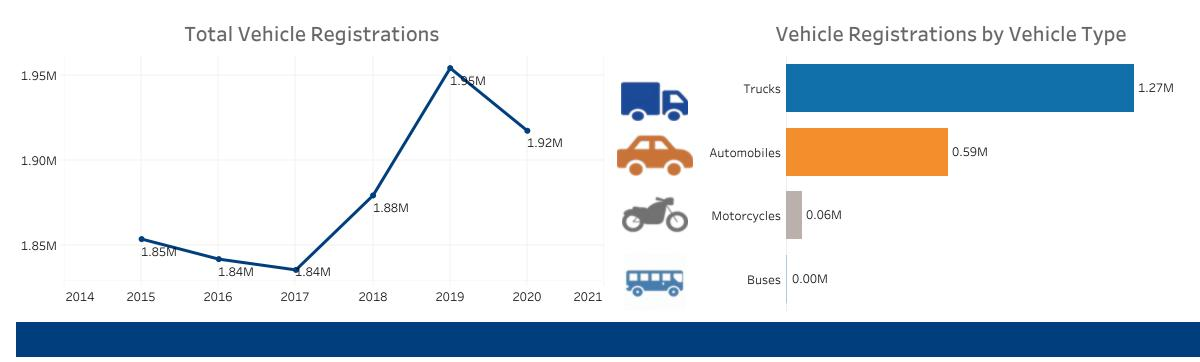
### **Public Road Lane Miles**

(miles)

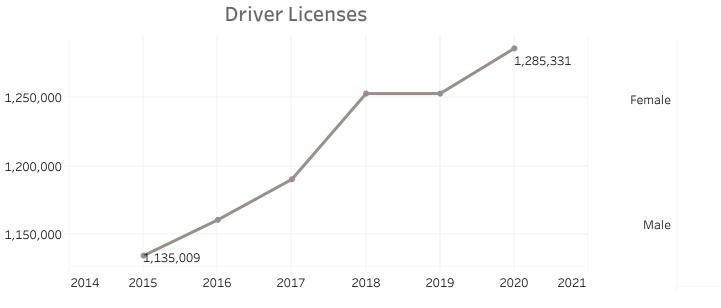


Vehicle Registrations

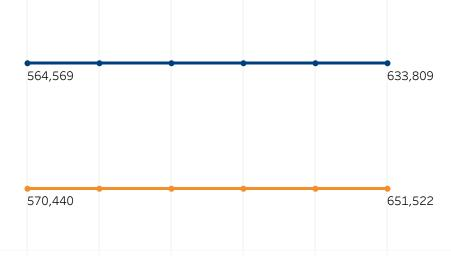
(millions)



**Driver Licenses** (millions)



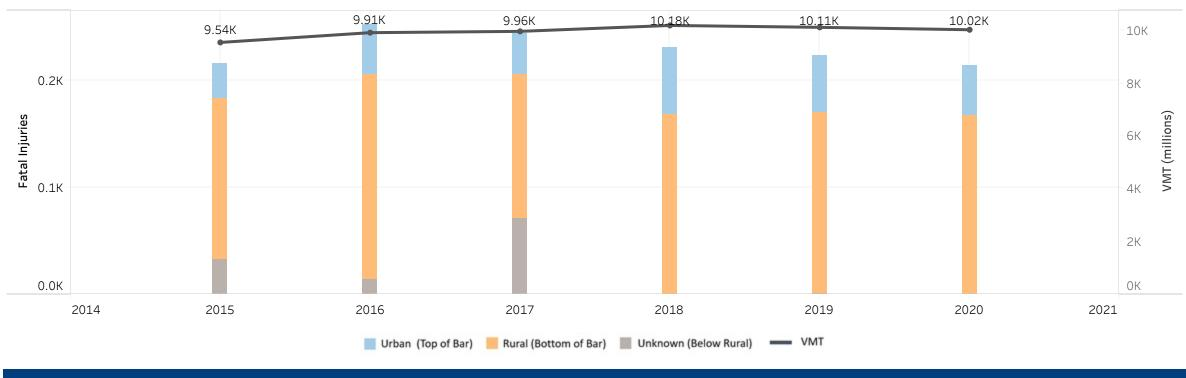




#### **Vechicle Crash Fatalities**

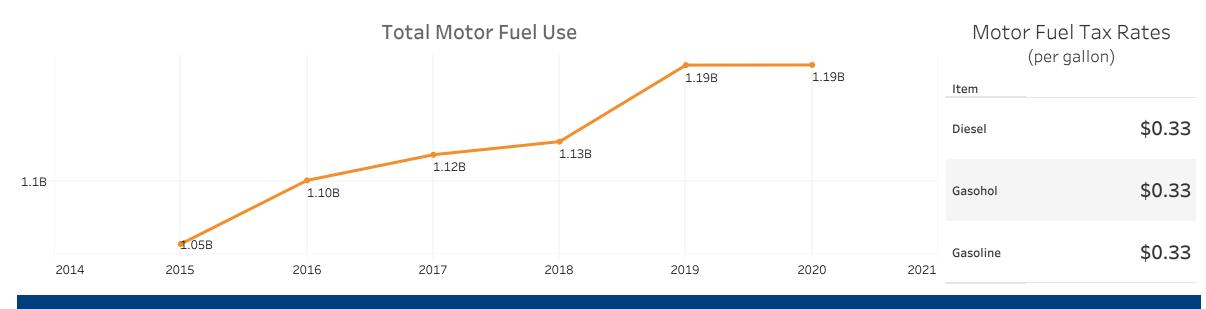
\*(There are very few unknown fatalities, so they may not appear on the bar chart because of the y-axis scale)

(thousands)

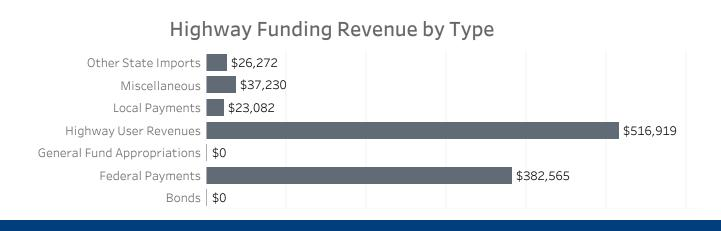


**Motor Fuel Use** 





**Highway Funding Revenue** (thousands)

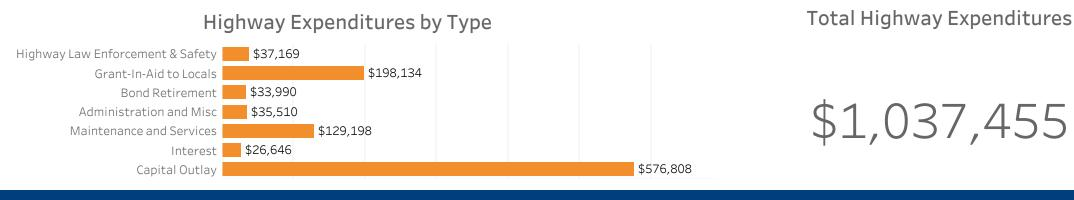


Total Highway Funding Revenue

\$986,068

# Highway Funding Expenditures

(thousands)



\$1,037,455