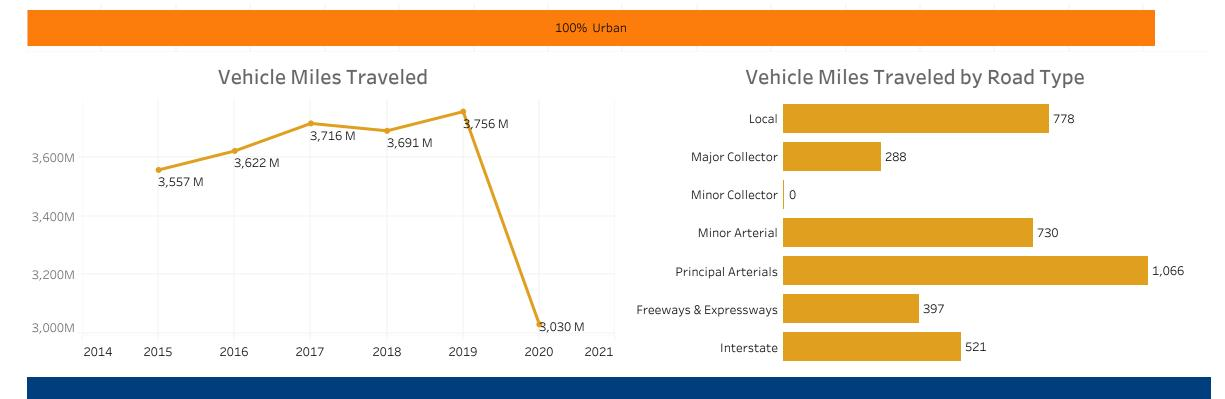
712,816 (sq. miles) Max. Value 712,816 0.2% of national 0.2% of national 0.2% of national 0.2% of national 0.10% of national 0.0% of national 0.2% of national 0.0% of national 0.10% of national 0.0% of national 1111,15 1111,15	712,816 (sq. milk) Max: Value 712,816 Max: Value 712,816 0.2% of national 0.2% of national 0.2% of national 0.2% of national 0.2% of national 0.0% of national 0.1% of national 0.1% of national 0.2% of national 0.1% of national 0.1% of national 0.1% of national 0.2% of national 0.1% of national 0.1% of national 0.1% of national 0.2% of national 0.5% of national	ist. of Col.	2020	
712,816 Image: Value 712,816 Image: State of national 0.2% of national 0.0% of national Nax: Value 0.2% of national 0.2% of national 0.0% of national 0.0% of national Public Road Length (miles) Image: State of national Public Road Lane Miles Image: State of national 0.0% of national 1,516 Image: State of national 0.1% of national Image: State of national Image: State of national Driver Licenses Vehicle Registrations 0.1% of national 0.1% of national 520,865 Image: State of national 0.5% of national 0.5% of national 0.2% of national 0.5% of national 0.5% of national 0.71M	712,816 Image: State of national 3,030,473,970 Image: State of national 0.0% of national 0.0% of national Next Value 712,816 Image: State of national 0.2% of national 0.0% of national 0.0% of national Public Road Length (miles) Image: State of national Public Road Lane Miles Image: Motor Full Image: State of national Image: State of nation Image	Population	Vehicle Miles Traveled	Land Area
0.2% of national 0.2% of national 0.0% of national Public Road Length (miles) Public Road Lane Miles Motor Fuel (thousand gall 1,516 3,448 Image: Comparison of the c	0.2% of national 0.2% of national 0.0% of national Public Road Length (miles) Public Road Lane Miles Motor Fu 1,516 3,448 Image: Comparison of national 111,1 0.1% of national 0.1% of national 0.1% of national 0.1% of national Driver Licenses Vehicle Registrations 0.1% of national 0.1% of national 0.2% of national 0.5% of national 0.5% of national 0.1% of national	712,816	3,030,473,970 <	61.05
(miles) 1,516 0.1% of national 0.1% of national	(miles) 1,516 0.1% of national 0.1% of national 0.1% of national 0.1% of national 0.1% of national 0.1% of national 0.1% of national 0.2% of national 0.2% of national 0.5% of national 0.5% of national 0.5% of national		0.2% of national	0.0% of national
520,865 0.2% of national 0.2% of national 0.5% of national Population (millions) 0.71M	520,865 356,537 0.2% of national 0.5% of national Population (millions)	(miles) 1,516	3,448	Motor Fuel Us (thousand gallons) 111,130 0.1% of national
Population (millions)	Population (millions)	le l		
(millions) 0.71M 0.71M	(millions)	0.2% of national	0.5% of national	
0.71M	0.71M			
0.69M	0.69M		0.69M	

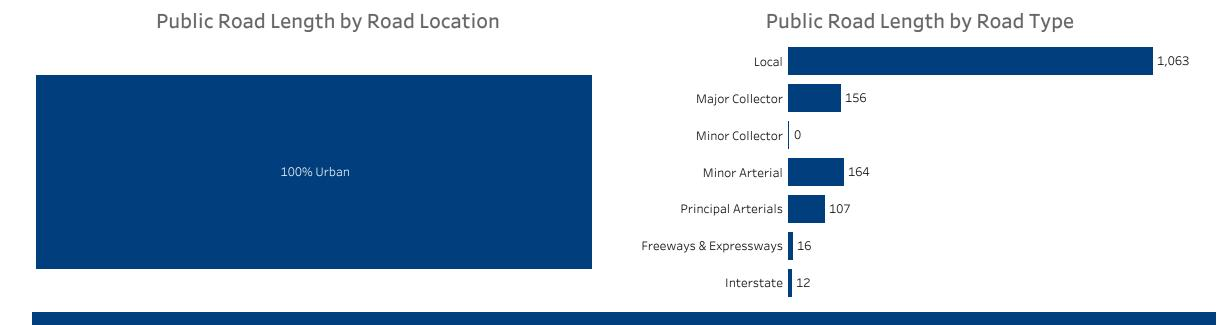
Vehicle Miles Traveled (millions)

Vehicle Miles Traveled by Location



Public Road Length





Vehicle Miles Traveled & Public Road Length

	(percer	nt)		
	Vehicle Miles Trav	veled	Public Road Len	gth
Local		25.7%		70.1%
Major Collector	•	6.9%	٠	10.3%
Minor Collector		0.0%		0.0%
Minor Arterial	•	17.7%		10.8%
Principal Arterials		25.7%	٠	7.0%
Freeways & Expressways	•	10.6%	•	1.0%
Interstate	•	13.3%	•	0.8%

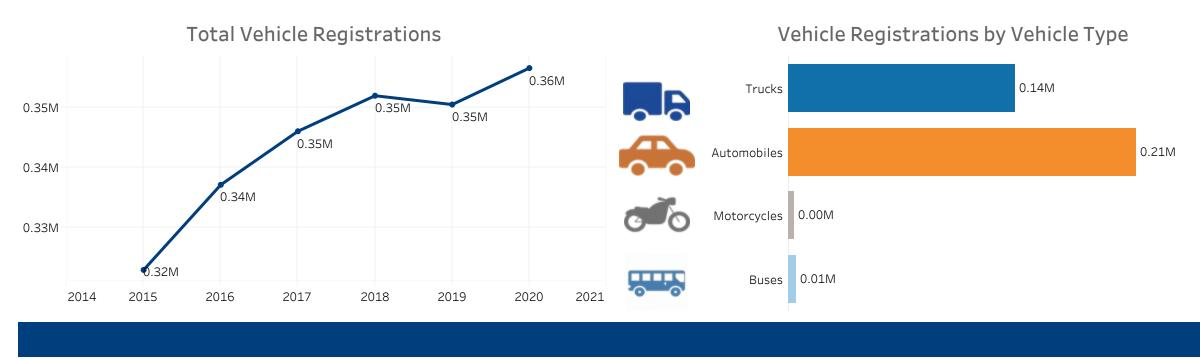
Public Road Lane Miles

(miles)

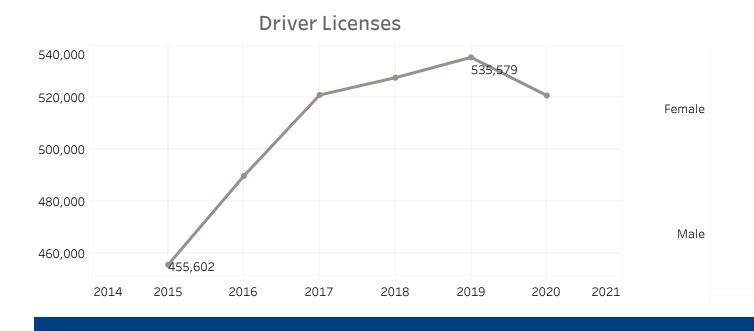


Vehicle Registrations

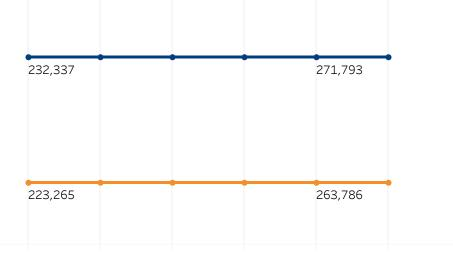
(millions)



Driver Licenses (millions)



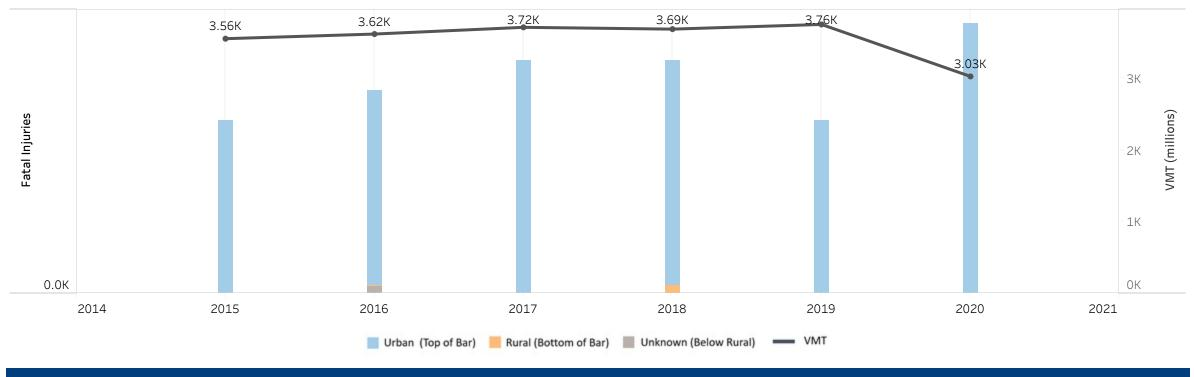
Driver Licenses by Gender



Vechicle Crash Fatalities

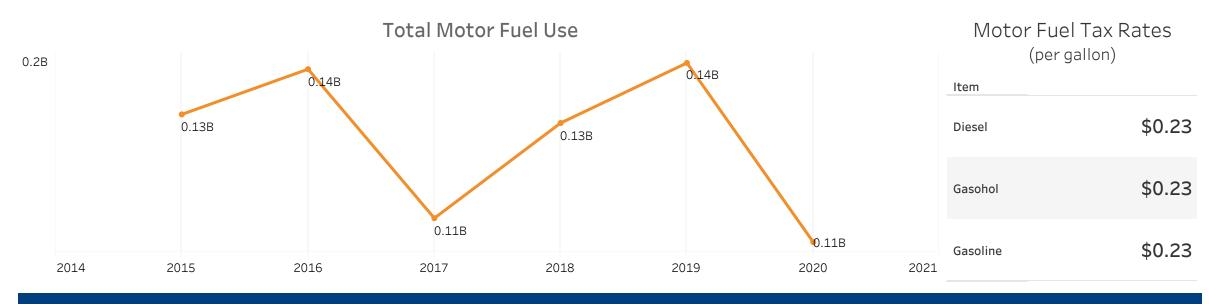
*(There are very few unknown fatalities, so they may not appear on the bar chart because of the y-axis scale)

(thousands)

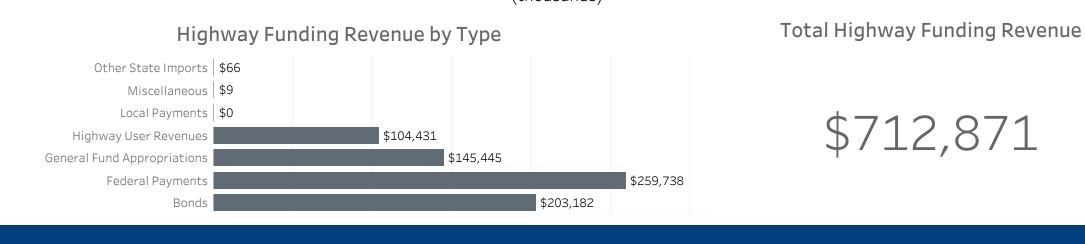


Motor Fuel Use





Highway Funding Revenue (thousands)



Highway Funding Expenditures

(thousands)

