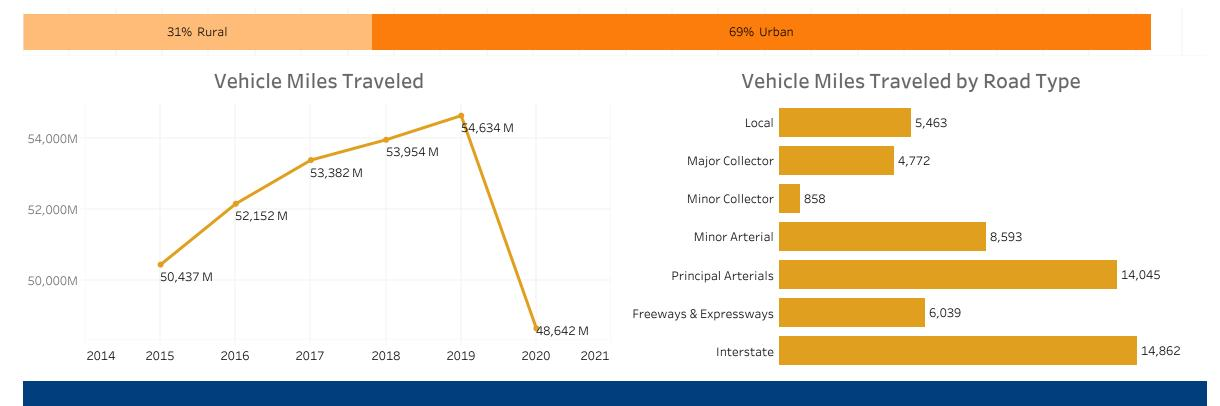
Transportation Ederal Highway dministration	Highway Statis (To view			to the visual and sele		
Colorado			Year 2020			
	Population	-	Vehicle Miles Traveled			Land Area (sq. miles)
Ì	5,807,719	(\mathbf{a})				103,642
Max. Value5,807,7191.8% of national			2.1% of national			2.9% of national
Public Road Length (miles) 89,207			Public Road Lane Miles			Motor Fuel Use (thousand gallons)
		 185,827				2,769,915
	3.2% of national		3.2% of national			1.8% of national
_	Driver Licenses		Vehicle I			
<u> </u>	4,299,447		5,3			
	1.9% of national		2.2% of national			
			Populatio (millions)			
Λ						5.81M
1				5 7014	5.76M	
1			5.61M	5.70M		
1	5.54 5.46M	ŧΜ				
2014	2015 2016		2017	2018	2019	2020

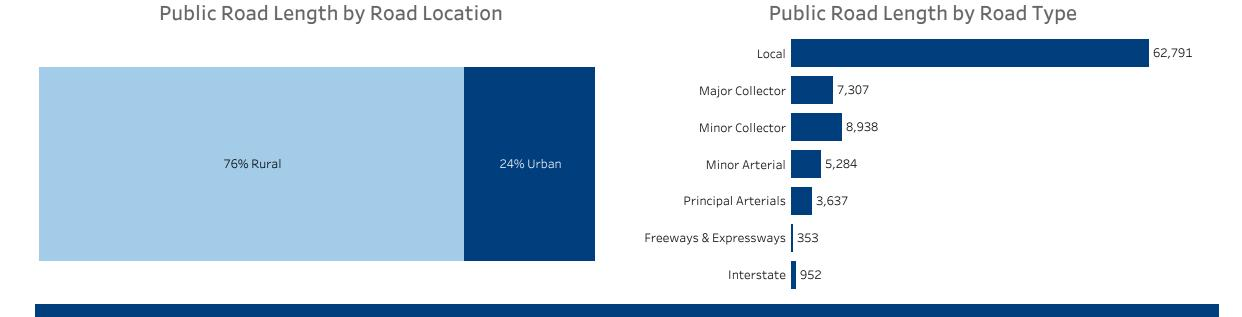
Vehicle Miles Traveled (millions)

Vehicle Miles Traveled by Location



Public Road Length



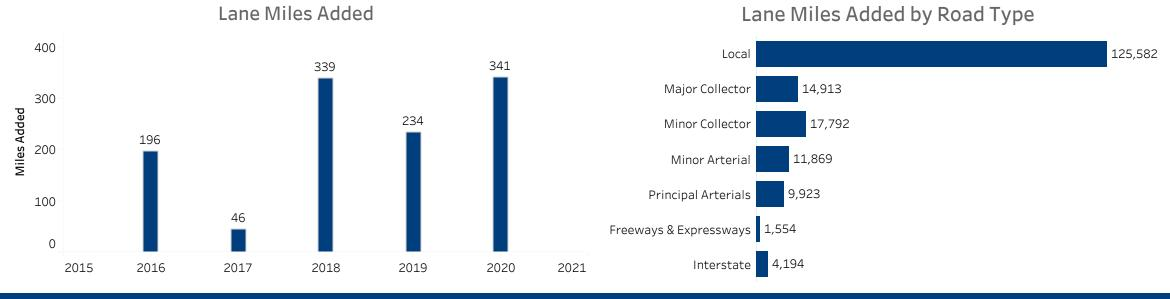


Vehicle Miles Traveled & Public Road Length

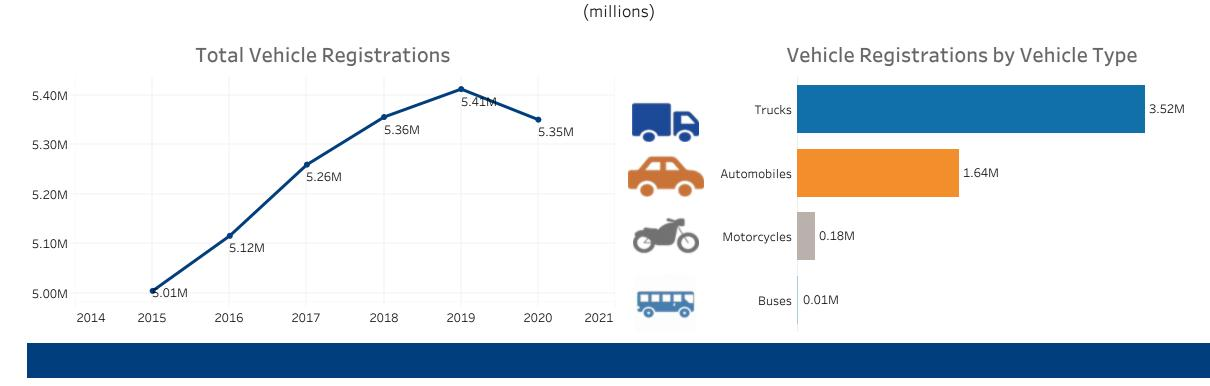
(percent)			
Vehicle Miles Traveled		Public Road Length	
•	10.0%	70.4%	
•	8.8%	8.2%	
•	1.6%	10.0%	
•	16.1%	• 5.9%	
	26.0%	• 4.1%	
•	10.3%	• 0.4%	
	27.1%	• 1.1%	
	Vehicle Miles Travelec	Vehicle Miles Traveled 10.0% 8.8% 1.6% 16.1% 26.0%	

Public Road Lane Miles

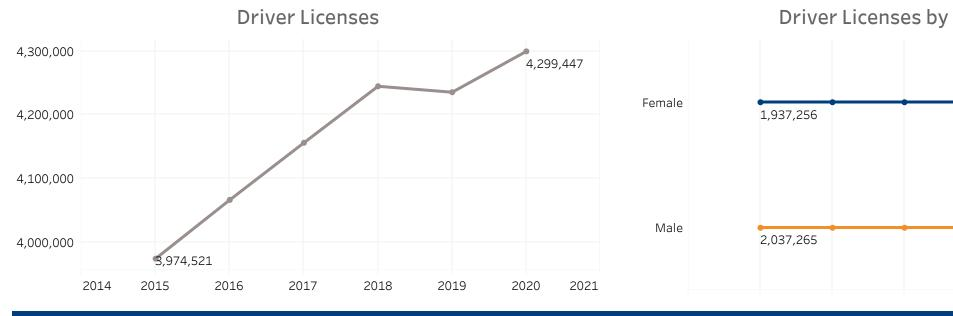
(miles)



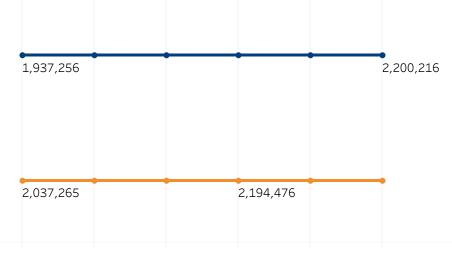
Vehicle Registrations



Driver Licenses (millions)



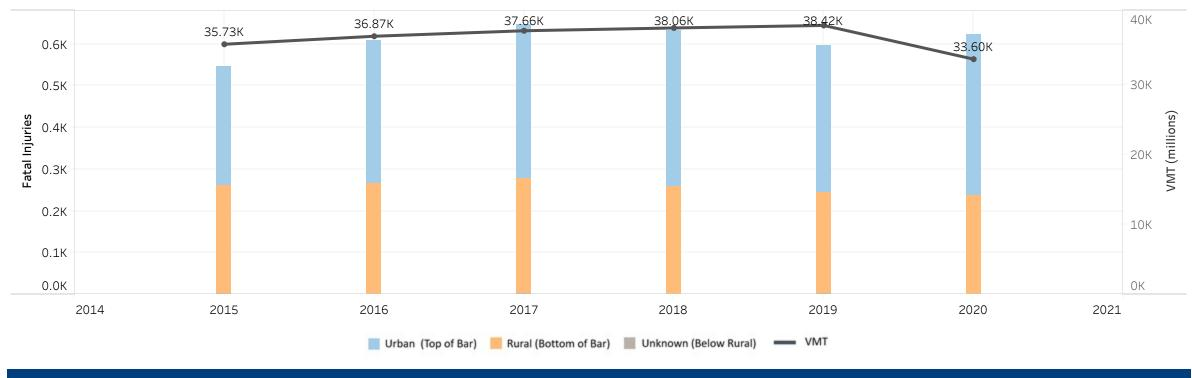
Driver Licenses by Gender



Vechicle Crash Fatalities

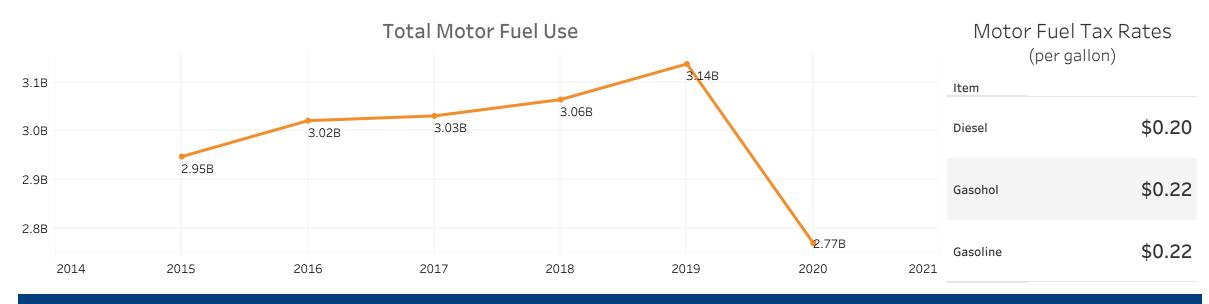
*(There are very few unknown fatalities, so they may not appear on the bar chart because of the y-axis scale)

(thousands)

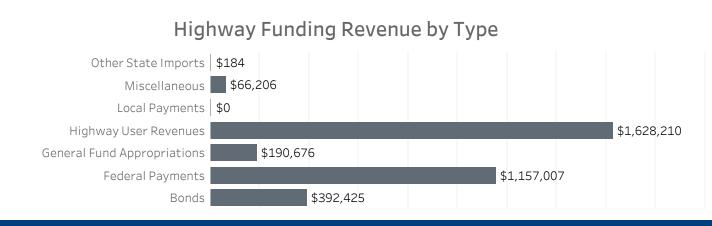


Motor Fuel Use





Highway Funding Revenue (thousands)

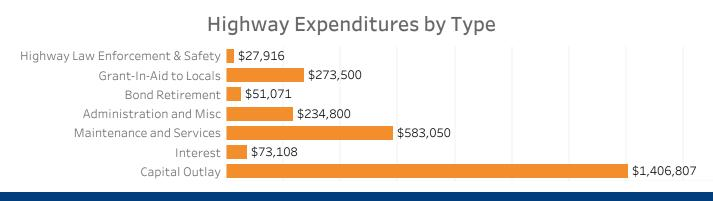


Total Highway Funding Revenue



Highway Funding Expenditures

(thousands)



Total Highway Expenditures

