Standard Litle Page - Report on State Project										
Report No.	Report Date	No. Pages	Type Report:	Project No.						
1	1	C	Final	77862						
VTRC 06-CR4	June 2006	11	Period Covered:	Contract No.						
			July 2005 – June 2006							
Title:		Key Words:								
Development of	Bilateral Data Trans	Geotechnical database, file upload,								
Transportation's	Geotechnical Datab	BDT, GDBMS, Internet-based.								
Authors:										
Jaewan Yoon, Pl	n.D.									
Performing Orga	nization Name and	Address:								
	rtation Research Co	ouncil								
530 Edgemont R										
Charlottesville, V										
Sponsoring Agencies' Name and Address										
	nent of Transportation	on								
1401 E. Broad St										
Richmond, VA 2										
Supplementary Notes										
Abstract										

An Internet-based, spatiotemporal Geotechnical Database Management System (GDBMS) Framework was designed, developed, and implemented at the Virginia Department of Transportation (VDOT) in 2002 to retrieve, manage, archive, and analyze geotechnical data using a distributed Geographical Information System methodology.

As the use rate of the GDBMS Framework grew, VDOT engineers recognized that additional engineering analysis and design functionalities could be incorporated. In response, five geotechnical engineering applications (DRIVEN, RSS, LPILE Plus, SHAFT, and GALENA) that are used to calculate slope stability, pile, and shaft capacity were identified. An Analysis and Design Module (ADM) for these five applications was developed and implemented in 2004.

In 2005, additional automated file upload capability (Bilateral Data Transferability, BDT) was developed and implemented to allow VDOT engineers and geologists to upload completed geotechnical data files, with a pre-screening and QA/QC check prior to the final posting on the GDBMS server. This BDT module was implemented based on the latest gINT geotechnical data template and library used at VDOT. In addition, a new functionality to export dynamically generated fence diagrams into MicroStation in a DXF format was developed and implemented in GDBMS.

### FINAL CONTRACT REPORT

### DEVELOPMENT OF BILATERAL DATA TRANSFERABILITY IN THE VIRGINIA DEPARTMENT OF TRANSPORTATION'S GEOTECHNICAL DATABASE MANAGEMENT SYSTEM FRAMEWORK

Jaewan Yoon, Ph.D. Associate Professor Department of Civil and Environmental Engineering Batten College of Engineering and Technology Old Dominion University

Project Manager Edward J. Hoppe, Ph.D., P.E., Virginia Transportation Research Council

Contract Research Sponsored by the Virginia Transportation Research Council

Virginia Transportation Research Council (A partnership of the Virginia Department of Transportation and the University of Virginia since 1948)

Charlottesville, Virginia

June 2006 VTRC 06-CR4

## NOTICE

The project that is the subject of this report was done under contract for the Virginia Department of Transportation, Virginia Transportation Research Council. The contents of this report reflect the views of the authors, who are responsible for the facts and the accuracy of the data presented herein. The contents do not necessarily reflect the official views or policies of the Virginia Department of Transportation, the Commonwealth Transportation Board, or the Federal Highway Administration. This report does not constitute a standard, specification, or regulation.

Each contract report is peer reviewed and accepted for publication by Research Council staff with expertise in related technical areas. Final editing and proofreading of the report are performed by the contractor.

Copyright 2006 by the Commonwealth of Virginia.

#### ABSTRACT

An Internet-based, spatiotemporal Geotechnical Database Management System (GDBMS) Framework was designed, developed, and implemented at the Virginia Department of Transportation (VDOT) in 2002 to retrieve, manage, archive, and analyze geotechnical data using a distributed Geographical Information System methodology.

As the use rate of the GDBMS Framework grew, VDOT engineers recognized that additional engineering analysis and design functionalities could be incorporated. In response, five geotechnical engineering applications (DRIVEN, RSS, LPILE Plus, SHAFT, and GALENA) that are used to calculate slope stability, pile, and shaft capacity were identified. An Analysis and Design Module (ADM) for these five applications was developed and implemented in 2004.

In 2005, additional automated file upload capability (Bilateral Data Transferability, BDT) was developed and implemented to allow VDOT engineers and geologists to upload completed geotechnical data files, with a pre-screening and QA/QC check prior to the final posting on the GDBMS server. This BDT module was implemented based on the latest gINT geotechnical data template and library used at VDOT. In addition, a new functionality to export dynamically generated fence diagrams into MicroStation in a DXF format was developed and implemented in GDBMS.

#### FINAL CONTRACT REPORT

### DEVELOPMENT OF BILATERAL DATA TRANSFERABILITY IN THE VIRGINIA DEPARTMENT OF TRANSPORTATION'S GEOTECHNICAL DATABASE MANAGEMENT SYSTEM FRAMEWORK

Jaewan Yoon, Ph.D. Associate Professor Department of Civil and Environmental Engineering Batten College of Engineering and Technology Old Dominion University

#### **INTRODUCTION**

In 2001, the Geotechnical Research Advisory Committee (GRAC) of the Virginia Transportation Research Council (VTRC) identified a need to implement an Internet-based, spatiotemporal Geotechnical Database Management System (GDBMS) Framework using a distributed Geographical Information System (GIS) methodology for data management, archiving, retrieval, and analysis. Subsequently, a feasibility study was conducted by Ishibashi and Yoon to identify a number of GDBMS implementation alternatives.<sup>1</sup> The GIS-based approach was recommended as the most viable implementation model in terms of ease of use, cost-effectiveness, flexibility, and future expandability.

After the initial feasibility study, a demonstration pilot of the GDBMS Framework implementation was carried out for the Third Hampton Roads Crossing Project (HR3X). The main goal of the HR3X pilot study was to design, develop, and implement a practical Internetbased GDBMS Framework for accessing and utilizing geotechnical data. In 2003, the GDBMS Framework was further developed and scaled up to facilitate a statewide model, and subsequently the Woodrow Wilson Bridge and Route 1 Interchange site was added as a second project module.<sup>2</sup> Implemented statewide, the Internet-accessible, GIS-based GDBMS Framework has been actively used and recognized by VDOT engineers as an effective and efficient tool to manage geotechnical data.

Initial conceptualization of the GDBMS Framework was to facilitate geotechnical data archival, access, and retrieval. As the rate of utilization of the GDBMS Framework grew, VDOT engineers recognized that additional analysis and design functionalities could be incorporated. In response, five geotechnical engineering software applications (DRIVEN, RSS, LPILE Plus, SHAFT and GALENA) that are frequently used to calculate slope stability, shaft, and pile capacity were identified. Analysis and Design Module (ADM) functionality for these five applications was designed, developed, and implemented to the GDBMS Framework in 2004.<sup>3</sup>

ADM was designed to automatically extract, filter, translate, and generate input data sets inside the GDBMS Framework when a borehole site is selected. Thus, ADM allows VDOT engineers to perform specific analysis and design calculations by automatically generating input

data sets. In addition to the ADM module development, a powerful data search algorithm, *GDBMS Borehole Search Rabbit*, was implemented. This new search algorithm provides hierarchical and partial search capabilities based on GDBMS site module, VDOT project number, source-level gINT project file, and borehole designation. Once a borehole data search is completed, VDOT engineers can directly access particular site data in various formats, such as the original legacy data format, translated standard data format, gINT and Excel files of translated standard data format, and borehole data log and laboratory results.

In 2005, additional automated file upload capability (Bilateral Data Transferability, BDT) functionality was developed and implemented to allow VDOT geologists to upload completed geotechnical gINT data files to the GDBMS server, with a pre-screening and QA/QC validity check prior to the final posting. This BDT module was implemented based on the latest geotechnical gINT data template and library used by VDOT. In addition, new functionality to export dynamically generated fence diagrams into MicroStation in a DXF format was developed and implemented.

## **PURPOSE AND SCOPE**

The purpose of this project was to develop and implement an automated upload capability in the existing GDBMS Framework. In addition to designing the required mechanism of uploading geotechnical data files, special attention was given to providing several layers of data verification and final data certification as a means of QA/QC when the data were uploaded by an engineer or a geologist in a VDOT district office.

Three key implementation issues were targeted during this project.

- (1) development of an automated upload capability (BDT) for gINT project files, with a pre-screening and QA/QC check prior to the final posting to the statewide GDBMS Framework
- (2) development and update of the GDBMS Framework with the mainstream gINT library that VDOT geologists and consultants are currently using
- (3) development of functionality to export a dynamically generated fence diagram into MicroStation in a DXF format.

### **METHODS**

VDOT GDBMS Framework source codes were revised and updated to add the Bilateral Data Transferability Module based on an adaptive translative engine for the VDOT gINT data template and library. Separate source codes were developed and implemented to facilitate translation and creation of a dynamically generated fence diagram into MicroStation in a DXF format.

The key conceptualization of the BDT Module was to provide VDOT engineers and geologists a fully functional, user-friendly, rugged, flexible yet expandable data upload tool. In addition to designing the required mechanism of uploading geotechnical data files, special attention was given to providing several layers of data verification and final data certification as a means of QA/QC when the data were uploaded by an engineer or a geologist in a VDOT district office.

The quality and value of any data are solely judged by their correctness and accuracy. It is equally true that once any incorrect and inaccurate data are introduced to a database management system, the data quality and accuracy on the whole will suffer greatly. It will also be extremely difficult to remove the data.

The initial screening and verification of data in the form of QA/QC is a critical issue when any kind of user data upload functionality is provided to a system. The BDT implementation carried out in this study addressed critical QA/QC issues during the upload process. Components of the BDT QA/QC fully use the adaptive translative filter implementation in the GDBMS Framework. The schematic flowchart of BDT processes is shown in Figure 1.

### RESULTS

The Internet-based, spatiotemporal Geotechnical Database with the BDT Module can be accessed at <u>http://matrix2/website/index.html</u> inside VDOT. The entire database is mirrored for outside access at <u>http://gis.virginiadot.org/</u> (GDBMS Framework). For security reasons, BDT functionality is available only on the internal VDOT network.

Key components of the BDT implementation in the GDBMS Framework environment are shown in Figures 2 through 5.

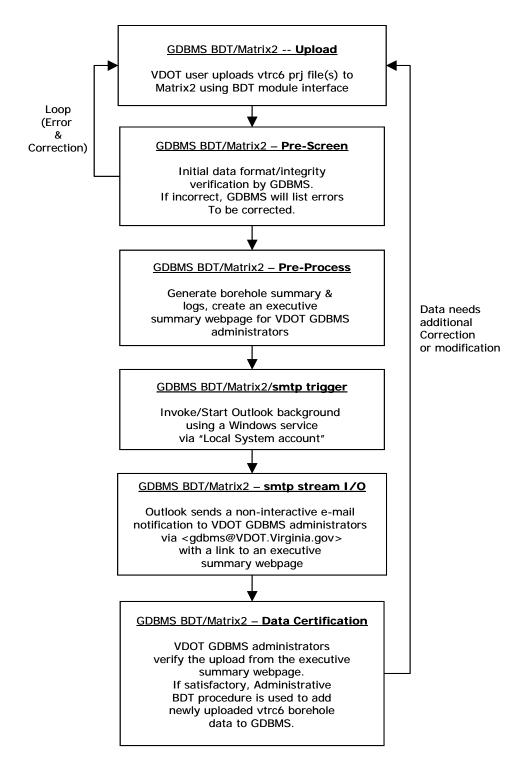


Figure 1. Schematic Flowchart of Bilateral Data Transferability in GDBMS Framework

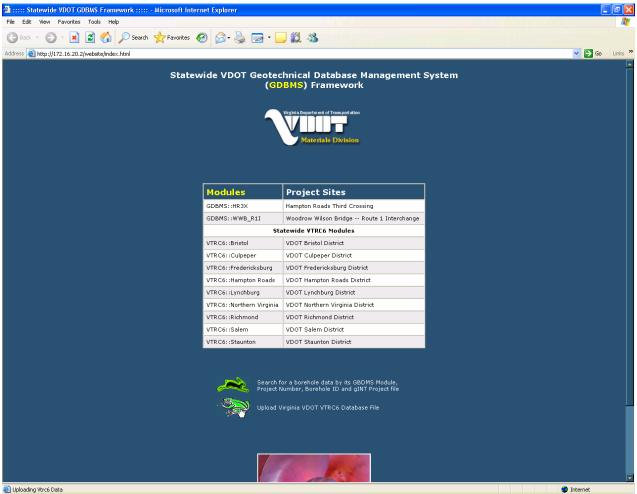


Figure 2. Bilateral Data Transferability Upload Links

	.2 - ::::: Uploading VA VT elow information: Ab. Song Bristol	l	a Department	of Transportation			
Your Email: VDOT District: gINT Templates (.gdt): The File: Upload	abc@abcd.com Bristol 💌 vtrc2.gdt 💌 Close	Browse	Look in My Recent Documents Desktop My Documents My Computer	php-5.1.3-in php-5.1.3-W vtrc2_for_m WS_FTP.LOG	ab10182002.glb.new.glb staller.exe myal.gp) 5 k	<b>.</b> ← E C	*
			My Network Places	File name: Files of type:	vtrc2_for_manual.gpj All Files (*.*)		Open Cancel
Done		🔮 Internet	ri Stauntu	n District			
		Search Project	i for a borehole d Number, Boreho Virginia VDOT V	le ID and gINT	Project file		

Figure 3. Upload File Selection Dialog Screen

2 VDOT GDBMS Uploading File Verification - Microsoft Internet Explorer								
File Edit View Favorites Wols Help								
G Back - 🕞 - 💌 🖻 🏠 🔎 Search 🧙 Favorites 🤣 😥 - 🖕 🔂 🦓								
Address 🕘 http://172.16.20.2/website/gdbms/vtrc6_stand/odu_vtrc6_uploading.php 💽 🖸	io Links »							
Upload Confirmation. vtrc6_Bristol Your borehole data file, vtrc2 for manual.gpj based on vtrc6 vtrc2 template of VTRC6 library, was uploaded to VDOT GDBMS on 2006-Ma	v-							
09##11:50:15								
GDBMS BDT upload module is checking through and validate the integrating and correctness of your borehole data file vtrc2_for_manual.gpj								
****								
Preliminary data integriting and correctness was finished for <u>vtrc2 for manual.gpj</u> .								
An Email notice was sent to the GDBMS Data Administrator for final data verification of your uploaded borehole data file.								
Thank you very much for using GDBMS BDT!								
If you have any further question on this, please contact Dr. Ed. Hoppe (email: Edward.Hoppe@VDOT.Virginia.gov)								

Figure 4. Example Confirmation Screen Following a Successful Data Validity Check

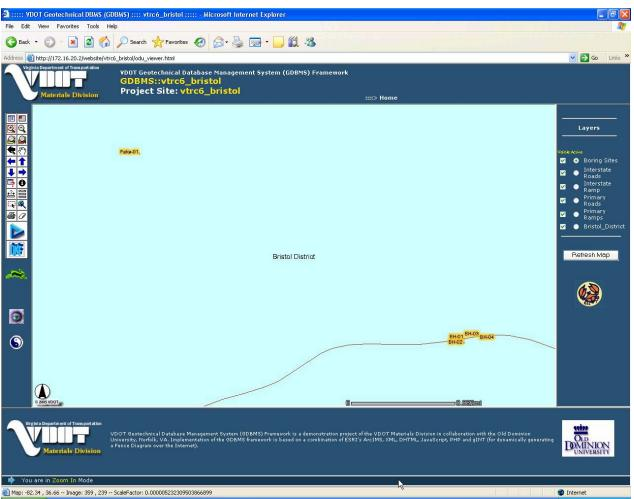


Figure 5. Plan View of New Borehole Locations

# CONCLUSIONS

- An automated file upload capability with QA/QC data verification was developed and implemented in the VDOT Geotechnical Database. Compared to a previously used procedure of manual data entry by IT personnel, this BDT implementation provides VDOT engineers and geologists with an effective tool to manage the geotechnical data.
- New functionality to transfer dynamically generated borehole fence diagrams to MicroStation for further processing was developed and implemented.

# RECOMMENDATION

1. *VDOT's Materials Division should use the BDT functionality for all new geotechnical data postings to the GDBMS Framework.* 

#### **BENEFITS AND COSTS ASSESSMENT**

The BDT implementation will result in more efficient and streamlined geotechnical data management at VDOT. Manual tasks, previously delegated to the IT support personnel, have now been automated. It is estimated that 2 hours of labor will be saved per each new borehole data element that needs to be verified, added, and incorporated in the GDBMS Framework. A typical construction project includes approximately 10 boreholes.

### ACKNOWLEDGMENTS

This project was funded and managed by the Virginia Transportation Research Council and the Virginia Department of Transportation. Invaluable comments and constructive suggestions from Mr. Derek Whitehouse of VDOT's Materials Division and Dr. Edward Hoppe of VTRC are acknowledged.

#### REFERENCES

- Ishibashi, I., and Yoon, J. (2003). Feasibility Study of VDOT's Geotechnical Database Management System. Project No. 532051. Old Dominion University Research Foundation, Norfolk.
- Yoon, J. (2004). Procedures for Implementing VDOT Statewide Geotechnical Database Management System (GDBMS) Framework. Project No. 534671. Old Dominion University Research Foundation, Norfolk
- 3. Yoon, J. (2005). *Development of Geotechnical Analysis and Design Modules for the Virginia Department of Transportation Geotechnical Database*. VTRC 05-CR23. Virginia Transportation Research Council, Charlottesville.