Highway Statistics Series

State Statistical Abstracts

Wisconsin

2017



2017

Population

5,795,483

1.8% of national



Land Area (sq. miles)

54,158

1.5% of national



65,324

2.0% of national



115,547

2.8% of national

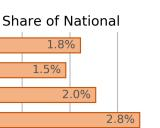


2.7% of national









1.6%

Vehicle Registrations 5,596,635

2.1% of national

Public Road Length

Public Lane Miles

Population

Land Area

VMT

0.0%

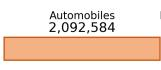
0.8%



2.4%

Trucks

3,163,814







Population 2015 2014 2016

6.5 M 6.0 M 5.8 M 5.5 M

VMT

2013

5.0 M

4.8 M

72.0 B -65.3 B 64.0 B 56.0 B

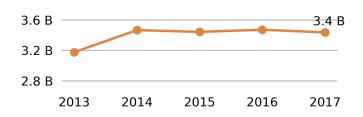
Driver Licenses

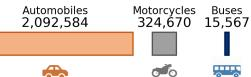
4.4 M 4.2 M 4.0 M 3.6 M

Vehicle Registrations

5.6 M 5.5 M -5.0 M -

Motor Fuel Use (Gallons)

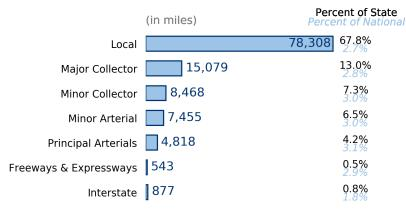


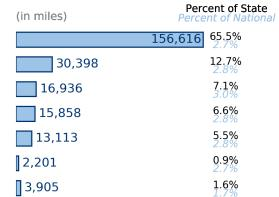


State Statistical Abstracts 2017

Public Road Length

Public Road Lane Miles





Share of Road Miles and Vehicle Miles Traveled

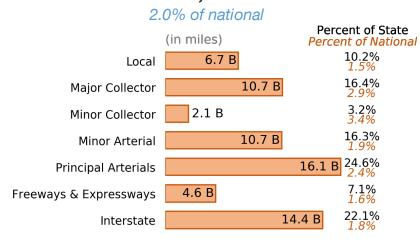
Road Length **VMT** (miles) (millions) 115,547 65,324 67.8% Local 10.2% Major Collector 13.0% 16.4% Minor Collector 7.3% • 3.2% • Minor Arterial 6.5% • 16.3% **Principal Arterials** 4.2% • 24.6% Freeways & Expressways 0.5% · 7.1% 22.1% Interstate 0.8% ·

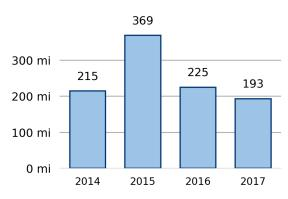
Public Road Length 115.547 miles

79%	21%
Rural	Urban
Vehicle Miles Traveled 65,323,709,269 miles	
65,323,709	,269 miles
65,323,709 51%	49%
,,	,
51%	49%

Vehicle Miles Traveled (Millions) 65,324

New Lane Miles Added Annually

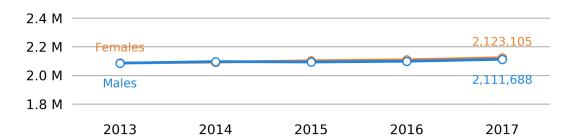


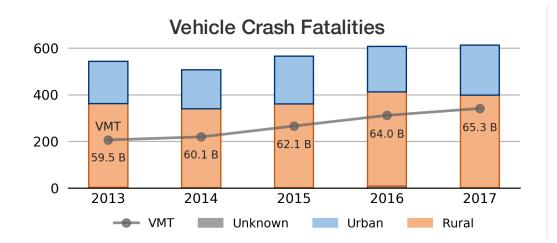


Wisconsin Page 2 of 3

State Statistical Abstracts 2017







Motor Fuel Use
3,435,726
(thousand gallons)

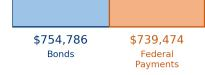
State Tax Rate
(per gallon)

Gasoline \$0.309

Diesel \$0.309

Highway Funding Revenue \$3,316,061

(thousands)









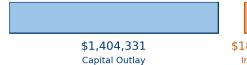
and Other





Highway Funding Expenditures \$3,071,493

(thousands)







and Services



and Misc.



Retirement



to Locals



Wisconsin Page 3 of 3