Highway Statistics Series

State Statistical Abstracts

Michigan

2017



Population

9,962,311

3.1% of national



Land Area

(sq. miles)

56,539

1.6% of national



Vehicle Miles Traveled (millions)

101,757

3.2% of national



Public Road Length

(miles)

122,036

2.9% of national



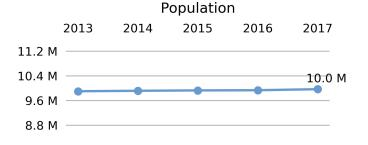
Public Road Lane Miles

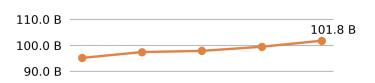
256,207

2.9% of national



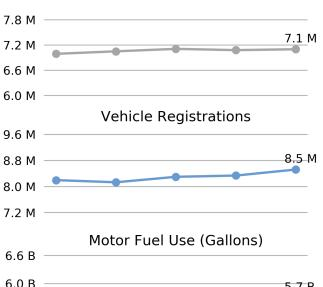
Population Land Area VMT Public Road Length Public Lane Miles 0.0% 1.0% 2.0% 3.1% 2.9% 3.2% 3.2% 3.2% 3.2% 3.2% 3.2%

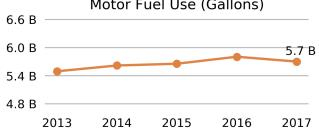




VMT

Driver Licenses





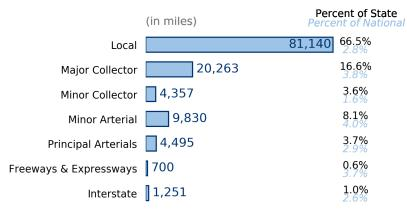
Vehicle Registrations **8,518,097** 3.1% of national

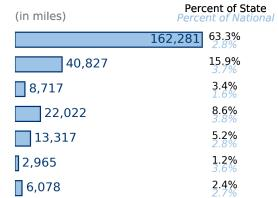


State Statistical Abstracts 2017

Public Road Length

Public Road Lane Miles





Share of Road Miles and Vehicle Miles Traveled

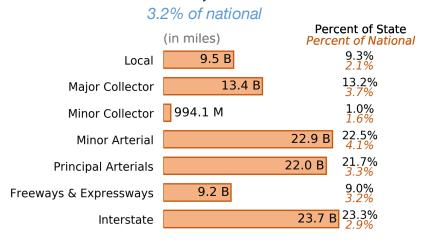
Road Length **VMT** (miles) (millions) 122,036 101,757 66.5% Local 9.3% Major Collector 16.6% 13.2% **Minor Collector** 3.6% • 1.0% • Minor Arterial 8.1% 22.5% **Principal Arterials** 3.7% • 21.7% Freeways & Expressways 0.6% · 9.0% 23.3% Interstate 1.0% •

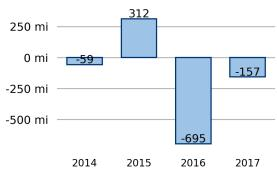
Public Road Length 122,036 miles

69%		31%
Rural		Urban
Vehicle Miles Traveled 101,757,198,695 miles		
30%		70%
Rural		Urban

Vehicle Miles Traveled (Millions) 101,757

New Lane Miles Added Annually

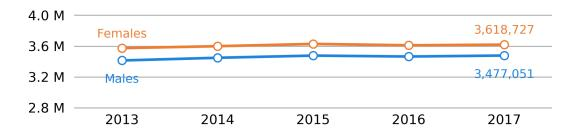


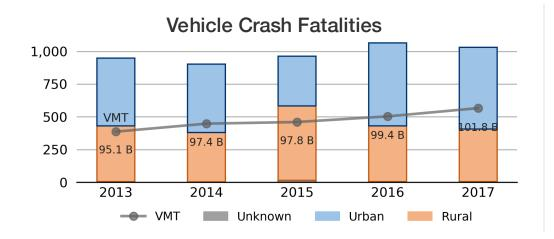


Michigan Page 2 of 3

State Statistical Abstracts 2017







Motor Fuel Use 5,698,474 (thousand gallons) State Tax Rate (per gallon) Gasoline \$0.263 Diesel \$0.263

Highway Funding Revenue \$3,729,924

\$0 \$934,704 \$268,977 \$2,351,442 \$3
Bonds Federal General Fund Highway User Revenues Gov



Highway Funding Expenditures \$3,658,624



Michigan Page 3 of 3