State Statistical Abstracts

Rhode Island



Population **1,056,298**

0.3% of national



Land Area (sq. miles)

1,034

0.0% of national



Vehicle Miles Traveled (millions)

7,833







6,045



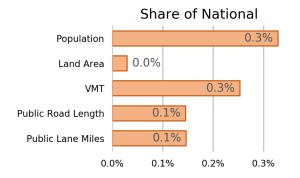


Public Road Lane Miles

12,786

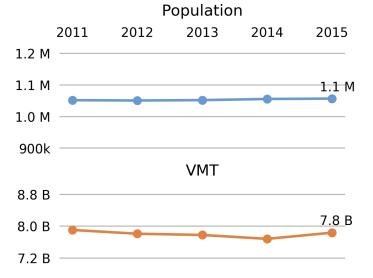




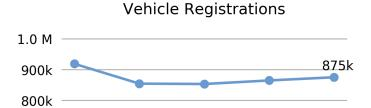


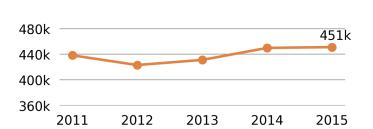


0.3% of national

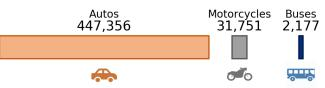








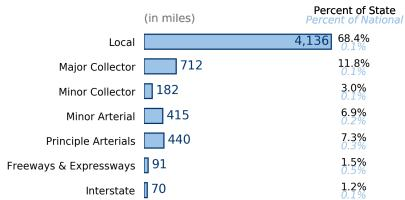
Motor Fuel Use (Gallons)

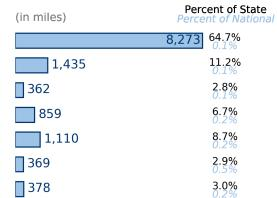


State Statistical Abstracts 2015

Public Road Length

Public Road Lane Miles





Share of Road Miles and Vehicle Miles Traveled

Road Length **VMT** (miles) (millions) 6,045 7,833 68.4% Local 5.2% **Major Collector** 11.8% 9.7% Minor Collector 3.0% • 0.6% . Minor Arterial 6.9% • 14.6% 26.4% **Principle Arterials** 7.3% • 16.0% Freeways & Expressways 1.5% • 27.6% Interstate 1.2% •

Public Road Length **6,045 miles**

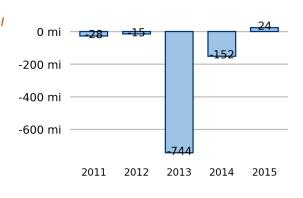
22%	78%
Rural	Urban
	icle Miles Traveled 3,000,000 miles
7,03	5,000,000 iiiies
11%	89%
_	-
11%	89%

Vehicle Miles Traveled (Millions) 7,833

0.3% of national



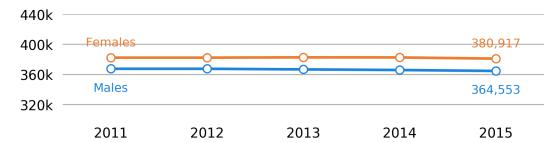
New Lane Miles Added Annually

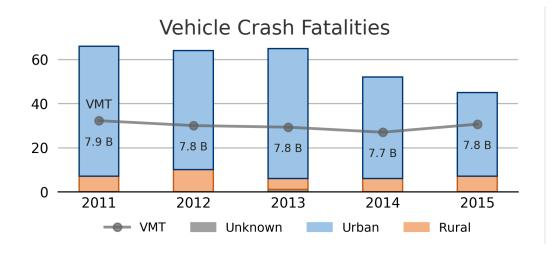


Rhode Island Page 2 of 3

State Statistical Abstracts 2015



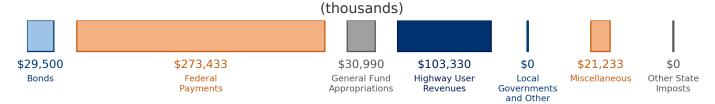




Motor Fuel Use
450,907
(gallons)

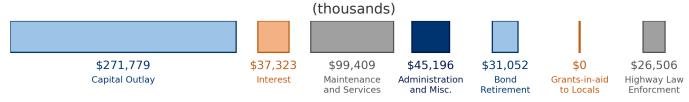
State Tax Rate
(per gallon)
Gasoline \$0.33
Diesel \$0.33

Highway Funding Revenue \$458,486



Highway Funding Expenditures

\$511,265



Rhode Island Page 3 of 3