State Statistical Abstracts

Pennsylvania 2015

2011

2012



2015

Population

12,802,503

4.0% of national

Land Area (sq. miles)

44.743

1.3% of national



100,945

3.3% of national



120,091

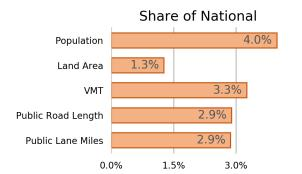
2.9% of national



250,427

2.9% of national





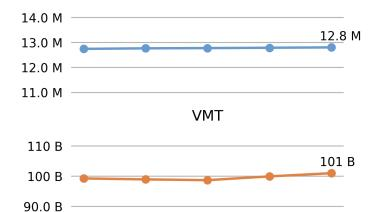
Vehicle

Registrations **10.598,694**

4.0% of national







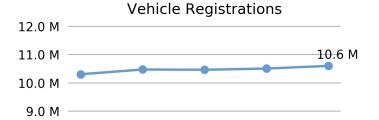
Population

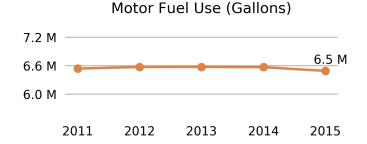
2013

2014

Driver Licenses







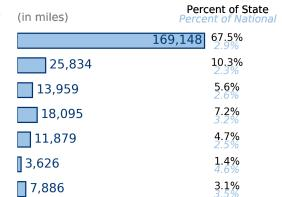
State Statistical Abstracts 2015

1.6%

Public Road Length

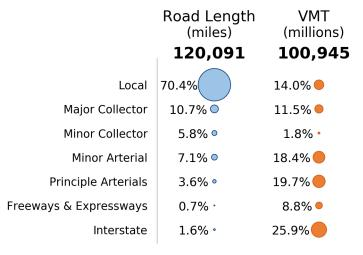
Percent of State (in miles) 70.4% 84,574 Local 10.7% 12,850 Major Collector 5.8% 6,980 Minor Collector 8,560 7.1% Minor Arterial Principle Arterials 4,375 3.6% Freeways & Expressways | 884 0.7%

Public Road Lane Miles

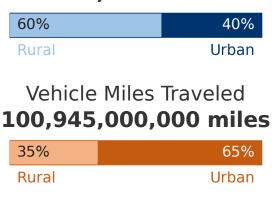


Share of Road Miles and Vehicle Miles Traveled

Interstate 1,868

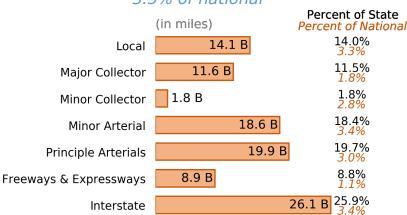


Public Road Length 120,091 miles

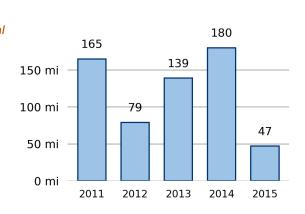


Vehicle Miles Traveled (Millions) **100,945**

3.3% of national



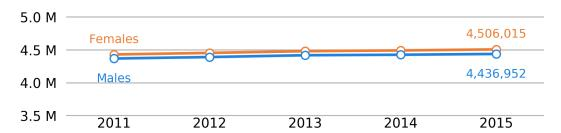
New Lane Miles Added Annually

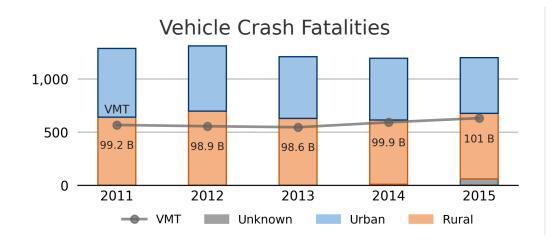


Pennsylvania Page 2 of 3

State Statistical Abstracts 2015








Motor Fuel Use
6,488,264
(gallons)

State Tax Rate
(per gallon)
Gasoline \$0.50
Diesel \$0.64

Highway Funding Revenue \$8,689,654

(thousands)





Appropriations





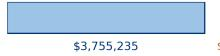




Highway Funding Expenditures

\$8,591,884

(thousands)















\$3,733,233 Capital Outlay

\$520,690 Interest

Maintenance and Services

\$607,104
Administration and Misc.

Bond Retirement

\$346,325 Grants-in-aid to Locals

\$834,662 Highway Law Enforcment

Pennsylvania Page 3 of 3