

# SAIFETTY COMPASS

#### HIGHWAY SAFETY SOLUTIONS FOR SAVING LIVES

A Publication of the Federal Highway Administration Safety Program

Mar/Apr/May 2008 :: Volume 2 Issue 2

#### In This Issue

- MoDOT Reaches Fatality Reduction Goal
- Featuring: National Roadway
  Safety Award Winners
- → Spotlight: Arizona RSA Program, 
  Montana DUI Paddy Wagon
- Latest Research Insight: Center of Excellence Mini-Workshop
- + International
- + Policy/Legislation/Guidance
- + Resouces, Tools, Technology
- + Events/Meeting Calendar

#### Missouri Reaches Fatality Reduction Goal - One Year Early

- Roadway Safety Coalition Working Together to Save Lives

By Melissa Black and Sandra Hentges, MoDOT

Safety advocates from around the State have formed the Missouri Coalition for Roadway Safety – and their efforts are having amazing results.

For the second year in a row, more precious lives were saved from Missouri traffic crashes than in previous years. This latest decrease rang in 2008



MoDOT's Surface Improvement awareness billboard

with fatalities down by 11 percent from 2007, allowing the Missouri Coalition for Roadway Safety to reach a monumental goal one year early.

Fatalities from traffic crashes in Missouri dropped dramatically from 1,257 in 2005, to 1,096 in 2006 (the largest drop in traffic-related fatalities in 2006 of any State in the nation), and finally to 977 in 2007. Although the 2007 number will rise as additional reports come in, it is expected to stay under 1,000. Missouri traffic fatalities haven't been that low since 1993, when the fatality total for 1993 was 949. This is almost a 24 percent reduction in the last two years.

"If the number stays under 1,000 we will meet the goal set by the Missouri Coalition for Roadway Safety back in 2004 -- and meet it one year early," said Colonel James F. Keathley, superintendent of the Missouri State Highway Patrol. "We'd ultimately like that number to be zero, but we have to start somewhere and getting that number down to under 1,000 is a tremendous accomplishment."

#### Message From The FHWA Associate Administrator for Safety

Welcome to this quarter's edition of the *Safety Compass*. We have once again compiled an issue packed with useful information on tools and success stories to help the safety community build effective highway safety programs. I continue to encourage all of you to submit information on your success stories and experiences, to help all of us improve our safety programs and reduce crashes and fatalities.

Our feature story this issue recognizes the success experienced by Missouri in that State's efforts to reduce highway fatalities. As you know, making significant improvements in highway safety is no easy task. But Missouri's approach - which combines setting an aggressive goal, leadership commitment, and implementation of a comprehensive set of safety improvements and countermeasures – resulted in the achievement of their fatality reduction goal a full year ahead of a schedule that some said couldn't be met. Missouri's approach can be used successfully in other States and localities. I encourage you to read about this impressive success story and think about how to achieve similar success wherever you work.

This issue also includes stories on work zone safety, consideration of safety in the planning process, cable median barrier, road safety audits, and reducing alcohol involved fatalities, in addition to our regular features. As always, please share the *Safety Compass* with others in your organization and let us know if you have any

suggestions for improving its content and format. Likewise, if you have thoughts about actions the FHWA Office of Safety can take to support your efforts to improve highway safety, please share those as well.



Jeffrey Lindley FHWA Associate Administrator for Safety

(continued on page 2)

#### Missouri Reaches Fatality Reduction Goal - One Year Early

- Roadway Safety Coalition Working Together to Save Lives (continued from page 1)

Top Story

The Missouri Coalition of Roadway Safety is a large group of safety advocates who banded together in 2004 to create Missouri's Blueprint for Safer Roadways to attack the problem of traffic crashes and deaths. (For a list of coalition partners, visit: <a href="www.saveMolives.com">www.saveMolives.com</a>). Within the Blueprint, Missouri's fatality reduction goal was set at "1,000 or

fewer fatalities by 2008."

"We are thrilled to know our work is saving lives," said Pete Rahn, Missouri Department of Transportation (MoDOT) director. "Engineering improvements along with the combination of law enforcement, educational efforts and emergency medical services have been proven to reduce fatalities. Strong partnerships made these improvements possible."

Besides increased enforcement and education, part of the reduction is attributed to MoDOT's engineering advances such as:

- The installation of median guard cable on the interstates,
- The installation of rumble stripes,
- Smoother pavement,
- Better and brighter signing, and
- Striping and reflective markings to help keep drivers on the road.

"We will continue to look for innovative ways to make our roads safer and to spread safety messages," Rahn said.

Over the last four years, Interstate 70 cable installation reduced crossmedian fatalities from 24 to two. Statewide, these fatalities were reduced by nearly half. Missouri currently has nearly 500 miles





MoDOT's statewide installation of median guard cable on the interstates

of median guard cable installed. MoDOT is studying the State's entire four-lane divided highway system to determine additional locations where guard cable would be effective in reducing fatalities. "We are very pleased with Missouri's decrease in fatal traffic crashes, and we are committed to working with our traffic safety partners to further reduce the number of traffic deaths in our state," Keathley said.

The patrol and other local law enforcement agencies used innovative enforcement efforts and safety programs to help reduce the number and severity of traffic crashes in Missouri last year. The coalition continues to work toward the passage of a primary seat belt law in Missouri, which would save an additional 90 lives each year.

The coalition is made up of Federal, State and local officials. In 2004, the group created Missouri's Blueprint for Safer Roadways, which outlines eight essential strategies to reduce fatal and serious injuries from traffic crashes.

"Our Work is Saving Lives"
- Pete Rahn, MoDOT Director

For more information about the coalition, Missouri's Blueprint for Safer Highways, or how to Arrive Alive, visit <a href="https://www.saveMOlives.com">www.saveMOlives.com</a>.

For more information about Missouri's traffic safety efforts, please contact: John Miller, MoDOT traffic safety engineer at (573) 751-5678, or Leanna Depue, MoDOT's director of Highway Safety at (573) 751-0599. You can also contact: Don Neumann, FHWA, at (573) 638-2607. +



Sgt D J Hedrick conducting speed enforcement using the Speed Laser





### NATIONAL ROADWAY SAFETY AWARD WINNER South Carolina DOT - Operational Improvements

#### Let 'Em Work, Let 'Em Live! Obey the Law

In 1999, the South Carolina Department of Transportation (SC DOT) ambitiously contracted to complete 27 years of highway construction in a seven-year period, quadrupling construction with an anticipated resulting increase in work zone crashes, injuries and fatalities. Statistically, the impact of the accelerated construction schedule realized a 30 % increase in work zone crashes between 2001 and 2002. Injuries increased by 23.7%, clearly demonstrating a need for a focused, ongoing approach to reducing work zone incidents.

In response, SC DOT implemented an extensive Work Zone Safety program from 2002 through 2005 that included statewide public information and education campaigns, retreats, teleconferences, a statewide tour of the National Work Zone Memorial, worker training, presentations and an aggressive High Visibility Enforcement Program.

SC DOT partnered with FHWA, the State's Department of Public Safety, local law enforcement agencies, highway contractors, and other governmental organizations using Federal funding to implement massive informational campaigns conveying a zero tolerance message for speeding in work zones. Extensive training was also provided for highway workers to improve consistency in work zone operations. While the goal was to reduce work zone crashes and fatalities by a minimum of 7%, the program far exceeded expectations, with reductions in crashes dropping 39.2% over one control period, injuries reduced by 44.1% and fatalities reduced by 50%.

For more information, contact: Terecia Wilson South Carolina Department of Transportation Safety Office Telephone: 803-737-1161 Email: wilsontw@scdot.org +

#### **Safety Compass Newsletter**

A publication of the Department of Transportation, Federal Highway Administration The Safety Compass newsletter is published for internet distribution quarterly by the:

FHWA Office of Safety 1200 New Jersey Avenue SE, Room E71 Washington, DC 20590

The Safety Compass can also be viewed at: <a href="http://safety.fhwa.dot.gov">http://safety.fhwa.dot.gov</a>

Managing and Editor-in Chief Timothy Barkley timothy.barkley@dot.gov

> Editors Lincoln Cobb lincoln.cobb@dot.gov

Judith Johnson judith.johnson@dot.gov

Your comments and highway safety related articles are welcomed. This newsletter is intended to be a source to increase highway safety awareness, information and provide resources to help save lives. You are encouraged to submit highway safety articles that might be of value to the highway safety community. Send your comments, questions and articles for review (electronically) to: timothy.barkley@dot.gov.

Please review guidelines for article submittals.

If you would like to be included on the distribution list to receive your <u>free</u> issues, please send your email address to: timothy.barkley@dot.gov.



Safe Roads for a Safer Future
Investment in roadway safety saves lives





## NATIONAL ROADWAY SAFETY AWARD WINNER Ohio DOT - Program Planning, Development & Evaluation

#### Integration of Roadway Safety into Metropolitan Planning Organization Process

In 2005, the Ohio Department of Transportation (ODOT) began to integrate safety data and needs into the Metropolitan Planning Organization (MPO) planning process. The agency has now conducted safety workshops with all of Ohio's 17 MPOs and is working with local representatives to develop annual safety work plans based on crash analysis and public input.

This program is significant since roughly 57 percent of fatal crashes and 45 percent of incapacitating injuries occur within Ohio's cities each year.

To date, five MPOs have developed work plans and have received

funding assistance to make improvements on local roads using the 4Es: engineering, education, enforcement and emergency medical services. The remaining MPOs have plans in the development process. The final work plans become part of the MPO planning process and are reviewed annually to evaluate the effectiveness of improvements in reducing crashes and to determine if new locations should be considered for review and improvement.

For more information, contact: Michelle May Ohio Department of Transportation Telephone: 614-644-8309

Email: michelle.may@dot.state.oh.us +



ODOT has conducted safety workshops with all of Ohio's 17 MPOs



### NATIONAL ROADWAY SAFETY AWARD WINNER Missouri DOT - Infrastructure Improvements

#### **System-Wide Installation of Median Cable Barrier**

Through an analysis of the State's crash data, Missouri Department of Transportation recognized an emerging problem of severe crossmedian crashes on its most heavily traveled roadways. To address this safety concern, Missouri began an effort to install median cable barriers system-wide on its major interstates. The key to the success of this system-wide improvement was the installation of low-cost safety devices across the entire system even at locations without a history of severe crashes.

System-wide cable barriers have virtually eliminated cross-median fatalities



Cable barrier has performed successfully in Missouri, catching over 95% of vehicles entering the median. Most importantly, it is saving lives. As an example, Interstate 70 suffered 24 crossmedian fatalities in 2002. The installation of system-wide cable barrier since then has virtually eliminated this crash type, as



only two cross-median fatalities occurred in 2006, a decrease directly attributable to the State's system-wide approach to this safety problem.

For more information, contact:
Brian Chandler, P.E., PTOE
Missouri Department of Transportation

Telephone: 573-751-5678

Email: <u>brian.chandler@modot.mo.gov</u> +

### spotlight **G**

#### Taking the Lead with a Statewide RSA Program

- Arizona's Road Safety Assessment (RSA) Process

By Mike Blankenship, ADOT, Karen King and Karla Petty, FHWA

**TX** Jith Arizona's many road owners, the building of partnerships and agencies working together to address roadway safety is an essential component to reducing fatalities and serious injuries. The Road Safety Assessment (RSA) is a safety tool that Arizona identifies as useful, and RSAs are identified as an implementation strategy in the Arizona Strategic Highway Safety Plan (SHSP). The statewide RSA Program was initiated and a RSA Program Manager hired. The RSA Program is housed within the Arizona Department of Transportation's (ADOT) Highway Enhancements for Safety (HES) Section, and it is a resource available not only to ADOT but also to all local, county, tribal, and federal agencies in the State to help improve traffic safety for all road users. Much progress has been made since the inception of the Arizona RSA Program.



The Arizona RSA process closely follows the FHWA RSA guidelines. The RSA is initiated by a request from a road owner through the submission of a one-page application describing the location to be considered for an RSA. The RSA is usually conducted within two to three months after receiving the application. Team members are identified and recruited by the RSA Program Manager. The team typically consists of four to six members from various agencies and disciplines. The RSA team spends two full days on site conducting day and night field reviews, analyzing data, identifying safety issues and developing recommendations.



This is followed by a presentation, team recommendations, and a written report of the RSA submitted to the road owner agency.

One month after receipt of the report, the road owner agency submits a response letter to the RSA Manager describing what action will be taken to address the RSA findings.

#### **Arizona RSA Peer to Peer**

The Arizona RSA Program has developed a resource pool (peer to peer program) to use for team participation. The resource pool participants are from engineering, enforcement, education, and health services, and come from various levels of government and private agencies, including FHWA, Bureau of Indian Affairs, US Forest Service, Arizona DOT, Department of Public Safety, Department of Health

Services, various counties and cities, AAA, COGs/MPOs, TTAP, academia, and consultants. Agencies that have an RSA conducted by the RSA Program are encouraged to participate on future RSAs for other agencies. The resource pool currently has 68 names of potential team members.

The RSA Program is a resource available not only to ADOT but also to all local, county, tribal, and federal agencies in the State to help improve traffic safety.

(continued on page 6)

### Taking the Lead with a Statewide RSA Program spotlight

- Arizona's Road Safety Assessment (RSA) Process

(continued from page 5)

#### **Arizona RSA Highlights**

Since its inception the RSA Program has conducted 15 RSAs, made 26 presentations, and conducted 8 workshops. The 15 RSAs were conducted on city, county, state, tribal, and BIA roads. The RSA team members included engineering, enforcement, and education representatives from various city, county, state, and federal agencies and consultants.

Arizona is one of the first States to have a statewide RSA Program available to all road owner agencies.

Conducting RSAs for local and tribal agencies has provided an excellent opportunity for sharing best practices to address the safety concerns such as run-off-theroad, intersection and pedestrian crashes, as well as improving driver behavior.

Countermeasures that have been implemented based on RSA recommendations include: development of a scoping project; installation of delineators and raised pavement markers; installation of warning signs and object markers; removal of unnecessary signs; signal timing adjustments; and relocation of pedestrian signal push buttons.

The level of interest in the RSA Program has increased throughout the year.

RSA presentations were made at 26 conferences and meetings to provide information on RSAs and the RSA Program, and to highlight good and

bad safety practices. Eight RSA workshops were conducted with technical assistance from FHWA and logistical assistance from Arizona Local Technical Assistance Program (LTAP).

Agencies participating in the workshops included city, county, state, tribal, federal, international, enforcement, transit, health services, and consultants with over 130 participants. In addition to workshops focused on Arizona agencies, the following national/ international focused workshops were also conducted: US Forest Service as part of its "Motorized Mixed Use Analysis Training" for Forest Service engineers, and FHWA for US and Mexico agencies at the Mariposa Port of Entry (with simultaneous Spanish translation).

A positive outcome of the RSA presentations and workshops is the

increase in traffic safety awareness by decision makers and road agency staff. The requests for RSAs received by the RSA Program Manager reflect an improved understanding of the traffic safety problem plus an interest by agencies to identify and implement countermeasures to make Arizona roads safer.

Information regarding the Arizona RSA Program was shared during the National RSA Peer Exchange, during which it was highlighted that Arizona is one of the first States to have a statewide RSA Program available to all road owner agencies.

For additional information on the Arizona RSA program, please contact Mike Blankenship, Arizona RSA Program Manager at:

mblankenship@azdot.gov. +





At this location in front of a high school, the pedestrian push button was not accessible or desirable to use. The road agency immediately made improvements to increase the usage of the pedestrian signal as indicated in the before and after pictures.

#### Montana DUI Paddy Wagon Hits the Road

By Lloyd H. Rue, FHWA

ig Sky Country -Montana-Precently unveiled another tool to reduce the devastating effects of impaired driving on its highway safety record. The Montana Highway Patrol will be deploying a mobile Driving Under the Influence (DUI) processing center this summer at major events across the State. The mobile processing center is like a custom recreational vehicle and is designed for highway patrol officers on dedicated patrol for highway users suspected of driving under the influence of alcohol.

Funded through the Montana Department of Transportation's (MDT) Highway Safety (Section 402) Program, the mobile processing center will be staffed by two officers when deployed. Drunken driving suspects will be tested at the center. The vehicle has its own testing station, an Intoxilyzer 8000, refrigeration for storing blood evidence and equipment to perform



background checks. By bringing the

mobile processing center to major events, field officers can quickly process suspects and return to the

Exterior view of the Big Sky DUI-RV.

Photograph courtesy of MDT.

field for additional enforcement. Montana's strategic highway safety plan identified reducing alcoholrelated traffic fatalities and injuries as a major emphasis area. The purchase of the mobile center is an essential strategy for more efficient and effective enforcement of alcohol-impaired driving.

For more information, please contact: Lorelle Demont, Program Manager State Highway Traffic Safety Bureau, MDT

Phone: 406.444.7411 or Email: Idemont@mt.gov +

#### **NHI Certificate in Work Zone Safety**

NHI is offering Certificates of Accomplishment to recognize individuals who have successfully completed and achieved passing grades in selected groupings of related NHI course offerings. The Certificate Program (http://www.nhi.fhwa.dot.gov/training/cert\_programs.aspx) features suites of complementary NHI courses bundled together to enable participants to enhance their depth and breadth of knowledge and expertise in specific disciplines or topic areas. Visit NHI or download a pdf description at: http://www.nhi.fhwa.dot.gov/downloads/other/certif\_wk\_zn\_safety.pdf

The Certificate of Accomplishment in Work Zone Safety features the following four NHI courses (http://www.nhi.fhwa.dot.gov/training/cert\_programs.aspx):

- Design and Operation of Work Zone Traffic Control
- Work Zone Traffic Control for Maintenance Operations
- Construction Zone Safety Inspection
- Advanced Work Zone Management and Design (Available Spring 2007)

### insight **C**

#### **Centers of Excellence Mini-Workshop**

- Developing Crashworthy Roadside Safety Structures
By Ken Opiela, FHWA

Pinite element analysis (FEA), coupled with the use of high-speed computers, is a new and innovative method for developing crashworthy roadside safety structures. This approach is useful for studying crash events and evaluating alternative designs for roadside safety structures.

Finite element analysis is an extremely efficient and cost-effective tool for the design of safer highway guardrails, bridge supports, signposts, and other roadside structures. FEA involves the use of detailed computer models of vehicles and roadside hardware in a simulation mode to replicate a crash event by tracing the contacts of elements and their deformations over small increments of time.

The Federal Highway Administration (FHWA) initiated the Centers of Excellence for Finite Element Crash Analysis in 1991 to promote the use of this analysis technique and enhance the knowledge and skill of persons actively applying this emerging technology.

Centers were established at:

- Applied Research Associates, Inc. (Sacramento, CA)
- Battelle Memorial Institute (Columbus, OH)
- National Crash Analysis Center, George Washington University (Ashburn, VA)
- Texas Transportation Institute at Texas A&M University (College Station, TX)
- University of Nebraska, (Lincoln, NE)
- Worcester Polytechnic Institute (Worcester, MA)

The Centers have met periodically to share experiences and learn about new developments in this field. A mini-workshop was held January 17, 2008 at the FHWA's Turner-Fairbank Highway Research (TFHRC) to allow 21 persons, including several from abroad, to participate in a discussion of important FEA topics and issues.

The participants represented 9 different organizations actively involved in various applications of FEA. Four presentations provided status reports on advanced crash analysis efforts. Dr, Anghileri of the Politechna of Milano described their work to establish requirements for the use of simulation results to qualify safety barriers for regulatory acceptance in Europe. He presented data from a series of similar tests repeated to capture data for the comparison of test results. He outlined the proposed requirements and a plan for round robin tests at facilities across Europe. These efforts are of great interest to the US as we move towards establishing similar requirements.

Drs. Plaxico and Miehle of the **Battelle Memorial Institute** described their efforts to enhance an FE model of a tractor-trailer truck and to validate it. Their efforts have focused on enhancing the suspension and steering components of the vehicle model, updating the material properties for some elements to improve the comparisons test data, and creating variations of the model. The variations will provide models that reflect some of the different types of tractors and trailers currently on the road. For example, day cab and sleeper cab versions have been created and trailers of different lengths (40 to 53 foot) have been modeled. Part of this was motivated by the FE community's interest in comparing model results to the few full scale crash tests that have been conducted for validation purposes.



(continued on page 9)

#### **Centers of Excellence Mini-Workshop**

#### - Developing Crashworthy Roadside Safety Structures

(continued from page 8)

Drs. Marzougui and Kan of George Washington University described efforts underway at the National Crash Analysis Center (NCAC) to develop new vehicle models. They described the efforts begun last March to reverse engineer a 2007 Chevy Silverado Quad Cab pickup truck. The NCAC conducted a series of non-destructive tests of this vehicle to capture various inertial and suspension response data for subsequent validation of the model. They noted that the reverse engineering process utilized a laser scanning device to capture the precise geometry of the vehicle's parts. This has allowed the process to be completed faster than ever before. It was noted that the validated model is expected to be released in May 2008.

Dr. Ray of Worchester Polytechnic Institute described efforts that he is leading to recommend standards for verification and validation of FE models under an NCHRP project. He noted that comparison measures have been identified, and an approach based upon a Potential Importance Ranking Table (PIRT) for each model is being formulated. The PIRT table would identify the various components and order them based upon consensus of their importance to the application of the model. He noted that he would be working with the roadside safety community to solicit feedback on their recommendations over the next two years.

These presentations set the stage for lively discussions future vehicle modeling, the optimal characteristics of vehicle models, and protocols for creating "reduced models," and the vehicles that should be modeled in the future. The discussion of



future vehicle models reviewed the changing character of the vehicle fleet noting the swings back and forth in vehicle size and weight. Proposed updates to the roadside hardware crashworthiness standards that are going through the approval process were developed, in part, because the vehicle types defined in NCHRP 350 are no longer produced or have been eclipsed by larger vehicles. The ramifications of "microcars," a possible emerging trend, were discussed.

This mini-workshop was adjourned after about six hours to allow participants some extra time to get to the airport or on the road in the face of an intense snow storm. They did find time, despite the snow, to take a tour of the Federal Outdoor Impact Lab (FOIL).

For more information, contact: Martin W. Hargrave, Office of Safety Research and Development, FHWA, Phone: (202) 493-3311 or Email:

martin.hargrave@fhwa.dot.gov. +

Safe Roads for a Safer Future Investment in Roadway Safety Saves Lives.

### **Saving Lives**



### **A Vital Goal**

#### **VISION**

Our Agency and Our Transportation System Are The Best in the World

#### **GOAL**

Enhance public health and safety by working toward the elimination of transportation-related deaths and injuries.

#### **FOCUS**

Improve safety performance through program delivery, technical assistance, research, training, data analysis, and public information.

The FHWA works with safety partners to heighten safety awareness within the highway community, business, industry, and travelers.

#### **PRIORITIES**

Reducing roadway departure, intersection, pedestrian, and speeding related fatalities and serious injuries.


#### **Past and Present:**

- The Federal Highway Administration (FHWA) signed a Memorandum of Cooperation with the Israel National Roads Company. Following execution of the agreement, a work plan for collaboration between the parties was developed. Safety topic areas include approval processes for safety products, safety management policies and procedures, safety audits, and safety research. Contact Michael Halladay, FHWA at <a href="michael.halladay@dot.gov">michael.halladay@dot.gov</a>
- A debate on road safety was held at the Embassy of France in Washington, DC. This event was held to raise awareness about road safety issues within the European Union (EU) and the U.S., and to identify possible solutions. The Deputy Secretary of Transportation, Vice Admiral Thomas J. Barrett, was one of the guest speakers. He emphasized the need for close transatlantic cooperation in order to tackle a major problem with common causes in the United States and Europe. He also stated that the U.S. and the EU have long cooperated on road safety and other transport issues and will continue to do so. The debate report quotes him as saying "When it comes to road safety, we view technology as a very promising and key component of our strategy. We know we can save more lives as new technologies emerge, so we must keep moving forward." Safety experts from the Federal Highway Administration, National Highway Traffic Safety Administration, and Federal Motor Carrier Safety Administration were among the guests who attended the debate. Contact Jeffrey Lindley at: jeffrey.lindley@dot.gov
- FHWA's Administrator J. Richard Capka met with David Ward, Director General of the Fédération Internationale de l'Automobile (FIA) Foundation, and T. Bella Dinh-Zarr, North American Director, Make Roads Safe and Director, FIA Foundation, to share information about FHWA's safety efforts and the Highways for Life program. Mr. Ward and Ms. Dinh-Zarr shared information about their organization and discussed key roadway safety initiatives. The FIA Foundation is a charity registered in the United Kingdom that exists to promote road safety and sustainable mobility. As part of the Foundation's efforts, it funded the World Health Organization's (WHO) World Injury Report (http://www.who.int/ violence injury prevention/publications/road traffic/ world report/en/index.html) and is funding the International Road Assessment Program (http: //www.fiafoundation.com/policy/road\_safety/news/ world bank irap sign working agreement.html). It is a founding member of a new Global Alliance for EcoMobility (www.ecomobility.org/) which promotes non-motorized modes of transport and the use of public transportation. Make Roads Safe is an international campaign for global road safety. The campaign aims to raise public and political awareness of global road traffic injuries (http://www.makeroadssafe.org/). Contact Michael Halladay, FHWA at: michael.halladay@dot.gov

#### **Future:**

• A U.S. scan will be conducted in Australia and Japan during February-March 2008 to collect information from overseas countries with the potential to improve roadway safety for older road users, and consequently all roadway users, in the U.S.

This scan is co-sponsored by FHWA, the American Association of State Highway and Transportation Officials (AASHTO), and the National Cooperative Highway Research Program. Scan members representing FHWA, AASHTO, academia and U.S. public and private sector professional associations will explore topics of interest, including infrastructure-based international best practices that could be applied in the near term on U.S. roadways, policy approaches to improving infrastructure to better meet the needs and capabilities of older road users, safety research collaboration opportunities between international and U.S. transportation research centers, and ways to improve U.S. and international practices for long-term transportation planning for older road users. Contact Beth Alicandri at: beth.alicandri@dot.gov



### Sign Retroreflectivity Requirements Have Been Added to the MUTCD By Matt Lupes, FHWA

One of the Federal Highway Administration's primary missions is to improve safety on the nation's roadways. More than 42,000 people have been killed on American roads during each of the past eight years. While only one-quarter of all travel occurs at night, about half of the traffic fatalities occur during nighttime hours. To address this disparity, the FHWA has adopted new traffic sign retroreflectivity requirements that are included as Revision 2 of the 2003 MUTCD.

To comply with the new requirements, public agencies will have until January 2012 to implement and then continue to use an assessment or management method that is designed to maintain traffic sign retroreflectivity at or above the minimum levels specified. Public agencies will have until January 2015 to replace any regulatory, warning, or postmounted guide (except street name) signs and until January 2018 to replace any street name signs and overhead guide signs that are identified by the assessment or management method as failing to meet the minimum retroreflectivity levels.

Provided that an assessment or management method is being used, an agency would be in compliance with the requirements of the new provisions even if there are some individual signs that do not meet the minimum retroreflectivity levels at a particular point in time. Instead of using one or more of the five assessment or management methods described above, agencies are also permitted to develop and use other methods based on engineering studies.


Because of the seven to 10-year compliance period that has been adopted for replacing signs that have insufficient retroreflectivity, highway departments will be able to implement improved sign inspection and management procedures and subsequently replace the signs in a time frame that is consistent with the typical sign replacement cycle. Cost increases from upgrading materials and/or processes might be offset by the long-term savings that result from the longer life of the higher performance sheeting products.

For additional information on this rulemaking and sign retroreflectivity, please visit the FHWA retroreflectivity web site <a href="www.fhwa.dot.gov/retro.">www.fhwa.dot.gov/retro.</a>



#### **Policy Recommendations**

A Transportation Research Board (TRB) Special Committee for a Study of Supply and Demand for Highway Safety Professionals in the Public Sector has completed Special Report 289 (<a href="http://www.trb.org/news/blurb\_detail.asp?id=8114">http://www.trb.org/news/blurb\_detail.asp?id=8114</a>) - Building the Road Safety Profession in the Public Sector.




The report indicates that the lack of professional recognition and comprehensive road safety education and training opportunities threatens the ability of agencies to build the knowledgeable and skilled road safety workforce needed to make safety advances.

To address this need, the report recommends that AASHTO & GHSA forge a broad-based alliance of public, private, and educational organizations to champion the road safety profession.

For more information please contact Tom Menzies (<a href="mailto:tmenxies@nas.edu">tmenxies@nas.edu</a>), TRB or Ben Gribbon, FHWA at: benjamin.gribbon@dot.gov.

#### **Interactive Highway Safety Design Model**

The Federal Highway Administration, Office of Safety Research & Development has just issued its latest 2007 Public Release (Version 4.00) of the Interactive Highway Safety Design Model (IHSDM). The software and its associated documents are now available for free downloading at www.ihsdm.org. The IHSDM is a suite of software analysis tools for evaluating safety and operational effects of geometric design decisions on two-lane rural highways. It currently includes five evaluation modules, namely - Policy Review, Crash Prediction, Design Consistency, Intersection Review, and Traffic Analysis. Concurrent with the upcoming release of the Highway Safety Manual, we expect to release an expansion of the existing Crash Prediction Module, which currently addresses only two-lane rural highways. The expanded Crash Prediction Module will include the same capabilities for the evaluation of multi-lane rural highways and urban / suburban arterials that will be part of the Highway Safety Manual. To learn more about the IHSDM, please visit <a href="http://www.tfhrc.gov/safety/ihsdm/ihsdm.htm">http://www.tfhrc.gov/safety/ihsdm/ihsdm.htm</a>.



This 2007 release includes significant enhancements to the Highway and Intersection Editors, user interface, evaluation process/wizard, output/reporting, help/documentation, the Administration Tool, and system configuration. For free technical support, please e-mail <a href="mailto:IHSDM.Support@fhwa.dot.gov">IHSDM.Support@fhwa.dot.gov</a> or call 202-493-3407.

In addition, an updated IHSDM training course (#380071) can be arranged via the National Highway Institute. For more information about the course, please visit <a href="http://www.nhi.fhwa.dot.gov/training/course\_detail.aspx?num=FHWA-NHI-380071&cat=t&key=&num=380&loc=&sta=&tit=&typ=&lev=&ava=&str=&end=&drl</a>

For more information, please contact Shyuan-Ren (Clayton) Chen, FHWA Office Safety R&D at 202-493-3054 or email <a href="mailto:clayton.chen@fhwa.dot.gov">clayton.chen@fhwa.dot.gov</a>.

### MUTCD Notice of Proposed Amendment (NPA)

The Manual on Uniform Traffic
Control Devices
(MUTCD) Notice of
Proposed Amendment

(NPA) was published in the Federal Register on January 2, 2008. The comment period will close on July 31, 2008. For the convenience of reviewers, FHWA has posted the Federal Register Notice and supporting documents on the MUTCD website: http://mutcd.fhwa.dot.gov

#### Retroreflectivity

The final rule for maintained sign retroreflectivity was published in the Federal Register on Friday, December 21, 2007. The text of the final rule went into effect on January 22, 2008. The FHWA Visibility website will be modified to provide the text of the rule, the changes to the MUTCD text, a brochure that explains the changes, and other related items. Go to <a href="www.fhwa.dot.gov/retro">www.fhwa.dot.gov/retro</a>. A 4-page brochure is in the process of being printed.

## Safety Training Resource Database (STRD)

Use the Safety Training Resource Database (STRD)


(http://rspcb.safety.fhwa.dot.gov/)
to search for safety and work
zone professional development
resources – both those that are
currently offered and
those that have been
offered in the past. The
STRD is a project of
the Federal Highway
Administration Office of Safety
and an important tool offered by
the Roadway Safety Professional
Capacity Building Program
(RSPCB).

#### **Mitigation Strategies for Design Exceptions Guide**

FHWA Office of Safety published Mitigation Strategies for Design Exceptions guide in July 2007. The purpose of the guide is to provide designers with practical information on design exceptions and strategies that can be implemented to mitigate their potential adverse impacts to highway safety and traffic operations. The guide presents and illustrates a variety of mitigation strategies, including real-world case studies from several States.

Design criteria, established through years of practice and research, form the basis by which highway designers strive to balance cost, safety, mobility, social and environmental impacts, and the needs of a wide variety of roadway users. For many situations, there is sufficient flexibility within the design criteria to achieve a balanced design and still meet minimum values. On occasion, designers encounter situations with especially difficult site constraints and an appropriate solution may suggest the use of design values or dimensions outside the normal range of practice. In such cases, a design exception may be considered.

Designers should recognize, however, that design exceptions have the potential to negatively affect highway safety and traffic operations. For this reason, consideration of a design exception should be deliberative and thorough and a clear understanding of the potential negative impacts should be developed.



Limited number of hard copies of the guide has been distributed to FHWA division offices, Resource Centers, and State DOTs. The HTML and PDF versions of the guide are available on the Office of Safety website at: <a href="http://safety.fhwa.dot.gov/geometric/pubs.htm">http://safety.fhwa.dot.gov/geometric/pubs.htm</a>. FHWA is in the process of having more hard copies and CDs produced for further distribution upon request. For more information about the guide, please contact Ms. Guan Xu at: <a href="guan.xu@dot.gov">guan.xu@dot.gov</a>.

## Advanced Work Zone Management and Design

A new course is being offered by the National Highway Institute (NHI) entitled Advanced Work Zone Management and Design (FHWA-NHI-380072) This three-day training course provides participants with advanced levels of knowledge of, and competencies in technical and non-technical aspects of work zone traffic control practices, including work zone planning, design, project management, and contract issues. The course is designed to provide maximum flexibility by including core, recommended, and optional lessons.



The default course consists of the core and recommended lessons. Each participant receives a copy of the Reference Manual and a Participant Workbook.

#### **Traffic Records Classroom**

The National Highway Traffic Safety Administration presents Traffic Records 101, an online curriculum for use by State and local traffic safety professionals. This curriculum provides the basics, as well as an understanding of specific data components and technologies included in a comprehensive traffic records system such as, crash, roadway, driver, vehicle, injury control, citation/adjudication, motor carrier, exposure, and data analysis.

Once registered, users are able to study at their own pace, complete interesting reading assignments that include links to applicable websites and articles, take rotating examinations on a wide variety of subjects, and track their assignments and scores. Additional resources are available on the Links and the Library pages of this site.

Visit: <a href="http://www.trafficrecords101.net/">http://www.trafficrecords101.net/</a> for more details.

#### **Conferences / Events / Meetings** 2008

Mar 30-Apr 2	Miami, FL	ITE 2008 Technical Conference and Exhibit http://www.ite.org/meetcon/index.asp
Apr 2-3	Miami, FL	AASHTO Standing Committee on Highway Traffic Safety http://www.transportation.org/meetings/159.aspx
Apr 7-11	NATIONAL	National Work Zone Awareness Week (NWZAW) Visit the website below for more details <a href="http://safety.fhwa.dot.gov/wz/wz_awareness.htm">http://safety.fhwa.dot.gov/wz/wz_awareness.htm</a>
Apr 13-15	Portland, OR	Lifesavers National Conference http://www.lifesaversconference.org/
Apr 18-23	Portland, OR	National Association of Counties & Engineers (NACE) http://www.countyengineers.org/
May 5-9	NATIONAL	Motorcycle Awareness Month http://www.nhtsa.gov/portal/site/nhtsa/menuitem.d7975d55e8abbe089ca8e410dba046a0/
May 5-9	Branson, MO	AASHTO Spring Meeting http://www.transportation.org/
May 11-17	NATIONAL	National Transportation Week http://www.ntweek.org/
May 16	NATIONAL	National Bike Day http://www.bikeleague.org/programs/bikemonth/
May 18-21	Kansas City, MO	National Roundabout Conference http://www.trb.org/Conferences/Roundabout/
May 19-June 1	NATIONAL	"CLICK IT OR TICKET" Mobilization http://www.nhtsa.dot.gov/portal/site/nhtsa/menuitem.ce4a601cdfe 97fc239d17110cba046a0
June 15-18	Baltimore, MD	TRB 2008 Summer Conference http://www.trb.org/conferences/2008/Summer/announce.pdf
June 18-20	Mobile, AL	National Committee on Uniform Traffic Control Devices (NCUTCD) Mid-Year Meeting http://www.ncutcd.org/meetings-200806.shtml
June 28-July 2	Indianapolis, IN	National Sheriffs Association Annual Conference http://www.sheriffs.org/conferences/2008AnnualConference Exhibition.asp
July 11-15	Kansas City MO	National Association of Counties Annual Meeting (NACo) http://www.naco.org/
July 14-17	Breckenridge, CO	National Local Transportation Assistance Program (LTAP) http://www.ltapt2.org/
July25-31	Orlando, FL	34th Traffic Records Forum http://atsip.org/index.php/2008forum/index/
August 3-9	NATIONAL	National Stop On Red Week http://www.stopredlightrunning.com/
August 17-20	New Orleans, LA	American Public Works Association (APWA) http://www.apwa.net/
August 17-20	Anaheim, CA	ITE Annual Meeting & Exhibit http://www.ite.org/meetcon/index.asp