

# SAIFIETLY COMMIPASS

#### HIGHWAY SAFETY SOLUTIONS FOR SAVING LIVES

A Publication of the Federal Highway Administration Safety Program

December/January/February 2007/2008 - Volume 2, Issue 1

#### In This Issue

- 2007 National Roadway Safety
  Awards Event
- Featuring National Roadway
  Safety Award Winners
- Spotlight: Kentucky's SAFE Patrol
- ├ Spotlight: Florida'sSee the Lights Campaign
- + International
- → Resouces, Tools, Technology
- + Events/Meeting Calendar

### **States Throughout the Nation Awarded for Roadway Safety Success**

By Cathy Gillen, RSF and Timothy Barkley, FHWA



National Roadway Safety Awards' group photo: (sitting, left to right) Steve Gent, IA DOT - Todd Szymkowski, WI DOT - Frederick G. (Bud) Wright, Jr., FHWA - Arthur Anderson, CA Hwy Patrol - J. Michael Laski, IA DOT - Brian Chandler, MO DOT - Mike Kaczorowski, UT DOT - (standing left to right) Michelle May, OH DOT - Stephen Ford, Mendocino Co. DOT - Robert Gentle, VT Agency of Transp. - H. Buck Limehouse, Jr, SCDOT - Howard Dickinson, KS Hwy Patrol - Sue Groth, MN DOT - Capt.Dean Kennedy, IL State Police - Peter Hsu, FL DOT - Gregory M. Cohen, RSF

#### Message From The FHWA Associate Administrator for Safety

Welcome to the first edition of the second year of the Safety Compass and Happy New Year! We have once again compiled an issue packed with useful information on tools and success stories to help the safety community build effective highway safety programs. I continue to encourage all of you to submit information on your success stories and experiences, to help all of us improve our safety programs and reduce crashes and fatalities.

Our feature story this issue recognizes the winners of the 2007 National Roadway Safety Awards, who were honored in a ceremony in Washington, DC on November 7. The 15 award winners from 12 States have implemented innovative projects and programs designed to significantly reduce crashes and fatalities. Beginning with this issue, we'll be featuring stories about some of these successful efforts throughout 2008.

This issue also includes stories on international safety progress, school zone safety, highway rail grade crossing safety, and crash reduction factors, in addition to our regular features. As always, please share the *Safety Compass* with others in your organization and let us know if you have any suggestions

for improving its content and format. Likewise, if you have thoughts about actions the FHWA Office of Safety can take to support your efforts to improve highway safety, please share those as well.

Jeffrey Lindley FHWA Associate Administrator for Safety

The Roadway Safety Foundation (RSF) and the Federal Highway Administration (FHWA) recognized 15 local programs from 12 states across the country for excellence and innovation in operations, planning and roadway design to reduce fatalities and injuries on our nation's highways. Program categories included infrastructure and operational improvements and program planning, development and evaluation. The award recipients were selected from 61 entries received nationwide - but every nominated project submitted contributed to improved safety on America's roadways.

The National Roadway Safety Awards event was held in Washington, DC at the National Press Club. One or more representatives from each winning

(continued on page 2)

### **States Throughout the Nation Awarded for Roadway Safety Success**

(continued from page 1)

state attended and received thanks and recognition from their peers for their teamwork and life-saving contributions. Michael Halladay, Director, FHWA Office of Safety Integration welcomed everyone to the event. Executive Director, Frederick G. (Bud) Wright, Jr. of FHWA delivered key remarks and congratulated all participants in the program for a job well done. Gregory M. Cohen, Executive Director, RSF also provided remarks.

"The roster of award winners represents the most dynamic and creative highway safety programs, and sets a standard for others to follow", said Greg Cohen, Executive Director of the RSF. "These projects help prevent traffic crashes and fatalities, and assist in fighting the national epidemic of nearly 43,000 road deaths and 3 million injuries that occur on our nation's roadways every year."

"Safety is the Federal Highway Administration's top priority, and we know that this year's award winners share that belief", said Federal Highway Administrator J. Richard Capka. "By combining good roadway engineering, law endorsement, education and emergency services, our state partners are helping us to save lives."

Saving lives is everyone's business and concern. Your involvement in helping save lives can and will make a difference. Please keep up the outstanding work as we work together to move these numbers downward. We hope that you will participate by submitting your

## Congratulations! 2007 National Roadway Safety Award Winners



- » Operational Improvements Awards
- Minnesota Department of Transportation: Speed Management Program
- South Carolina Department of Transportation: Let 'Em Work, Let 'Em Live! And Obey the Law
- Utah Department of Transportation: Student Neighborhood Access Program (SNAP)
  - Honorable Mentions
- California Highway Patrol: Safety and Farm Labor Vehicle Education (SAFE) Program
- Vermont Agency of Transportation: Work Zone Working Group
- » Program Planning, Development & Evaluation Awards
- Florida Department of Transportation: Crash Data Management System
- Iowa Departments of Transportation and Public Safety: Local Roads Safety Initiative
- Mid-America Regional Council: "Destination Safe" Coalition
- Ohio Department of Transportation: Integration of Safety into Metropolitan Planning
   Organization Processes
  - Honorable Mentions
- Mendocino County California Department of Transportation:
   Road System Traffic Safety Reviews
- Illinois State Police: Tazewell County Teen Initiative
- University of Wisconsin-Madison: Road Weather Safety Audits

#### » Infrastructure Improvements Awards

- Florida Department of Transportation: Qwick Kurb
- Missouri Department of Transportation:
   System-Wide Installation of Median Cable Barrier
- South Carolina Department of Transportation: Crash Reduction by Improving Safety on Secondaries (CRISOS)

application for the next National Roadway Safety Award opportunity in late 2008 for a 2009 award. Throughout this calendar year, we will be publishing two or more of the award winners in this newsletter, so please stay tuned; the first five are in this current issue.

To learn more about the National Roadway Safety Awards program please visit:

http://www.roadwaysafetyawards.org/ +

Safe Roads for a Safer Future will improve the quality of everyone's future.





### NATIONAL ROADWAY SAFETY AWARD WINNER South Carolina DOT - Infrastructure Improvements

#### Successful Countermeasure for Fatal Crashes

Crash Reduction by Improving Safety on Secondaries (CRISOS)

In response to an alarming death rate on South Carolina's rural secondary roads, this program was developed as a countermeasure for fatal crashes. The state maintains just over 31,220 miles of roads. With narrow travel lanes, sharp curves and very narrow shoulders, the roads offer little room for recovery for an inattentive, speeding or inexperienced driver. Unfortunately, few safety resources were available to mitigate these safety problems.

Crash Reduction by Improving Safety on Secondaries (CRISOS) implements low cost, short-term engineering strategies to target the reduction of traffic injuries and fatalities on statemaintained rural secondary routes with the highest crash severity rankings. Education, Emergency Medical Services (EMS) and enforcement strategies complement engineering efforts. The South Carolina Department of Transportation (SC DOT) met with state EMS and public information and education specialists and gained their support to conduct educational efforts. Law enforcement agencies agreed to target additional enforcement on CRISOS roads. As a result, increased citations were





issued and preliminary results from six CRISOS-completed roads show a 47.6% decrease in fatalities and a 16.5% decrease in injuries from a five-year average.

Road safety audits, using multidisciplinary teams, were utilized to identify the safety problems on selected roads and to develop prioritized recommendations for short-term, intermediate and longterm improvement strategies. Specific outreach was made to other safety partners for assistance with the program including the involvement of EMS with educational programs and both local law enforcement agencies and the Highway Patrol with targeted enforcement efforts. SC DOT was able to stretch limited financial resources with FHWA assistance in converting state matching dollars for use in funding the program. Evaluation data for all roads was compiled prior to implementation and SC DOT is continuing to collect data to determine the ongoing effectiveness of strategies implemented.

For more information, contact:
Dipak Patel, SCDOT Safety Office

Phone:803-737-7900 or Email: pateldm@scdot.org +

#### **Safety Compass Newsletter**

A publication of the Department of Transportation, Federal Highway Administration The Safety Compass newsletter is published for internet distribution quarterly by the:

FHWA Office of Safety 1200 New Jersey Avenue SE, Room E71 Washington, DC 20590

The Safety Compass can also be viewed at: <a href="http://safety.fhwa.dot.gov">http://safety.fhwa.dot.gov</a>

Managing and Editor-in Chief Timothy Barkley timothy.barkley@dot.gov

> Editors Lincoln Cobb lincoln.cobb@dot.gov

Judith Johnson judith.johnson@dot.gov

Your comments and highway safety related articles are welcomed. This newsletter is intended to be a source to increase highway safety awareness, information and provide resources to help save lives. You are encouraged to submit highway safety articles that might be of value to the highway safety community. Send your comments, questions and articles for review (electronically) to: timothy.barkley@dot.gov.

Please review guidelines for article submittals.

If you would like to be included on the distribution list to receive your <u>free</u> issues, please send your email address to: timothy.barkley@dot.gov.





### NATIONAL ROADWAY SAFETY AWARD WINNER lowa DOT - Program Planning, Development & Evaluation

#### **Creative Solutions for Local Roads Programs**

The Iowa Department of Transportation, along with the Iowa Department of Public Safety, has developed three innovative safety programs to address safety concerns on the local roadway system. These initiatives were undertaken because local governments generally lack available crash data and the expertise and resources needed to identify candidate safety locations and cost effective countermeasures. The programs remove barriers to implementing high quality safety improvements on local roadways. Examples follow.

• Provide free comprehensive crash data and analysis software in a Geographic Information System (GIS)-based format to local governments. Training is also provided free of charge. Additionally, local governments can request free GIS crash analysis through the Iowa Traffic Safety Data Services located at Iowa State University.

- Local governments are provided a free traffic safety study at safety candidate intersections and roadways. The studies are limited to 100 hours and are provided by on-call professional transportation consultants.
- Local government safety projects are eligible for a safety grant of up to \$500,000. This program is funded through a State Safety Program that was established with one-half of one percent of the State Road Use Tax Fund.

Over 250 local government safety projects have been funded since this program was undertaken. These projects have had a mean crash reduction of 21% and resulted in a benefit of \$6.90 for each \$1.00 spent.

For more information, contact: Tom Welch, IA DOT, Office of Traffic and Safety Phone: 515-239-1267 or Email: tom.welch@dot.iowa.gov +





### NATIONAL ROADWAY SAFETY AWARD WINNER Minnesota DOT - Operational Improvements

#### **Life-Changing Speed Management Program**

The Minnesota Department of ■ Transportation and the Department of Public Safety has undergone an extensive speed management project involving engineering, enforcement and education. Developed within the framework of the Minnesota Comprehensive Highway Safety Plan, this program was a traffic engineering project that included speed limit studies and corresponding adjustments, increased speed enforcement based on crash and speed data, and driver education in an effort to reduce fatalities and life-changing crashes on Minnesota highways.

The project also included an evaluation of the effectiveness of this comprehensive approach.

This evaluation showed that the

program resulted in a decrease in the number of drivers who traveled at excessive speeds. In particular, there were large decreases in the number of drivers traveling at least 10 MPH above the speed limit. These decreases ranged from 11% in the Twin Cities Metro area to 30% in Greater Minnesota. The evaluation



also reported reductions in the numbers of fatal and life-changing injury crashes. A complete copy of the report can be found at <a href="www.cts.umn.edu/publications/researchreports">www.cts.umn.edu/publications/researchreports</a> under the title "Evaluating the Effectiveness of the Minnesota Speed Management Program".

For more information, please contact: Sue Groth, Minnesota DOT

Phone: 651-234-7010

Email: sue.groth@dot.state.mn.us

or Lt. Mark Peterson Minnesota State Patrol Phone: 651-201-7114

Email: mark.peterson@state.mn.us +



### NATIONAL ROADWAY SAFETY AWARD WINNER Florida DOT - Program Planning, Development & Evaluation

#### **Applying Innovative Solutions to Crash Data - CDMS**

The Florida Department of Transportation's (FDOT)
District 7 Crash Data Management System (CDMS) represents a collaboration of agencies with the shared goal to provide innovative and timely solutions to address engineering and safety issues through the analysis of crash data.

This Geographic Information System (GIS)-based CDMS is equipped with tools that specifically target engineering and safety concerns, such as query-based thematic mapping, GIS-based collision diagramming, GIS-based collision comparison and Structured Query

Language (SQL) query building tools along with data sharing functionality.

This CDMS is able to cross reference county and state data sources to assess regional and local crash related issues. Furthermore, it has the capability to correlate safety studies, projects, work program data, roadway characteristics, Strategic Highway Safety Plans (SHSP) and crash data, together providing a better defined picture of crash-related problems and safety concerns.

Adding to its host of benefits, the CDMS allows District 7 staff to



FLCDMSTeam working on CDMS

assist other engineering and law enforcement agencies since it is entirely portable.

For more information, contact: Peter Hsu, P.E., FDOT Phone: 813-975-6251 or Email: ping.hsu@dot.state.fl.us +



## NATIONAL ROADWAY SAFETY AWARD WINNER Mendocino County, California - Program Planning, Development & Evaluation

#### **Effective Road System Traffic Safety Reviews**

Tn the 1990s the Mendocino **▲**County Department of Transportation developed a program of annual Road System Traffic Safety Reviews to improve safety on its arterials and collectors by identifying accident patterns and installing improved signing and markings to mitigate hazards. The terrain of Mendocino County, a large rural county with more than 1,000 centerline miles of countymaintained roads, is mountainous with a few small valleys. Traffic related injuries and fatalities in the county are primarily the result of roadway departure crashes.

The effectiveness of the Traffic Safety Review project was measured by comparing accident data for reviewed roads with data for roads not included in, or influenced by, the reviews. Over two consecutive three-year cycles, the number of accidents on the reviewed roads fell dramatically by 42.1%, while on those county-maintained roads not reviewed, they increased by 26.5%. Using cost data provided by the California Department of Transportation, the county calculates that, for an expenditure of \$79,300, the project prevented between \$12.6 million and \$23.7 million in traffic accident losses.





The results speak for themselves. Mendocino County has since expanded the Road System Traffic Safety Review program to cover its entire county-maintained road system.

For more information, contact: Stephen Ford, Mendocino County Department of Transportation

Phone: 707-463-4351

Email: fords@co.mendocino.ca.us +

By Commissioner Tim Hazlette, Kentucky Department of Transportation Safety

#### Kentucky Service Provides Help to Stranded Motorists and Aids in Roadside Emergencies Statewide

Assistance for Freeway
Emergencies (SAFE) Patrol provides
statewide roadside assistance. The
service now covers all Kentucky
interstates and parkways, as well
as US 23 and KY 80 in eastern
Kentucky. SAFE Patrol operators
provide assistance, free of charge, to
stranded or injured travelers.

On August 16, Governor Ernie Fletcher announced the expanded coverage of the SAFE Patrol and unveiled one of the Patrol's 12, new extended cab pickup trucks at the Kentucky State Fair. Governor Fletcher and the Kentucky Transportation Cabinet launched the SAFE Patrol in October 2004, but it operated in a limited area. Now covering the Commonwealth border to border, SAFE Patrol has assisted over 4,000 travelers on Kentucky's interstates and parkways since the enhanced fleet of vehicles and trained operators rolled out in September.

Assistance includes helping stranded motorists, removing debris, directing traffic, and assisting at accident scenes. Operators are trained in first aid and CPR, general vehicle repairs and managing accidents, among other things. Their vehicles are four-wheel-drive crew cab trucks equipped with various tools, fire extinguisher, variable message board, first aid supplies and incident management equipment. Operators can respond to transportation incidents involving cars, trucks, buses, trains – even aircraft.



The Kentucky Safety Assistance for Freeway Emergencies (SAFE) Team.

Kentucky's SAFE Patrol has received very positive comments from motorist throughout the State such as: "Excellent program, excellent service, very helpful and courteous." "We really appreciate the timely arrival and professional assistance provided."

"The assistance I recently received from this service made me feel good about how my tax dollars are spent. Great program!"

Media events have been held across the State in over 11 different regions to announce the deployment of SAFE Patrol. Media representatives even participated by riding with SAFE patrol drivers in various locations in Boone, McCracken, Johnson, and Warren counties.

"The SAFE Patrol has benefited more than 2,000 citizens in just one month," said Governor Ernie Fletcher. "It's an exemplary service that translates into peace of mind for our travelers by offering them help if they have a problem on the highway. Government should be about helping people, and that's exactly what this program does."

The fleet monitors incidents along all of Kentucky's five interstates and nine parkways, as well as US 23 and KY 80 in eastern Kentucky. Services are provided seven days per week from 6 a.m. until 10 p.m. Travelers can call 1-877-FOR-KYTC or 1-877-367-5982 for assistance.

The SAFE Patrol is one of the many activities undertaken by the Transportation Cabinet to position Kentucky as a leader in highway safety and efficiency. In 2006, traffic fatalities in Kentucky declined for the first time since 1999, and the fatality rate has continued to decline thus far in 2007.

"Kentucky is one of the few States that provide this service statewide," said Governor Fletcher. "Through driver education and awareness, roadway improvements, increased seatbelt usage, and programs like SAFE, you'll see Kentucky remain at the top in terms of highway safety."



SAFE Patrol in action assisting a motorist.

For more information about Kentucky's SAFE Patrol, please contact Commissioner Tim Hazlette, Kentucky Department of Transportation Safety, or Director Mark Stapleton, Transportation Security, at 1-502-564-1438 or 1-502-564-2080. +

#### Banding Together - See the Lights! Save a Life!

spotlight 🕀

By Trinette D. Ballard, FHWA

A fter several successful partnerships on safety education campaigns, The FHWA Florida Division has once again teamed up with the Florida Department of Transportation (FLDOT) to kick off a three month multi-media effort encouraging residents in District 7 to "See the Lights! Save a Life!"

The purpose of the campaign is to decrease the number of traffic crashes along the U.S. Route 19 corridor in Pinellas County through Citrus County. From 2004-2006, the 95-mile corridor averaged 3,555 crashes each year, with a total 134 fatalities during this same time period.

The campaign kicked off with a news conference in Tampa on October 10th, which was also national "Put the Brakes on Fatalities Day."
Representatives from 13 of 15 law enforcement agencies showed up in support of the program. According to FDOT District 7 Secretary Don Skelton, law enforcement will conduct intensified special enforcement details along the corridor during the campaign. Billboards reinforce our efforts spreading safety



messages such as "Don't Speed,"
"Don't Drive Aggressively," "Don't
Drink and Drive," "Stop on Red
Lights," "Buckle Up," and "Watch out
for Pedestrians." In addition, public
service announcements are running on
television and radio.

Campaign partners include Partnerships in Prevention, WTVT FOX 13, CW44 WTOG, Clear Channel Radio and Outdoor, Radio Disney, Circle K and the Tampa Bay Lightning professional hockey team. "See the Lights! Save a Life!" safety education campaign precedes an upcoming construction project to install 250 new light poles on both sides of U.S. Route 19 along a 5.5 mile stretch of the corridor in Hernando County. The six month project is expected to start early 2008.

The U.S. Route 19 corridor was named by Forbes Magazine (7/13/ 07 Robert Malone, Author) as the deadliest road in America citing 38 fatalities in 2005 on a 30 mile stretch of the road, according to the National Highway Traffic Safety Administration (NHTSA). Although the FLDOT and FHWA Florida Division are constantly looking for ways to improve the State's road and highways, they are also using safety education campaigns such as "See the Lights, Save a Life" to improve driver behavior. One-third of the traffic crashes on U.S. Route 19 were related to aggressive driving.

For more information, please contact: FHWA: Hussein Sharifpour (850) 942-9650 ext. 3024 or FDOT Peter Hsu (813) 975-6251. +



### spotlight **G**

By Ann Do, FHWA

Segway Rider Behavior

idewalks have traditionally Deen the domain of pedestrians and cyclists. Recently, these conventional sidewalk users have had to share space with low speed motorized transportation devices such as scooters, wheelchairs, and other personal mobility devices. One such personal mobility device is the Segway<sup>TM</sup> Human Transporter (HT). Currently, little research exists on the Segway and how it interacts with other road users. To help answer some questions about these interactions, the Federal Highway Administration investigated the riding behaviors of experienced and novice Segway users.

During the first experiment, experienced Segway riders were asked to ride the device using the three speed keys. The black speed key has a top speed of 6 MPH, the yellow speed key has a top speed of 8 MPH and the red speed key has a top speed of 12.5 MPH. During

their rides, Segway riders were asked to make several planned and unplanned stops. Results indicate that Segway users generally travel at or near the top speed allowed by the speed key. Riders took longer to bring the Segway to a complete stop during unplanned stops. It also took riders longer to stop the Segway when traveling in faster speed keys than in slower keys. Riders were usually accurate in estimating the speed they were traveling on the Segway in each of the speed keys. However, regardless of speed key or stop type (planned or unplanned), riders tended to underestimate the distance it took to bring the Segway to a complete stop.

In the second experiment, experienced and novice riders were asked to navigate the Segway through nine different sidewalk/obstacle scenarios using the yellow speed key (top speed 8 MPH). Riders were asked to navigate around barrels, cones,

and pedestrians while traveling on a wide (10.2 ft 3.10 m) or narrow sidewalk (4.42 ft 1.35 m). These results indicated that both novice and experienced Segway riders are able to pass a variety of obstacles without major difficulties. Riders tended to pass objects slightly faster and closer on narrow sidewalks. Experienced riders tended to pass obstacles at a greater clearance distance and faster speed than novice riders. The clearance distance for both novice and experienced Segway riders was greater in passing pedestrians compared to the clearance distance for stationary objects.

This final Segway report is expected to be available in early 2008.

For more information, please contact Amanda Emo Amanda.Emo@dot.gov or Ann Do at: Ann.Do@dot.gov, FHWA Office of Safety Research & Development. +

A Segway rider shares the roadway with pedestrians and a bicyclist.

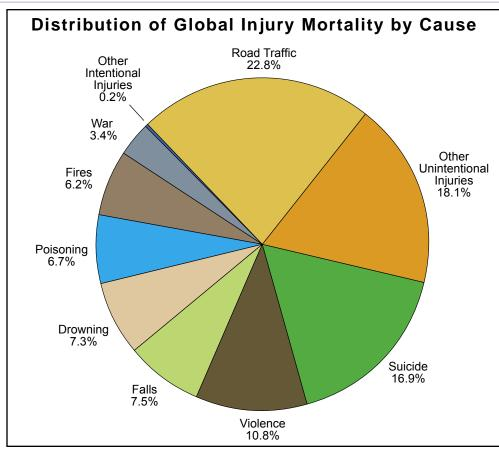




By Shirley Thompson and Bob Pollack, FHWA

**T**njuries and fatalities resulting I from road crashes are steadily increasing around the world. Estimates by the World Health Organization--over 1 million killed and as many as 50 million injured each year--are disturbing. Countermeasures to improve this situation include the exchange of best practices, strategies and processes. The Federal Highway Administration (FHWA), along with its sister agencies National Highway Traffic Safety Administration (NHTSA) and Federal Motor Carrier Safety Administration (FMSCA), and its partners frequently hold information exchange meetings with their counterparts from other countries. Following are several examples of the many international visitors that come to the United States to visit government, public and private organizations.

Australia – Work zone safety was the topic of discussion with Mr. Mark Collins, General Manager, Occupational Health and Safety, Roads and Traffic Authority, New South Wales. The FHWA provided an overview of U.S. highway safety and shared information about Federal regulations for highway construction work zone safety and mobility, safety grant initiatives, and barrier system technologies. Mr. Collins mainly deals with policies and management systems to protect the health and safety of employees. New leadership of his organization established a Center for Road Safety Excellence and he highlighted some of the efforts being undertaken to incorporate safety at the project's inception. Mr. Collins is pursuing getting worker safety integrated into road safety measures.



Russia – Collaboration between government and non-government entities was the point of interest of Mr. Leonid Smirnyagin and Ms. Svetlana Bozhkova, members of a research team of the Center for Strategic Research-Region (CSR-Region). Road safety in Russia attracts high-level attention, and the Russian government recently launched a program called "Enhancing Traffic Safety in the Years 2006-2012." The CSR-Region researchers are visiting different countries (United States, Sweden, France, Australia, etc.) to gather information to propose projects to enhance Russian road safety. Among the issues discussed by the FHWA and NHTSA staff were safety partnerships, strategic plans, and data analysis.

Injuries and fatalities resulting from road crashes are steadily increasing around the world.

South Africa - Ms. Cielie Karow, Deputy Director for Accident Investigation and Information of the Road Traffic Management Corporation of South Africa, visited Washington, D.C. and Sacramento, California. In Washington, she met with the FHWA, NHTSA, and FMCSA representatives to exchange information on crash data collection, analysis and investigations. The FHWA discussion centered on using data to identify problem areas and establish priority countermeasure programs that address the identified problems.

(continued on page 10)

#### **International Cooperation to Improve Road Safety**

international **E** 

(continued from page 9)

- Focused Approach A method used to identify States having the greatest potential to impact particular safety problem areas, such as roadway departure, intersections, pedestrians, and speeding. Contact <a href="mailto:david.m.smith@dot.gov">david.m.smith@dot.gov</a>
- Highway Safety Information System (HSIS) - a system linking good quality crash data with roadway inventory and traffic data. Analyses can be conducted on interactions between roadway features and various types of crashes. Contact <a href="mailto:carol.tan@dot.gov">carol.tan@dot.gov</a>
- Model Minimum Uniform
   Crash Criteria (MMUCC)
   - an effort to get the States to
   adopt uniform definitions and
   attributes for various elements
   that should be reported. Contact
   robert.pollack@dot.gov
- Model Minimum Inventory of Roadway Elements – An effort to develop a set of standard definitions and attributes for roadway elements. This will be the functional equivalent of the MMUCC for roadway elements. Contact robert.pollack@dot.gov
- Safety Data Improvement Program

   an endeavor to assist States to
   improve the timeliness, accuracy,
   completeness, uniformity,
   integration and accessibility of crash data by conducting periodic quality
   metrics on their crash databases.

   Contact 
   robert.pollack@dot.gov

In California, Ms. Karow met with personnel in the FHWA California Division and with representatives of the California Highway Patrol (CHP) and the California Department



Shown left to right:

Thomas Schriber, Chief Caltrans HQ Traffic Safety Investigations Branch,
Matt Schmitz, Safety/Traffic Engineer FHWA - California Division
Cielie Karow South Africa Department of Transportation Office of Road Traffic Management
Reggie Chappelle, Chief Information Officer Information Management Division CHP
Ken Kochevar, Safety/Traffic Engineer FHWA - California Division
Not shown in photo: Wes Rutland-Brown Data Analyst, FHWA - California Division

of Transportation (Caltrans). The CHP provided information about its Statewide Integrated Traffic Records System (SWITRS), the form used to collect information at the crash scene, and the procedures for closing roads to conduct crash investigations and the compilation of many statewide statistics. Caltrans described its process of receiving data from the CHP to create its Traffic Accident Surveillance and Analysis System (TASAS), discussed how TASAS is used to generate quarterly reports of locations requiring investigation, and explained how TASAS is used to calculate expected benefit/cost ratios of proposed safety improvements.

Ms. Karow noted numerous similarities between South Africa's programs and those of the United States. She described her Department's Accident Report Form which is completed for all crashes, and Arrive Alive Quick Response Form for Culpable Homicide

Motor Vehicle Accidents for fatal crashes and its ability to provide fatality data in real-time. She also shared information about a pilot test underway to improve the process of locating crashes. Using a cell phone, the investigating officers "call in" when they arrive on the scene of a crash. The "call in" geospatially locates the incident, based on a GPS unit within the cell phone, and the coordinates of the location are directly reported into the central database record for that particular crash.

Tremendous benefits are derived through the exchange of information and knowledge sharing, both to the visiting groups and to U.S. safety personnel who meet with them. International cooperation through knowledge sharing can ultimately lead to improving road safety worldwide. +

#### **International Opportunities for Safety Exchange**

international **E** 

By Shirley Thompson, FHWA

Techniques and approaches may L differ globally for improving highway safety, but the ultimate goal is the same. All across the world reducing the number of fatalities and injuries occurring on roads and streets is a priority. Road crashes are the leading cause of death worldwide among young people between the ages of 10-24. Effective solutions to help solve this global issue are advanced through active exchange of information among countries. Recently, the FHWA's Office of Safety participated in two international activities—The World Congress on Intelligent Transport Systems and The World Road Congress. The World Congress on Intelligent Transport Systems is an international meeting and exhibition that rotates among three geographic regions (Americas, Europe, and Asia Pacific). This year it was held in Beijing, China, where different governments and organizations from around the world shared information. Jeffrey A. Lindley, Associate Administrator for FHWA Safety, participated in an executive session entitled "Global Safety" and discussed safety oriented ITS applications that address some of

the most pressing safety problems in the United States, such as run-off-road and intersection crashes and the deployment challenges for these applications. Jeff also made a presentation on using advanced technology to improve pedestrian and motorcycle safety. Next year's meeting will be held in New York City on November 16-20, 2008.

The World Road Congress, which is held every four years, is organized by the World Road Association, commonly known as PIARC, an international nonprofit organization that represents 98 countries in both developed and undeveloped parts of the world. The United States is an active member. PIARC operates technical committees that undertake studies and prepare reports and papers on various topics related to roads and road transport issues. Beth Alicandri, Director of the FHWA Office of Safety Programs, is a member of Technical Committee C3.1, Road Safety, and she participated in meetings and technical sessions which the Committee sponsored at the recent World Road Congress held in Paris, France. +

Next year's World Congress on Intelligent Transport will be held in New York City on November 16-20, 2008.

The World Road Congress, recently completed in Paris, France, is held every four years.

### Saving Lives



### **A Vital Goal**

#### **VISION**

Our Agency and Our Transportation System Are The Best in the World

#### **GOAL**

Enhance public health and safety by working toward the elimination of transportation-related deaths and injuries.

#### **FOCUS**

Improve safety performance through program delivery, technical assistance, research, training, data analysis, and public information.

The FHWA works with safety partners to heighten safety awareness within the highway community, business, industry, and travelers.

#### **PRIORITIES**

Reducing roadway departure, intersection, pedestrian, and speeding related fatalities and serious injuries.

#### **Tribal School Zone Safety**

The FHWA Office of Federal Lands Highway is pleased to announce the availability of the DVD entitled "Tribal School Zone Safety: Video & Toolkit." This is a great educational tool for school aged Native American children, as well as parents, guardians, transportation coordinators, and Tribal leaders. The DVD consists of two videos, a toolkit with education materials, a literature review, and video clips and photos. They intend to educate young children on pedestrian safety as well as making the Tribal public aware of pedestrian issues and providing resource information.

For additional information and to obtain copies of the DVD, please refer to this link: <a href="http://www.fhwa.dot.gov/flh/safetyvideo.htm">http://www.fhwa.dot.gov/flh/safetyvideo.htm</a>

You may also contact Chimai Ngo, FHWA Office of Federal Lands Highway, email: Chimai.Ngo@dot.gov +



#### REVISED – Railroad-Highway Grade Crossing Handbook


The FHWA Office of Safety completed the Railroad-Highway Grade Crossing Handbook – Revised Second Edition. This

handbook supersedes
the Railroad-Highway
Grade Crossing
Handbook, published
in September 1986.
This update includes a
compendium of materials
that were included in the
previous version of the
handbook, supplemented
with new information
and regulations that

were available at the time of the update. Updates were drawn from the current versions of relevant legislation, policy memorandum, Federal Register notices, and regulatory actions, such as SAFETEA-LU, Federal Railroad Administration (FRA) train horn rule, 03 Edition of MUTCD, etc.

The purpose of the Railroad-**Highway Grade Crossing** Handbook - Revised Second Edition is to provide a single reference document on prevalent and best practices, as well as adopted standards relative to highway-rail grade crossings. The handbook provides general information on highway-rail crossings, characteristics of the crossing environment and users, and the physical and operational improvements that can be made at highway-rail grade crossings to enhance the safety and operation

of both highway and rail traffic over crossing intersections. The guidelines and alternative improvements presented in this handbook are primarily those that have proved effective and are accepted nationwide.



The Handbook has been distributed to FHWA Division Offices, Resource Centers, State and local DOTs, and our safety partners such as Operation Lifesaver, Inc. (OLI) and AAR (Association of American Railroads). Copies of the

Handbook have been requested by universities, States, and the general public. Copies of the Handbook can be requested through the FHWA's Report Center at no cost to our safety partners, or purchased through NTIS at a cost of \$69 per paper copy and \$26.5 per microfiche. You can contact NTIS through the following options:

Phone Orders: 1.800.553.6847 (703.605.6000) Mon-Fri 8am-6pm

Fax: 703.605.6900 Email: orders@ntis.gov

Mail: NTIS, 5285 Port Royal Rd.,

Springfield VA 22161

You may also review the Handbook online at: <a href="http://safety.fhwa.dot.gov/xings/07010/index.htm">http://safety.fhwa.dot.gov/xings/07010/index.htm</a> in HTML format.

If you should need further assistance, please contact: Guan Xu.

email: Guan.Xu@dot.gov +



### Highway Safety Workforce Development Update NHTSA/FHWA Coordination

#### Core Competencies for Highway Safety Professionals

Research
Results Digest
302 presents
five core
competencies
for highway
safety
professionals
practicing in
any mode or



specialty, supported by 37 learning objectives. Specialists may have or require additional competencies in their own field or organization. The competencies were developed by the Transportation Research Board (TRB) Subcommittee for Highway Safety Workforce Development, representing the National Highway Transportation Safety Administration (NHTSA), Federal Highway Administration (FHWA), Governor Highway Safety Association (GHSA), American Automobile Association (AAA), professional associations, and academia. The competencies may be used to assess individual abilities, determine workforce requirements, develop curricula, assess course materials, target professional development, and provide cross training. The authors, Paul Jovanis and Frank Gross, also identify that few if any universities offer much training in highway safety, in either civil engineering or public health. For more information, please contact: Charles Niessner, TRB at: CNiessner@nas.edu

## Professional Development: Safety 101 Modules

Agencies specifically responsible for highway safety should also demand competence in this core area. To address the needs of existing highway safety professionals and new hires—who may be skilled in specific areas, but not trained in all fundamentals, shorter professional development opportunities are needed. The Institute of Transportation Engineers (ITE) is developing a series of Safety 101 modules to address the core competencies. The series will be developed and disseminated with help from a variety of partners for a variety of audiences. The National Highway Institute (NHI) is working with ITE to ensure the resulting product will also be usable as Highway Safety Fundamentals course for the safety community. The kickoff meeting was held November 14, 2007. For more information, please contact Ed Stolloff, ITE at: estollof@ite.org

#### **FHWA-NHTSA Cross Training**

We hope that a Highway Safety Fundamentals course can be the foundation for a series of NHI and Transportation Safety Institute (TSI) courses recommended to federal employees for cross training. NHI is already looking to recommend a series of existing NHI courses for a "certificate of completion" program, and Ben Gribbon, of FHWA Safety is mapping a series of courses and projects that can assist transportation safety professionals.

#### Policy Recommendations

A TRB Special Committee for a Study of Supply and Demand for Highway Safety Professionals in the Public Sector



has completed Special Report 289 – Building the Road Safety Profession in the Public Sector. The report indicates that the lack of professional recognition and comprehensive road safety education and training opportunities threatens the ability of agencies to build the knowledgeable and skilled road safety workforce needed to make safety advances. To address this need, the report recommends that AASHTO & GHSA forge a broadbased alliance of public, private, and educational organizations to champion the road safety profession. Please contact Tom Menzies, TRB at: TMENZIES@nas.edu for more information on this subject. In addition, the AASHTO Standing Committee on Highway Traffic Safety (SCOHTS) has recommended a specific NCHRP project to address these results, starting with a Safety Workforce Summit. Please contact Ben Gribbon, FHWA at: ben.gribbon@dot.gov for more information on this subject. +



COOPERATIVE HIGHWAY RESEARCH PROGRAM

#### **Crash Reduction Factors**


Desktop Reference and Issue Briefs

By: Clayton Chen and Karen Yunk, FHWA

Recently, the Federal Highway
Administration (FHWA) published
a "Desktop Reference for Crash
Reduction Factors" and supplemental
"Toolbox of Countermeasures" for
intersection, pedestrian and roadway
departure crashes. This article
describes crash reduction factors and
their potential uses, and provides
additional information related to
the use of these recently released
resources.

### What is a Crash Reduction Factor (CRF)?

A CRF is the percentage crash reduction that might be expected after implementing a given countermeasure at a specific site. However, in some cases the CRF may be negative, indicating that the implementation of a countermeasure is expected to lead to a percentage increase in crashes. For example, if a county chose to install cameras to detect red-light running, they might expect a 25% reduction in right angle crashes, but a 15% increase in rear end crashes.



### What are the benefits of using CRF's?

CRF's provide a quick way for transportation agencies to estimate crash reductions associated with highway safety improvements. For example, traffic engineers and other transportation professionals can use the information contained in these documents when asking the following types of question:

- Which countermeasures might be considered at the signalized intersection of Maple and Elm streets, an intersection experiencing a high number of total crashes and left-turn crashes?
- What change in the number of total crashes and left-turn crashes can be expected with the implementation of the various countermeasures?

Many States and local jurisdictions use CRF's to make programplanning decisions about implementing specific treatments and/or to quickly determine benefits of particular treatment.

#### A word of caution


The CRFs presented in the Desktop Reference are a compilation of all the known CRF information available to date; whereas, the CRF's contained in the "Toolbox of Countermeasures" for intersection, pedestrian and roadway departure crashes contain the "best" available information on countermeasure effectiveness in terms of CRF's.

A CRF should be regarded as a generic estimate of the effectiveness of a countermeasure. The estimate is a useful guide, but it remains necessary to apply engineering judgment and to consider site-specific environmental, traffic volume, traffic mix, geometric, and operational conditions which will affect the safety impact of a countermeasure. The user must ensure that a countermeasure applies to the particular conditions being considered.

#### Next steps

The CRFs in this Desktop Reference may be periodically updated as new information becomes available. Therefore, we strongly encourage users to provide their feedback related to concerns or conflicts with current documents; clarifications of existing documents; and new ideas or countermeasures for the next release.

For more information, contact: Karen Yunk, P.E., FHWA at: 609-637-4207 or email: karen.yunk@fhwa.dot.gov +



The installation of centerline rumble strips on a two-lane roadway can potentially show a 14% reduction in all crashes and a 55% percent reduction in head-on crashes.



The installation of pedestrian countdown signals can potentially decrease pedestrian fatal and injury crashes by 25%.

### Calendar 🕂

# Conferences / Events / Meetings 2007

Dates	Location	Event	
December 15-31	NATIONAL	Drunk Driving. Over the Limit. Under Arrest. National Crackdown http://www.stopimpaireddriving.org/	DRUNK DRIVING DRUNK DRIVING OVER THE LIMIT. UNDER ARREST. Cops are cracking down.

#### 2008

Jan 9-12	Arlington, VA	NCUTCD Annual Meeting <a href="http://www.ncutcd.org/meetings-200801.shtml">http://www.ncutcd.org/meetings-200801.shtml</a>	
Jan 13-17	Washington, DC	TRB 87th Annual Meeting http://www.trb.org/meeting/	
Feb 8-12	New Orleans, LA	ATSSA's 38th Annual Convention & Traffic Expo http://www.atssa.com/cs/atssa-2008-traffic-expo	
Mar 30-Apr 2	Miami, FL	ITE 2008 Technical Conference and Exhibit <a href="http://www.ite.org/meetcon/index.asp">http://www.ite.org/meetcon/index.asp</a>	
Apr 2-3	Miami, FL	AASHTO Standing Committee on Highway Traffic Safety <a href="http://www.transportation.org/meetings/159.aspx">http://www.transportation.org/meetings/159.aspx</a>	
Apr 7-11	NATIONAL	National Work Zone Awareness Week (NWZAW) Visit the website below for more details <a href="http://safety.fhwa.dot.gov/wz/wz_awareness.htm">http://safety.fhwa.dot.gov/wz/wz_awareness.htm</a>	
Apr 13-15	Portland, OR	Lifesavers National Conference <a href="http://www.lifesaversconference.org/">http://www.lifesaversconference.org/</a>	
Apr 18-23	Portland, OR	National Association of Counties & Engineers (NACE) <a href="http://www.countyengineers.org/">http://www.countyengineers.org/</a>	
May 5-9	Branson, MO	AASHTO Spring Meeting <a href="http://www.transportation.org/">http://www.transportation.org/</a>	