

Executive Summary



April 30, 2004 068510011

Copyright © 2004 by Texas Department of Transportation. All rights reserved.





TABLE OF CONTENTS

EXECUTIVE SUMMARY

PROJECT APPROACH	1
OVERVIEW OF THE BRAZOS VALLEY REGION	2
BRAZOS VALLEY REGION STAKEHOLDERS	4
BRAZOS VALLEY REGIONAL ITS ARCHITECTURE	5
Inventory and Needs in the Region	5
Market Packages	7
Interconnects, Interfaces, and Standards	8
Operational Concept and Scenarios	12
Agreements	13
ITS Architecture Documentation	13
BRAZOS VALLEY REGIONAL ITS DEPLOYMENT PLAN	14
Prioritized Market Packages	14
ITS Project Recommendations for the Brazos Valley Region	
MAINTAINING THE REGIONAL ITS ARCHITECTURE AND DEPLOYMENT PLAN	22
MEMORANDUM OF UNDERSTANDING	23





TABLE OF CONTENTS

EXECUTIVE SUMMARY

LIST OF FIGURES

Figure 1 – Brazos Valley Regional ITS Architecture and Deployment Plan Development	
Process	1
Figure 2 – Brazos Valley Region Map	3
Figure 3 – Brazos Valley Regional System Interconnect Diagram	
Figure 4 – Brazos Valley Surface Street Control Customized Market Package	10
Figure 5 – TxDOT Bryan District Traffic Signals Interfaces	11
Figure 6 - TxDOT Bryan District Office to TranStar and Other Texas Region TMCs Architec	ture
Flows	12

LIST OF TABLES

Table 1 – Brazos Valley Region: Summary of ITS Needs	6
Table 2 – Summary of Prioritized Market Packages for the Brazos Valley Region	. 15
Table 3 – Recommended ITS Projects for the Brazos Valley Region	. 17



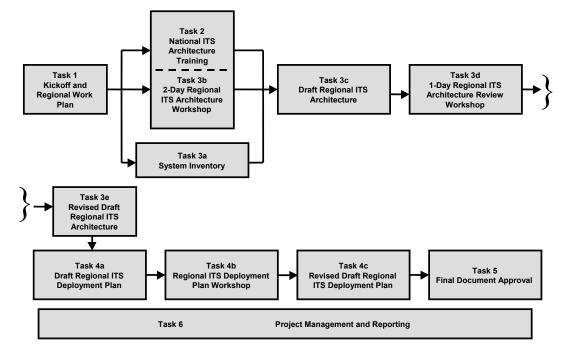


PROJECT APPROACH

The Federal Highway Administration (FHWA) issued a final rule to implement Section 5206(e) of the Transportation Equity Act for the 21st Century (TEA-21) in January of 2001. This final rule requires that Intelligent Transportation System (ITS) projects funded through the Highway Trust Fund conform to the National ITS Architecture and applicable standards. FHWA has further established a deadline of April 2005 for regions to have an ITS architecture in place.

To meet these requirements and ensure future federal funding eligibility for ITS, the Texas Department of Transportation (TxDOT) initiated the development of regional ITS architectures and deployment plans throughout the State of Texas. There are several metropolitan areas in the state that already have ITS architectures in place or under development. The focus of the State of Texas Regional ITS Architectures and Deployment Plans program is to develop architectures in those areas outside of the Austin, Houston, Dallas, Fort Worth, and San Antonio Regions. TxDOT expanded upon the ITS architecture requirements outlined in the FHWA Final Rule, and included an ITS deployment plan as part of the Regional efforts. The regional ITS architecture provides a framework for ITS systems, services, integration, and interoperability, and the regional ITS deployment plan identifies specific projects and timeframes for ITS implementation to support the vision developed by stakeholders in the architecture.

TxDOT's process for developing the regional ITS architectures and deployment plans followed a consensus-based approach to meeting the requirements in the FHWA Final Rule and supporting guidelines. This process was further tailored to meet the specific multi-agency needs of these Regional plans, and was structured around stakeholder input and involvement. The addition of an ITS deployment plan provides for a tangible road map for regional ITS deployment and integration. **Figure 1** shows the development process for each of the State of Texas Regional ITS Architectures and Deployment Plans.









OVERVIEW OF THE BRAZOS VALLEY REGION

The Brazos Valley Region is located in central Texas, and is bordered by the TxDOT Waco and Dallas Districts to the north, the TxDOT Austin District to the west, the TxDOT Tyler and Lufkin Districts to the east, and the TxDOT Yoakum and Houston Districts to the south. For the Brazos Valley Regional ITS Architecture and Deployment Plan, the study area included all ten counties that comprise the TxDOT Bryan District. **Figure 2** illustrates the Regional boundaries.

The Brazos Valley Region has an extensive transportation infrastructure. The primary roadway facilities include I-45, US-77, US-79, US-190, US-290, SH-6, and SH-105.

I-45 is a north-south, divided interstate highway. The effective operation of this highway is critical to the movement of goods and people through the State of Texas. I-45 extends from Galveston on the Texas Gulf Coast to Dallas. Blockages along I-45 can have serious implications for drive-time for commercial vehicles and motorists alike due to the lack of obvious alternate routes. Knowing the road and travel conditions within this transportation corridor and having the ability to disseminate this information to motorists are important elements for this project. For example, if I-45 has been closed due to a major incident or weather, and motorists are informed of the closure in advance, they can alter their travel plans with an alternate route or wait to begin their travels.

In addition to roadway infrastructure, the Easterwood Airport serves as the commercial airport for the Brazos Valley Region.



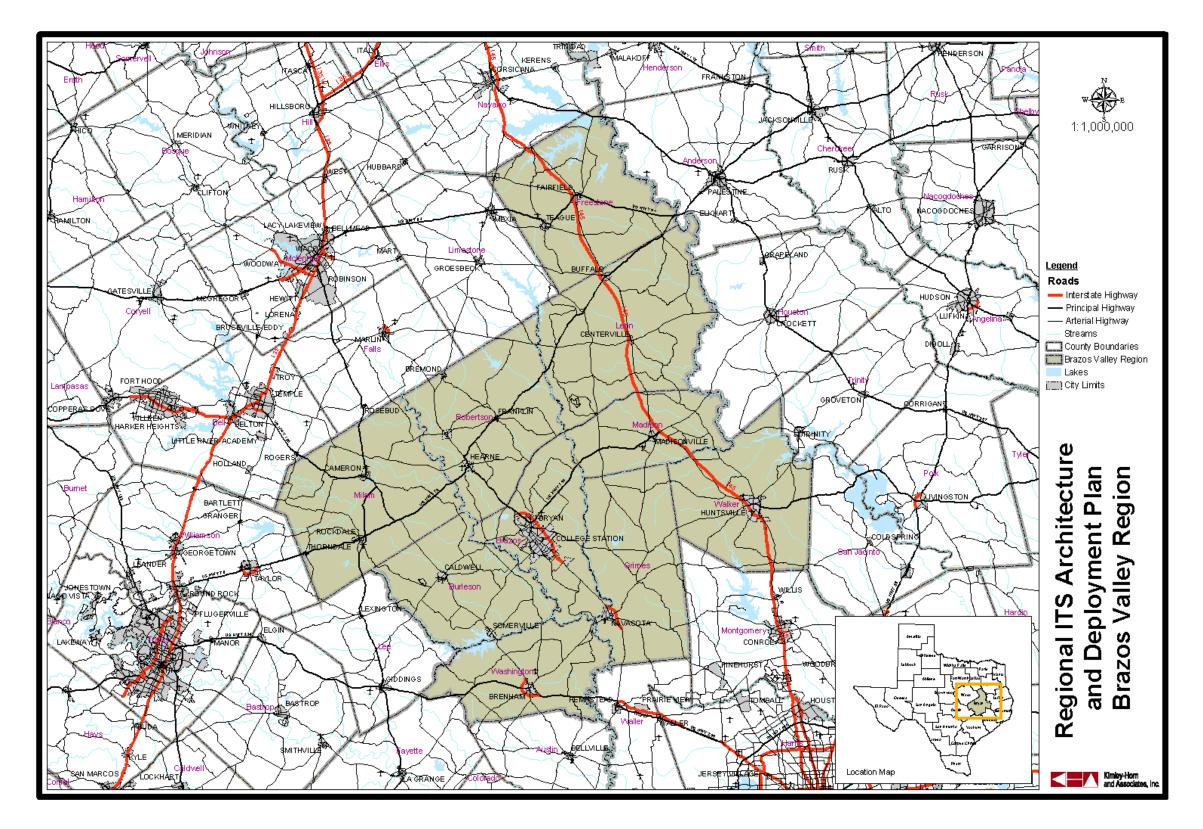


Figure 2 – Brazos Valley Region Map







BRAZOS VALLEY REGION STAKEHOLDERS

Involving a range of perspectives in the development of a regional ITS architecture and deployment plan, and obtaining consensus on the vision and recommendations are key components to the process. Stakeholders from throughout the Brazos Valley Region and neighboring Regions participated in the development of the Brazos Valley Regional ITS Architecture and Deployment Plan. Key participants included representatives from TxDOT, the City of College Station, City of Bryan, Brazos County, Metropolitan Planning Organization, and Council of Governments. These stakeholders provided input and review at key steps in the development process, including a project kick-off meeting, architecture development and review workshops, a deployment plan workshop, and review of the final project documentation.

Brazos Valley Region stakeholders included:

- Blinn College Police Department;
- Brazos County;
- Brazos Transit;
- Brazos Valley Council of Governments;
- Bryan/College Station Chamber of Commerce;
- Bryan/College Station Metropolitan Planning Organization (MPO);
- City of Bryan;
- City of College Station;
- City of Huntsville;
- College Station Independent School District;
- Easterwood Airport;
- Sam Houston State University;
- Texas A&M University;
- Texas Transportation Institute;
- TxDOT Bryan District; and
- TxDOT Traffic Operations Division (Austin).





BRAZOS VALLEY REGIONAL ITS ARCHITECTURE

The process for developing the Regional ITS Architecture for the Brazos Valley Region included several key steps:

- Preparing an inventory of planned and existing systems in the Region;
- Identifying needs in the Region that could be addressed by ITS deployment or integration;
- Customizing and prioritizing market packages to address the specific needs and services identified by stakeholders;
- Developing interconnects and interfaces for system elements to map out data flows and agency links;
- Preparing an operational concept to illustrate how the systems, components, and agencies will be integrated and function as a result of the architecture framework;
- Identifying high-level functional requirements;
- Identifying standards that could be applicable to the Brazos Valley Region; and
- Outlining potential agreements that would be needed to facilitate information or resource sharing as a result of ITS implementation.

Inventory and Needs in the Region

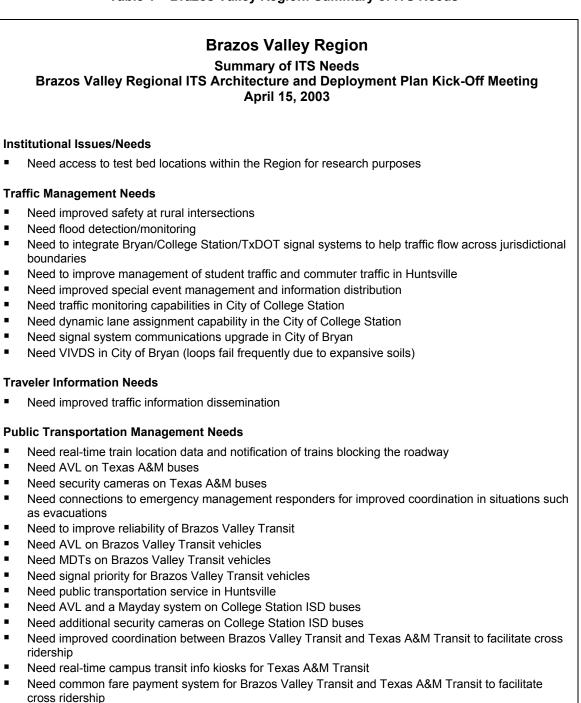
The Brazos Valley Regional ITS Architecture began with a project kick-off meeting in April of 2003. At that meeting, stakeholders provided information about existing and planned ITS elements in the Region. A diverse range of needs were identified by stakeholders who attended. The highest priority needs focused on improving traveler information (particularly for closures of major routes), incident management, and enhancing coordination and communication among local and state agencies within the Region as well as with neighboring TxDOT Districts. The inventory of planned and existing ITS infrastructure provided the basis for the architecture development. Needs that could be addressed by ITS technologies guided the selection of market packages, data flows, and integration requirements.

The needs identified by the Brazos Valley Region stakeholders were categorized into functional areas, and are shown in **Table 1**.





Table 1 – Brazos Valley Region: Summary of ITS Needs



Commercial Vehicle Operations Needs

Need improved truck routing in Huntsville





Table 1 – Brazos Valley Region: Summary of ITS Needs (continued)

Emergency Management Needs

- Need inter-regional communications connections to improve coordination when receiving evacuees from other regions
- Need common radio frequency for Bryan Police, College Station Police, DPS and the Sheriff's Department
- Need CAD system integration
- Need automated call-out system with coverage in College Station
- Need AVL on police, fire, EMS and large equipment for the City of College Station and the City of Bryan

Archived Data Management Needs

- Need improved data collection from rural areas for COG analysis (traffic counts, roadway hazards)
- Need traffic count information for off-system roadways in College Station

Maintenance and Construction Management Needs

- Need ice detection and notification for improved maintenance response
- Need improved construction information available to local businesses

Market Packages

A 2-Day ITS Architecture Workshop was held in College Station in June 2003. At this workshop, stakeholders were provided with architecture training that included background information about the National ITS Architecture and the process that would be used to develop the Brazos Valley Regional ITS Architecture.

The next step in developing the Brazos Valley Regional ITS Architecture was to identify the services that would be needed to address the stakeholder needs. In the National ITS Architecture, services are referred to as market packages. Market packages may include several stakeholders and elements that work together to provide a service in the Region. Examples of market packages from the National ITS Architecture include Network Surveillance, Traffic Information Dissemination, and Transit Vehicle Tracking. There are currently a total of 75 market packages identified in the National ITS Architecture.

At the 2-Day ITS Architecture Workshop, stakeholders selected the market packages that corresponded to the desired services and functions identified for the Region, and then customized these market packages. They included services and functions such as Network Surveillance, Traffic Information Dissemination, and Emergency Response as well as market packages to address coordination needs, including an Incident Management System and Regional Traffic Control and Coordination. Because market packages are groups of services and functions, they can be deployed incrementally and over time. Of the 75 market packages in the National ITS Architecture, stakeholders identified 35 as being applicable to the Brazos Valley Region. A 36th market package, Emergency Evacuation by Transit, which does not currently exist in the National ITS Architecture, was created for the Brazos Valley Region to address the needs of stakeholders.





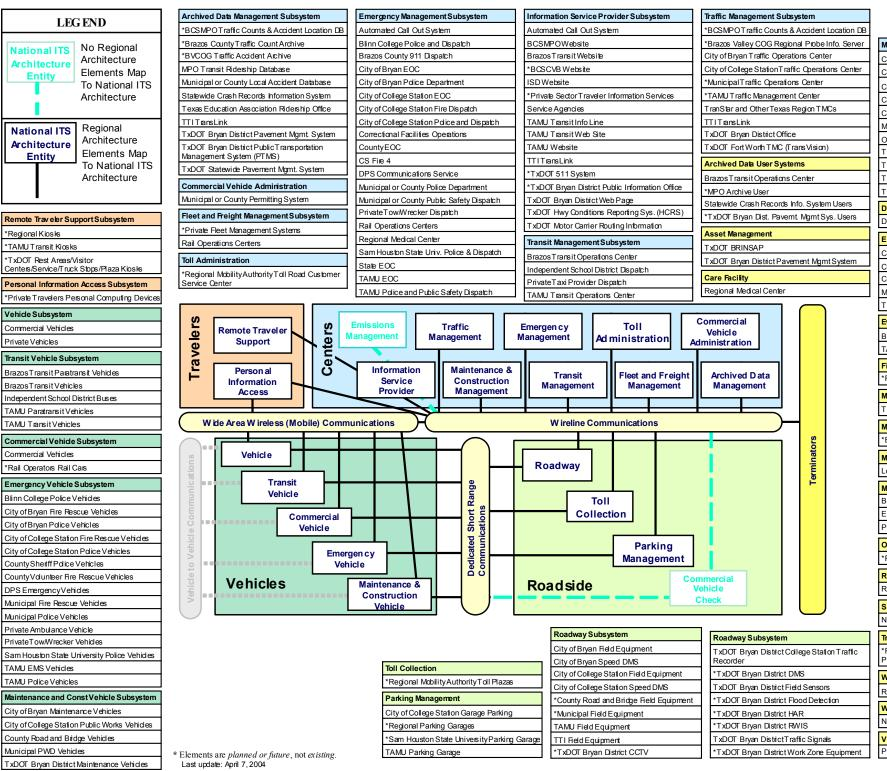
Interconnects, Interfaces, and Standards

Stakeholders also began the process of mapping existing and planned ITS elements in Brazos Valley to the subsystems in the National ITS Architecture. These elements included agencies, systems, and essentially all of the ITS components in the Region. Subsystems are the highest level building blocks of the physical architecture, and the National ITS Architecture groups them into four major classes: Centers, Roadside, Vehicles, and Travelers. This mapping resulted in an interconnect diagram for the Brazos Valley Region, which is shown in **Figure 3** on the following page. This architecture diagram, also referred to as the "sausage diagram" shows the relationship of existing, planned, and future systems in the Brazos Valley Region.

The market packages in the National ITS Architecture were customized to reflect the unique systems, subsystems, and terminators in the Brazos Valley Region. Each market package was shown graphically, with the market package name, Brazos Valley Region specific element, and the unique agency and system identifiers within the subsystems and terminators.

Figure 4 is an example of an ATMS market package for Surface Street Control that has been customized for the Brazos Valley Region. This market package shows the two subsystems, Traffic Management and Roadway, and the associated entities (TxDOT Bryan District Traffic Signals, TxDOT Bryan District Field Sensors, etc.) for both the TxDOT Bryan District signal system and other municipal traffic signal systems in the Region. Data flows between the subsystems indicate what information is being shared. The solid data flow lines in this market package indicate existing information flows and the dashed lines indicate planned or future flows. All of the Brazos Valley Region market package diagrams are included in the Regional ITS Architecture report.









laintenance & Construction Management
City of Bryan Road Maintenance Department
City of Bryan Signal Shop
City of College Stat. Public Works-Streets Div.
City of College Station Signal Shop
County Road and Bildge Maintenance Office
/unicipal Public Works Department
OtherTxDOT District Maintenance Sections
xDOT Bryan District Area Engineers Office
xDOT Bryan District Maintenance Sections
xDOT Bryan District Signal Shop
xDOT Hwy Conditions Reporting Sys (HCRS)
)river
Driver
quipment Repair Facility
City of Bryan Maintenance Facility
City of College Station Maintenance Facility
County Road and Birdge Equipment Repair
Aunicipal Maintenance Facility
xDOT Bryan District Shop
ventPromoters
ryan College Sta. Convention Visitors Bureau
AMU Special Event Promoters
inancial Institution
Financial Institution
laintenance & Construction Admin. System
antenance a const aston Admin. Oystem
xDOT Brvan District Area Engineers Office
xDOT Bryan District Area Engineers Office
lap Update Provider
lap Update Provider
lap Update Provider Brazos Valley COG GIS
fap Update Provider Brazos Valley COG GIS fedia ocal Print and Broadcast Media
tap Update Provider Brazos Valley COG GIS fedia
Tap Update Provider Brazos Valley COG GIS fedia ocal Print and Broadcast Media fultimodal Transportation Service Provider
Image State
Iap Update Provider Brazos Valley COG GIS Iedia ocal Print and Broadcast Media Iultimodal Transportation Service Provider Iryan Intercity Bus Depot :asterwood Airport 'assenger Rail
Iap Update Provider Brazos Valley COG GIS Iedia ocal Print and Broadcast Media Iultimodal Transportation Service Provider Iryan Intercity Bus Depot asterwood Airport 'assenger Rail Other Parking
Itap Update Provider Brazos Valley COG GIS Iedia ocal Print and Broadcast Media Autimodal Transportation Service Provider Aryan Intercity Bus Depot isasterwood Airport Passenger Rail Other Parking Regional Parking Reconclination Network
Iap Update Provider Brazos Valley COG GIS Iedia ocal Print and Broadcast Media Iultimodal Transportation Service Provider Iryan Intercity Bus Depot asterwood Airport 'assenger Rail Other Parking
Itap Update Provider Brazos Valley COG GIS Iedia ocal Print and Broadcast Media Autimodal Transportation Service Provider Aryan Intercity Bus Depot isasterwood Airport Passenger Rail Other Parking Regional Parking Reconclination Network
Iap Update Provider Brazos Valley COG GIS Iedia ocal Print and Broadcast Media Autimodal Transportation Service Provider Autimodal Transportation Service Provider Autimodal Transportation Service Provider Automodal Transportation Network Automodal Transportation Service Provider Automodal Transportation Service Provider Automodal Transportation Service Provider Automodal Transportation Service Provider
Iap Update Provider Brazos Valley COG GIS Iedia ocal Print and Broadcast Media fultimodal Transportation Service Provider Bray Intercity Bus Depot Easterwood Airport Sesenger Rail Dther Parking Regional Parking Reconciliation Network tail Operations Rail Operations Centers
Image: Constant of the constant
Image: Constant of the second seco
Image: Constant of the constant
Image: Constraint of the second se
Image: Constraint of the second se
Image: Constant of the constant
Image: Constant State S
Image: Contract Content Contract Contract Contract Contract Co
Image: Constant State S





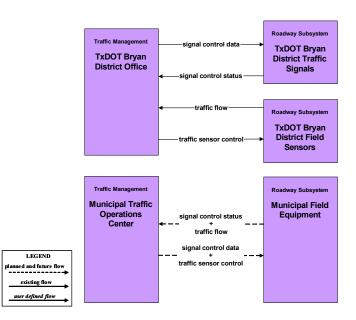


Figure 4 – Brazos Valley Surface Street Control Customized Market Package

More detailed interfaces were developed which identified the connectivity between the systems and elements. Each element identified in the ITS architecture for the Brazos Valley Region was mapped to the other elements that it must interface with. These interfaces were further defined by architecture data flows between individual elements that specify the information to be exchanged. The data flows include requests for information, alerts and messages, status requests, confirmations, and other information requirements.

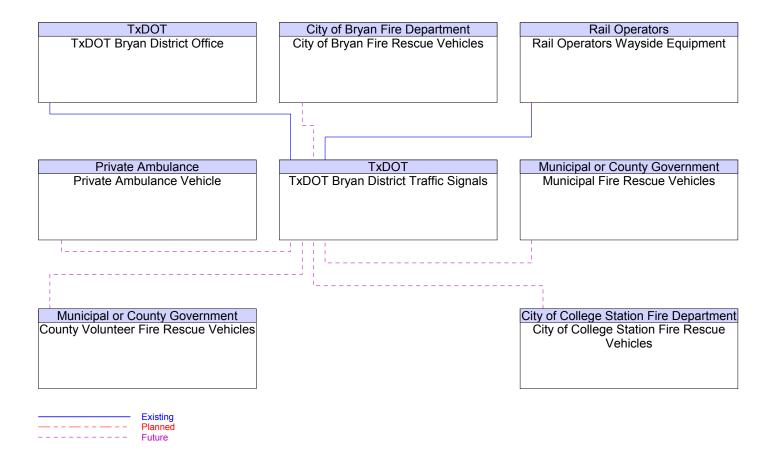
While it is important to identify the various systems and stakeholders as part of a regional ITS, a primary purpose of the architecture is to identify the connectivity between transportation systems in the Brazos Valley Region. There are 148 different elements identified as part of the Brazos Valley Regional ITS Architecture. These elements include local and state traffic management/operations centers, transit vehicles, dispatch systems, emergency management agencies, and others – essentially, all of the existing and planned physical components that contribute to a Regional ITS. Interfaces have been identified for each element in the Brazos Valley Regional ITS Architecture, and each element has been mapped to those other elements with which it must interface.

An example of one of the system interfaces is included as **Figure 5**. This graphic shows the TxDOT Bryan District traffic signals and the existing and planned interfaces with other elements throughout the Region. These interfaces are shown as existing, planned, or future. Interfaces defined as planned have funding identified, while future interfaces are desired by stakeholders but funding has not yet been identified.

Architecture flows between the subsystems and terminators define the specific information (data) that is exchanged between subsystems and terminators. Each architecture flow has one or more data flows that specify what information is exchanged and the direction of the exchange.













An example of the architecture flows between two elements is shown in **Figure 6**. In this interface, the flows between the TxDOT Bryan District Office and TranStar and Other Texas Region TMCs show information that must go from the Bryan District Office to other Texas TMCs, as well as information that the District Office needs from devices. Similar to the interfaces, architecture flows also are defined as existing, planned, or future. All of the architecture flows between elements have been included on the project website.

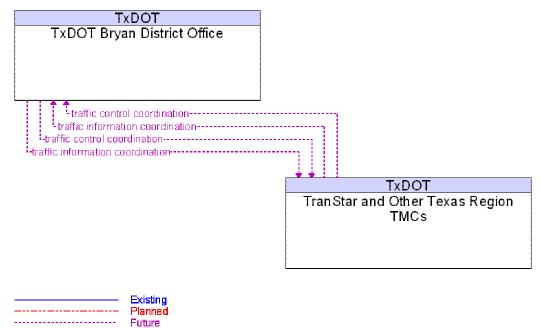


Figure 6 – TxDOT Bryan District Office to TranStar and Other Texas Region TMCs Architecture Flows

With the required interfaces and interconnections identified, standards that could potentially be applied to the Brazos Valley Region were identified. Standards are an important tool that will allow efficient implementation of the elements in the Brazos Valley Regional ITS Architecture over time. They facilitate deployment of interoperable systems at local, regional, and national levels without impeding innovation as technology advances, vendors change, and as new approaches evolve.

Operational Concept and Scenarios

An operational concept for the Brazos Valley Region was developed as part of the architecture process to illustrate how systems, components, and agencies will be integrated and function as a result of the framework provided by the Regional ITS Architecture. For the Brazos Valley Region, two concepts were illustrated. The first describes how ITS technologies could be used to manage a HAZMAT spill in the Region. The operational concept shows how through enhanced coordination and real-time travel information agencies are able to better coordinate traffic detours among traffic management and public safety. The second scenario describes an ice storm. In this scenario, ITS technologies are used to rapidly detect the formation of ice on roadways, and assist transportation agencies in implementing strategies to divert traffic, inform motorists, and coordinate with emergency response crews.





Agreements

Interfaces and data flows among public and private entities in the Brazos Valley Region will require agreements among agencies that establish parameters for sharing agency information to support traffic and incident management, provide traveler information, and perform other functions identified in the Regional ITS Architecture. Recommended projects will result in systems and interfaces that will require inter-agency agreements, both public and private, to facilitate the exchange of information.

There are several existing agreements in place in the Brazos Valley Region for signal control, communications resource sharing, and ITS integration. The City of College Station and the City of Bryan each have signal maintenance agreements with the TxDOT Bryan District. The City of College Station also has an agreement with Texas A&M University for the interconnect of City of College Station and Texas A&M fiber optic cable for the purpose of data sharing. There are several additional agreements between local agencies to work together in the implementation of ITS technologies in the Region as well as an agreement that provided the support for this ITS architecture planning project. These agreements have been included in Appendix C of the Brazos Valley Regional ITS Architecture document. With the implementation of ITS technologies, integration of systems from one or more agencies, and the anticipated level of information exchange identified in the architecture, it is likely that additional agreements will be needed.

The following is a list of potential agreements for the Brazos Valley Region based on the interfaces identified in the Regional ITS Architecture and recommended ITS projects in the Deployment Plan:

- Data sharing and usage agreements among public agencies;
- Data sharing and usage agreements among public and private media and information service providers;
- Shared video monitoring agreements between TxDOT and public safety agencies;
- Mutual aid agreements among public sector agencies, primarily fire, police, emergency services, DPS, and TxDOT; and
- Joint operations/shared control agreements between TxDOT, City of Bryan, City of College Station, and possibly DPS.

It is important to note that as ITS services and systems are implemented in the Region, part of the planning and review process for those projects should include a review of potential agreements that would be needed for implementation or operations.

ITS Architecture Documentation

The Regional ITS Architecture for the Brazos Valley Region is documented in a final report. Stakeholders were brought together to review the Regional ITS Architecture and provide feedback. The final report was not prepared until after completion of the Brazos Valley Regional ITS Deployment Plan, to allow for modifications based on information and input received for the ITS Deployment Plan recommendations.

A website with all of the Regional ITS Architectures also was maintained. The website allowed stakeholders to review the architecture and provide comments directly to the project team through the website. At the time this report was published, the Brazos Valley Regional ITS Architecture





website was being hosted at www.consystec.com. The site can be accessed by selecting the link to Texas, and then the link to Brazos Valley. TxDOT plans to permanently host the site in the future at www.dot.state.tx.us/trf/its.

BRAZOS VALLEY REGIONAL ITS DEPLOYMENT PLAN

Although development of an ITS deployment plan was not required by the FHWA Final Rule for the architecture, the Final Rule does request a sequence of projects required for implementation. Capitalizing on the momentum and interagency dialogue established during the development of the Brazos Valley Regional ITS Architecture, TxDOT chose to expand on the project sequence requirement to develop a formal ITS deployment plan for the Region.

The Brazos Valley Regional ITS Architecture provided the framework and prioritized the key functions and services desired by stakeholders in the Region. The Brazos Valley ITS Deployment Plan builds on the architecture by prioritizing market packages, outlining specific ITS project recommendations and strategies for the Region, and identifying deployment timeframes so that the recommended projects and strategies can be implemented over time. Agency responsibilities for implementing and operating the systems also are a key component of the ITS Deployment Plan.

Prioritized Market Packages

Market packages for the Brazos Valley Region previously identified as part of the architecture were categorized into high, medium, and low priorities by stakeholders. The market package prioritization was a key factor in developing recommendations for ITS deployment and integration in the Brazos Valley Region. These priorities identified the key needs and services that are desired in the Region, as well as the interfaces that need to be established to provide integrated functionality and establish communication between elements.

It is important to note that the high, medium, and low priorities were not directly related to anticipated deployment timeframes (such as 5, 10, or 20 year deployment horizon). For example, a market package can be a high priority, but because of funding or prerequisite project requirements, it might not be feasible for deployment for several years. Maturity and availability of technology was another factor for prioritizing the market packages. Because market packages often represent groups of technologies or services to deliver a particular functionality, certain components of the market package could be identified as a high priority or existing capability, while other components would have a lower priority. Other considerations included whether or not the market package was better suited for deployment and operations by the private sector rather than public agencies in the Region.

Table 2 shows the prioritization of the selected market packages for the Brazos Valley Region. The majority of these market packages fall into the high priority category. This category also includes market packages (or portions of market packages) that are already deployed in the Brazos Valley Region, such as surface street control and traffic information dissemination.





Table 2 – Summary of Prioritized Market Packages for the Brazos Valley Region

High Priority	Medium Priority	Low Priority
 Network Surveillance 	Parking Facility Management	 Probe Surveillance
 Surface Street Control 	 Reversible Lane 	 Electronic Toll Collection
 Traffic Information Dissemination 	Management Speed Monitoring	 Emergency Evacuation by Transit
 Regional Traffic Control 	Road Weather Data	Maintenance and
 Incident Management System 	Collection Weather Information 	Construction Vehicle Tracking
 Standard Railroad Grade Crossing 	Processing and DistributionRoadway Maintenance and	 Maintenance and Construction Vehicle Maintenance
 Railroad Operations Coordination 	Construction Work Zone Management 	 Work Zone Safety Monitoring
 Emergency Response 	 Maintenance and 	 CV Administrative Processes
 Emergency Routing 	Construction Activity Coordination	ISP Based Route Guidance
 Transit Vehicle Tracking 	Demand Response Transit	
 Transit Fixed-Route Operations 	Operations Transit Security 	
 Transit Passenger and Fare Management 	 Multi-Modal Coordination 	
 Transit Traveler Information 		
 HAZMAT Management 		
 Broadcast Traveler Information 		
 ITS Data Mart 		
 ITS Data Warehouse 		

Each of the prioritized market packages was assessed from the perspective of deployment status (which components, if any, were already existing in the Region), as well as any planned or additional new needs to bring the market package to the desired level of functionality in the Brazos Valley Region. Each market package analysis included:

- A brief definition of the market package (modified from the National ITS Architecture definitions);
- Any infrastructure or components from that market package that is already existing in the Brazos Valley Region;
- Agencies currently operating or maintaining systems that apply to that market package;
- Planned projects that will address some or all of the services that are contained in the market package; and
- Any additional needs to bring the market package to the desired level of deployment or functionality.





ITS Project Recommendations for the Brazos Valley Region

Using the needs, market package priorities, and any planned projects identified by the stakeholders during the architecture process, a list of recommended ITS projects for the Brazos Valley Region was developed. These projects were refined and additions and deletions were made by the Regional stakeholders at the ITS Deployment Plan Workshop in October 2003.

Recommended ITS projects for the Brazos Valley Region were categorized into short-, medium-, and long-term timeframes for programming in the 5, 10, and 20 year horizons. This was done based on current status if the project had previously been identified and planned by the Region, market package priority, and dependency on other project completions. The majority of the short term or 5-year recommendations serve as "foundation" projects to implement basic functionality, infrastructure, and interfaces, with the intent of continuing to build out those foundation projects over the 10 and 20 year timeframes. Most projects for the Brazos Valley Region are infrastructure based; however, there are some recommendations that focus more on institutional practices and interconnectivity to enhance coordination and communications.

Each recommended project for the Brazos Valley Region was included in a short-, medium-, or long-term table. These tables provided the name of the project, primary operating/implementing agency, a planning level estimate of probable cost, an indication of whether or not funding had been identified for that specific project, and an estimated project duration. Following each table, detailed descriptions of each project were developed, which also included associated market packages and any pre-requisite project requirements.

Table 3 summarizes the ITS projects recommended for the Brazos Valley Region. This summary is divided into the major program areas and subdivided by timeframe. As can be seen from this summary, the majority of the project recommendations focus on the Travel and Traffic Management category, which would implement surface street traffic management, traveler information, and inter-agency coordination elements.





Project Time Frame	Project Name	Funding Identified (Funding Agency if Applicable)
Travel and Traffic Ma	anagement	
Short Term Projects 5-year Horizon	TxDOT Advanced Traffic Management System (ATMS) Implementation	Yes (TxDOT)
	TxDOT Center-to-Center Communication (Statewide TxDOT District Communications)	Yes (TxDOT)
	TxDOT Closed Loop Signal System Expansion Phase 1	No
	TxDOT DMS	Yes (TxDOT)
	TXDOT CCTV	Yes (TxDOT)
	TxDOT Bryan TMC Expansion	No
	TxDOT Bryan TMC/Translink Communications Connection	Yes (TxDOT, TTI)
	City of Bryan Closed Loop Signal System Expansion Phase 1	No
	City of College Station Closed Loop Signal System Expansion Phase 1	No
	City of College Station Additional CCTV Cameras	No
	Texas A&M University Parking Information and Reservation System	No
	Media Liaison and Coordination	N/A
	Brazos Valley Regional ITS Telecommunications Master Plan	No
Mid Term Projects	TxDOT Closed Loop Signal System Expansion Phase 2	No
10-year Horizon	TxDOT Additional DMS	No
	TxDOT Additional CCTV	No
	Special Event Management Reversible Lane System	No
	City of Bryan Closed Loop Signal System Expansion Phase 2	No
	City of Bryan CCTV Camera Implementation	No
	City of Bryan TOC Expansion	No
	City of College Station Closed Loop Signal System Expansion Phase 2	No
	City of College Station TOC Expansion	No
	Texas A&M University Traffic Management Center	No
	City of Bryan Rail Crossing Warning System	No





Project Time Frame	Project Name	Funding Identified (Funding Agency if Applicable)
Travel and Traffic Ma	anagement (continued)	
Mid Term Projects 10-year Horizon (continued)	City of College Station Rail Crossing Warning System	No
	City of Bryan TOC/City of College Station TOC Communications Connection	No
	City of Bryan TOC/TxDOT Bryan TMC Communications Connection	No
	City of College Station TOC/TxDOT Bryan TMC Communications Connection	No
	City of Bryan TOC/Translink Communications Connection	No
	City of College Station TOC/Translink Communications Connection	No
	Municipal Closed Loop Signal System Implementation	No
	Regional 511 Advanced Traveler Information System Server	No
Long Term Projects	TxDOT Closed Loop Signal System Expansion Phase 3	No
20-year Horizon	City of Bryan Closed Loop Signal System Expansion Phase 3	No
	City of College Station Closed Loop Signal System Expansion Phase 3	No
	Municipal Closed Loop Signal System Expansion	No
	Sam Houston State University Parking Information and Reservation System	No
	Municipal TOC/TxDOT TMC Communications Connection	No
	ISP Based Route Guidance	No
Emergency Manager	nent	
Short Term Projects 5-year Horizon	DPS/TxDOT Bryan TMC Connection	No
5-year honzon	Texas A&M EOC/TxDOT Bryan TMC Connection	No
	State EOC/TxDOT Bryan TMC Communications Connection	No
	City of Bryan EOC/TxDOT Bryan TMC Connection	No
	City of College Station EOC/TxDOT Bryan TMC Connection	No
	City of Bryan Emergency Vehicle AVL	No
	City of College Station Emergency Vehicle AVL	No
	Brazos Valley Region Automated Emergency Call-Out System Expansion	Yes (Regional Emergency Management Agencies)





Project Time Frame	Project Name	Funding Identified (Funding Agency if Applicable)
Emergency Management (continued)		
Short Term Projects 5-year Horizon (continued)	Brazos County Virtual EOC	Yes (Brazos Valley COG)
	TxDOT Bryan Emergency Vehicle Signal Preemption Implementation	No
	City of Bryan Emergency Vehicle Signal Preemption Expansion	No
	City of College Station Emergency Vehicle Signal Preemption Expansion	No
Mid Term Projects 10-year Horizon	City of College Station Dispatch/City of College Station TOC Communications Connection	No
-	Brazos County 911/City of Bryan TOC Communications Connection	No
	Brazos County 911/TxDOT Bryan TMC Communications Connection	No
	Computer Aided Dispatch Upgrade and Regional Integration	No
	Other Brazos Valley COG Counties Virtual EOCs	No
	Sam Houston State University Parking Management Enforcement and Security System	No
Long Term Projects 20-year Horizon	Municipal Traffic Signal Preemption	No
	Municipal/County EOC/TxDOT Bryan TMC Communications Connection	No
Maintenance and Co	nstruction Management	
Short Term Projects 5-year Horizon	TxDOT HCRS Enhancement	Yes (TxDOT Statewide)
Mid Term Projects	TxDOT RWIS Stations	No
10-year Horizon	TxDOT Portable DMS	No
	City of Bryan Portable DMS	No
	City of College Station Portable DMS	No
	City of College Station Maintenance Vehicle and Equipment AVL	No
Long Term Projects	TxDOT Additional RWIS Stations	No
20-year Horizon	TxDOT Work Zone Safety Monitoring	No
	Municipal/County Maintenance and Construction Vehicle AVL	No
	TxDOT Bryan Maintenance and Construction Vehicle AVL	No
	City of Bryan Maintenance and Construction Vehicle AVL	No





Project Time Frame	Project Name	Funding Identified (Funding Agency if Applicable)
Public Transportatio	n Management	
Short Term Projects 5-year Horizon	Regional Traveler Card	No
	Brazos Transit/Texas A&M Transit Communication Connection	No
	Brazos Transit AVL and Mobile Data Terminals	Yes (Brazos Transit)
	Texas A&M Transit Computer Aided Dispatch (CAD)	No
	Texas A&M Transit AVL and Mobile Data Terminals	No
	Texas A&M Transit Web-based Ride Scheduling and Travel Data	No
	Brazos Transit/TxDOT Bryan District Communications Connection	No
	Brazos Transit Web-based Ride Scheduling and Travel Data Phase 1	No
Mid Term Projects 10-year Horizon	Brazos Transit/City of Bryan TOC Communications Connection	No
	Brazos Transit/City of College Station TOC Communications Connection	No
	Brazos Transit Web-based Ride Scheduling and Travel Data Phase 2	No
	Texas A&M Transit/City of College Station TOC Communications Connection	No
	Texas A&M Transit/Translink Communications Connection	No
	Texas A&M Transit Real-time Bus Information Travel Kiosks	No
	Brazos Transit Real-time Bus Information Travel Kiosks	No
	College Station ISD AVL	No
	College Station ISD On-board Transit Security System	No
Long Term Projects	Brazos Transit Automatic Passenger Counters	No
20-year Horizon	Texas A&M Transit/City of Bryan TOC Communications Connection	No
	Texas A&M Transit On-board Transit Security Cameras	No
	Brazos Transit/Municipal TOC Communications Connection	No





Project Time Frame	Project Name	Funding Identified (Funding Agency if Applicable)	
Commercial Vehicle	Commercial Vehicle Operations		
Short Term Projects 5-year Horizon	HAZMAT Incident Notification System	No	
	HAZMAT Rail Incident Notification System	No	
Mid Term Projects 10-year Horizon	N/A	N/A	
Long Term Projects 20-year Horizon	N/A	N/A	
Archived Data			
Short Term Projects 5-year Horizon	Brazos Valley COG ITS Data Warehouse	No	
	MPO Data Warehouse	No	
	Translink ITS Data Warehouse	No	
Mid Term Projects 10-year Horizon	N/A	N/A	
Long Term Projects 20-year Horizon	N/A	N/A	





MAINTAINING THE REGIONAL ITS ARCHITECTURE AND DEPLOYMENT PLAN

The Brazos Valley Regional ITS Deployment Plan is a living document. The recommended projects and their timeframes for implementation reflect the needs of the Region at the time the plan was developed. It is expected that the needs of the Region will change as ITS deployments are put into place, population and travel patterns change, and as new technology is developed. In order for the ITS Deployment Plan to remain a useful document for Regional stakeholders, the plan must be updated over time.

TxDOT will serve as the lead agency for maintaining both the Brazos Valley Regional ITS Architecture and the ITS Deployment Plan, however, these plans will continue to be driven by stakeholder consensus rather than a single stakeholder.

At the ITS Deployment Plan Meeting in October 2003, stakeholders recommended that a meeting be held every two years to review the existing Regional ITS Architecture and ITS Deployment Plan. Any new market packages that have been added to the National Architecture should be reviewed to see if they are applicable to the Brazos Valley Region. Data flows in existing market packages should also be reviewed to determine if any planned/future flows have been implemented. The Deployment Plan will be updated to reflect projects that have been deployed, new projects that are necessary, and to reprioritize projects currently shown in the plan. Projects that are added to the ITS Deployment Plan should also be reviewed closely to determine if they fit into the ITS Architecture for the Brazos Valley Region. If a new project does not fit into the ITS Architecture, then the ITS Architecture will need to be revised to include the necessary links and data flows for the project. Any changes to the geographic scope of the Region should be agreed upon by the stakeholders.

Both the Brazos Valley Regional ITS Architecture and the ITS Deployment Plan were developed with a consensus approach from the stakeholders. In order for these documents to continue to reflect the needs of the Region, changes in the documents will need to be driven by consensus of all of the stakeholders.





MEMORANDUM OF UNDERSTANDING

As a final step in the development of the Brazos Valley Regional ITS Architecture and Deployment Plan, a Memorandum of Understanding (MOU) was prepared for the participating stakeholder agencies. The MOU was developed for stakeholders to acknowledge their participation and approval of the plan, and pledge their support in the implementation and operation of intelligent transportation systems in the Brazos Valley Region. Also included in the MOU was a pledge to provide TxDOT with the information necessary to maintain the Regional ITS Architecture and ITS Deployment Plan.

Those stakeholders that were asked to sign the MOU represented agencies that will have the greatest impact in the Region in terms of ITS deployments and system operations. Stakeholder agencies that were asked to sign the MOU for the Brazos Valley Regional ITS Architecture and Deployment Plan included the following:

- Blinn College;
- Brazos County;
- Brazos Transit;
- Brazos Valley Council of Governments;
- Bryan/College Station MPO;
- City of Bryan;
- City of College Station;
- College Station ISD;
- Easterwood Airport;
- Sam Houston State University;
- St. Joseph Regional Health Center;
- Texas A&M University;
- Texas Department of Transportation; and
- Texas Transportation Institute.